#### **Bhagwat Swaroop Sharma**

From: Sent: To: Cc: Subject:	Bhagwat Swaroop Sharma Tuesday, May 30, 2023 7:51 PM eccompliance-guj@gov.in; iro.gandhingr-mefcc@gov.in ec-rdw.cpcb@gov.in; ro-gpcb-kute@gujarat.gov.in; ms-gpcb@gujarat.gov.in; mefcc.ia3@gmail.com; monitoring-ec@nic.in; direnv@gujarat.gov.in; Snehal Jariwala Half Yearly EC Compliance Report Submission - APSEZ, Mundra - MPT- T2 2007
Attachments:	(Oct.'22 to March.'23) EC Compliance Report_2007-T2_Oct'22 to Mar'23.pdf



#### Ports and Logistics

#### APSEZL/EnvCell/2023-24/008

То

The Inspector General of Forest / Scientist C, Integrated Regional Office (IRO), Ministry of Environment, Forest and Climate Change, Aranya Bhawan, A Wing, Room No. 409, Near CH 3 Circle, Sector – 10A, Gandhinagar – 382007. E-mail: eccompliance-gui@gov.in, iro.gandhingr-mefcc@gov.in

#### Sub : Half yearly Compliance report of Environment Clearance for the pr Multipurpose berth (Terminal- 2) at Mundra Port, Dist. Kutch"

Ref : Environment clearance under CRZ notification granted to M/s Adani I dated 5<sup>th</sup> February, 2007 bearing no. 11-84/2006- IA.III

#### Dear Sir,

Please refer to the above cited reference for the said subject matter. In connection copy of the compliance report for the Environmental and CRZ Clearance for the pe 2023 is being submitted through soft copy (e-mail communication).

Kindly consider above submission and acknowledge.

Thank you, Yours Faithfully, For, M/s Adani Ports and Special Economic Zone Limited

Bhaowat Swaroop Sharma

Thanks & Regards,

Bhagwat Swaroop Sharma Sr. Manager - Environment Mundra & Tuna port

Adani Ports & Special Economic Zone Ltd.

Environment Cell | 1<sup>st</sup> floor | Adani House | Mundra Kutch | 370421 | Gujarat | India Mob +91 6357231713 | Ext. 52474 | <u>www.adani.com</u>



Our Values: Courage | Trust | Commitment



Date: 25.05.2023

To

The Inspector General of Forest / Scientist C, Integrated Regional Office (IRO), Ministry of Environment, Forest and Climate Change, Aranya Bhawan, A Wing, Room No. 409, Near CH 3 Circle, Sector – 10A, Gandhinagar – 382007. E-mail: <u>eccompliance-gui@gov.in</u>, <u>iro.gandhingr-mefcc@gov.in</u>

- Sub : Half yearly Compliance report of Environment Clearance for the project namely "Development of Multipurpose berth (Terminal- 2) at Mundra Port, Dist. Kutch"
- Ref : Environment clearance under CRZ notification granted to M/s Adani Ports & SEZ Limited vide letter dated 5<sup>th</sup> February, 2007 bearing no. 11-84/2006- IA.III

#### Dear Sir,

Please refer to the above cited reference for the said subject matter. In connection to the same, it is to state that copy of the compliance report for the Environmental and CRZ Clearance for the period of October 2022 to March 2023 is being submitted through soft copy (e-mail communication).

Kindly consider above submission and acknowledge.

Thank you, Yours Faithfully, For, **M/s Adani Portsand Special Economic Zone Limited** 

Bhagwat Swaroop Sharma Head - Environment Mundra & Tuna Port

#### Encl: As above

#### Copy to:

- The Director (IA Division), Ministry of Environment, Forests & Climate Change, Indira Paryavaran Bhawan, Jor Bagh Road, New Delhi-110003.
- The Zonal Officer, Regional Office, CPCB Western Region, Parivesh Bhawan, Opp. VMC Ward Office No. 10, Subhanpura, Vadodara – 390023.
- 3) The Member Secretary, GPCB Head Office, Paryavaran Bhavan, Sector 10 A, Gandhi Nagar 382010.
- 4) The Director, Forests & Environment Department, Block 14, 8th floor, Sachivalaya, Gandhi Nagar 382010.
- 5) The Regional Officer, Regional Office GPCB (Kutch-East), Gandhidham 370201.

Adani Ports and Special Economic Zone Ltd Adani House, PO PO Box No. 1 I Mundra, Kutch 370 421 V Gujarat, India CIN: L63090GJ1998PLC034182

Tel +91 2838 25 5000 Fax +91 2838 25 51110 Info@adani.com www.adani.com

Registered Office: Adani Corporate House, Shantigram, Nr. Vaishno Devi Circle, S.G. Highway, Khodiyar, Ahmedabad – 382421, Gujarat, India



## Environmental Clearance Compliance Report of



## Multipurpose Berth (Terminal -2) at Mundra Port, Dist. Kutch, Gujarat

## of

## Adani Ports and SEZ Limited

Period: October – 2022 to March – 2023



Status of the conditions stipulated in Environment Clearance

### <u>Index</u>

Sr. No.				
1	EC & CRZ Cleara	nce Compliance Report	1-28	
2	Annexures			
	Annexure – A	Compliance Report of CRZ Recommendation	29-40	
	Annexure – 1	Green Belt Development and Mangroves	41-42	
		Afforestation Details		
	Annexure – 2	Adani Foundation – CSR Report for the FY 2022-23	43-129	
	Annexure – 3	Algal & Prosopis Removal Report 1		
	Annexure – 4 Half Yearly Environment Monitoring Summary			
		Report		
	Annexure – 5 Environmental Protection Expenditures			
	Annexure – 6	Compliance Report of CIA EMP	209-288	
	Annexure – 7	Shoreline Change Assessment Study Report 28		
	Annexure – 8	Fisherfolk Livelihood Expenditure	323	

# EC&CRZ Clearance Compliance Report



Status of the conditions stipulated in Environment Clearance

• Chronology of company name change from **M/s. Gujarat Adani Port Limited** to **M/s. Adani Ports and Special Economic Zone Ltd.** was submitted along with half yearly EC Compliance report for the period Apr'21 to Sep'21.



#### Status of the conditions stipulated in Environment Clearance

Half yearly Compliance report of Environment and CRZ Clearance for the project namely "Development of Multipurpose berth (Terminal – 2) at Mundra Port, Dist. Kutch" issued vide MoEF letter no. 11-84/2006-IA.III dated 5<sup>th</sup> February 2007.

Sr. No.	Conditions as per clearance letter	C	Compliance St 31-03-2		
A. Sp	ecific Condition				
(i)	All the conditions stipulated by Forests Environment Department, Government of Gujarat vide their letter no. ENV-10- 2005-222-P dated 12/10/2006 should be strictly implemented.	Complied. Point wise comp issued vide le 12/10/2006 is enc	tter No. E	ENV-10-2005-22	
(ii)	No Objection Certificate from Gujarat State Pollution Control Board should be obtained before initiating the project.	Complied. APSEZL had obtai letter No. GPCB/U Consent to operat vide consent no. A The copy of rene submitted along w period Oct'21 to M Consent to Establi obtained from GP time as per the pro in-force CtE / CtO	nit-1/FT-139/1 te (CC&A) has WH-117045 va ewed Consen vith previous E lar'22. sh (CtE) and C CB and rene ogress of the	1944 dated 27 <sup>th</sup> s been renewed alid till 20 <sup>th</sup> Nove t to operate ( C Compliance r Consent to Opera wed/amended f project activity.	April 2005. I from GPCB ember 2026. CC&A) were eport for the ate (CtO) are from time to
		Sr. Permission	Project	Ref. No. / Order No.	Valid till
		1 CtO – Renewal	Mundra Port Terminal	AWH-117045	20.11.2026
		2 CtE – Amendment	WFDP	17739 / 15618	18.05.2027
		The CtE – Amendr earlier compliance Consent to operat with previous EC C Mar'22.	e report subm e (CC&A) (Sr.	ission. The copy No. 1) were sub	of renewed mitted along
(iii)	The proposed project should not handle any	Complied.			



Sr.	Conditions as per	Compliance Status as on
No.	clearance letter	31-03-2023
	hazardous goods and cargo.	Only containers and dry cargo is being handled on Multi- Purpose Berth (Terminal – 2).
		During the compliance period, no hazardous cargo / goods are handled at the Multi-Purpose Berth (Terminal – 2).
(iv)	Quarantine condition should be provided for	Complied.
	keeping the hazardous containers if they are accidentally received.	Only containers and dry cargo is being handled on Multi- Purpose Berth (Terminal – 2).
		During the compliance period, no hazardous cargo / goods are handled at the Multi-Purpose Berth (Terminal – 2).
(v)	Green belt area should be developed along the	Complied.
	project and budget earmarked.	Green belt was developed 72.67 ha. Total 149959 trees were planted with the density of 2060 trees per hectare within the port area. So, far APSEZ has developed 457.99 ha. ha. area as greenbelt with plantation of more than 9.06 Lacs Lacs saplings within the APSEZ area.
		To enhance the marine biodiversity, till date APSEZ has carried out mangrove afforestation in 3890 ha. area across the coast of Gujarat. Total expenditure for the same till date is INR 1070.8 lakh.
		Details on Mangroves afforestation & Green belt development carried out by APSEZ till date is annexed as <b>Annexure – 1</b> .
		Other than this Adani Foundation – CSR Arm of Adani Group at Mundra-Kutch has initiated multi-species plantation of mangroves in Luni village in association with GUIDE, Gujarat. During 2018-2019 (Phase-I) multi-species mangrove plantation was carried out in 10 ha, during Phase- II (2019-2020) it was 02 ha and during Phase III (2020-2021) it is 01 ha. During FY 2021-22, 03 ha area coastal stretches have been planted with species. During current FY 2022-23, 04 Hector plantation has been planted with various species. Total 20 Ha. Multi-species mangrove plantation has been carried out till March-23 association with M/s. GUIDE, Gujarat.



Logistics

Adani Ports and Special Economic Zone Limited, Mundra.

From : Oct'22 To : Mar'23

Sr. No.	Conditions as per clearance letter	Compliance Status as on 31-03-2023
		Please refer attached <b>Annexure – 2</b> for CSR activity report carried out by Adani Foundation.
(vi)	A disaster management plan covering emergency evacuation mechanism etc. to deal with natural disaster event should be prepared and furnished to the ministry.	Complied. Disaster Management plan is in place and implemented to deal with natural disasters such as cyclone, earthquake, flood/heavy rain and tsunami. Updated DMP was submitted to the MoEF & CC along with half yearly compliance report for the period from Apr – 2016 to Sep – 2016 and there is no further change in that. On Site Emergency Response Plan and Crisis Management
		Plan is in place and implemented. The updated Onsite emergency plan was submitted along with previous EC compliance report submission for the period of Oct'21 to Mar'22.
(vii)	The company must take up and earmark adequate funds for the socio- economic development and for welfare measures in the area including drinking water supply, vocational training, fishery related development programmes (like cold storages)	Complied. RO Plants are provided at Samaghogha, Siracha village & Vallabh Vidyalaya at Mundra village. To reduce water born disease and women drudgery to get water, Potable water is provided to the fishermen communities at different vasahat through water tanker since 10 years. APSEZ is actively working with local community around the project area and provides required support for their livelihood and other concerns through the CSR arm – Adani Foundation. Adani Foundation is working in main four persuasions as below.
		<ul> <li>Education</li> <li>Community Health</li> <li>Rural Infrastructure</li> <li>Sustainability Livelihood</li> <li>Brief information about activities in the main four persuasions is mentioned below. Activities carried out for the same are summarized as below.</li> </ul>
		Community•Mobile Heath Care Units and Rural ClinicsHealth•09 Rural Clinics



From : Oct'22 To : Mar'23

Sr.	Conditions as per	Compliance Status as on
No.	clearance letter	
Sr. No.	Conditions as per clearance letter	<ul> <li>31-03-2023</li> <li>O6 villages of Mundra, 02 villages of Anjar &amp; 01 village Mandvi block has benefited by rural clinic service.</li> <li>Total Patients Benefitted FY 22-23:- 25088 (direct &amp; indirect).</li> <li>5 financially challenged patients has been supported with Dialysis treatment at 97 Times which added day in their Life.</li> <li>Health camp: <ul> <li>Specialty camps, Eye checkup camps, Blood donation camp, Anti-tobacco awareness camp, TB screening, and other are conducted in core villages as well as in labour colonies.</li> <li>Specialty health (Gynec Pediatric eye specialty health camp) :- 1527 Patients Benefited</li> <li>Women's Health: Provided health services to over 1150 women through 102 + Menstrual Hygiene workshops.</li> <li>Dialysis Support: During this year, 4 patients were supported for regular dialysis (twice a week) with partial support</li> <li>Total 590800 CC quantity of Blood had been donated by 1710 Employees.</li> <li>Medical Supports: 2460 beneficiary in 63 village.</li> <li>TB screening &amp; Awareness session: benefited 1795.</li> <li>25 villages and 07 fishermen settlements covered,</li> </ul> </li> </ul>
		<ul> <li>partial support</li> <li>Total 590800 CC quantity of Blood had been donated by 1710 Employees.</li> <li>Medical Supports: 2460 beneficiary in 63 village.</li> <li>TB screening &amp; Awareness session: benefited 1795.</li> </ul>
		Agriculture Women&To seven Fishermen. The coordination was made by Adani Foundation to process application.To promote Natural farming Adani Foundation has originated cow-based farming initiative with interconnected techniques which can increase farmer yield.



From : Oct'22 To : Mar'23

Sr.	Conditions as per	Compliance Status as on
No.	clearance letter	31-03-2023
		<ul> <li>Adani foundation and Agri Department jointly organized district level workshop on Natural Farming Practice with Gram Seva.</li> <li>Natural farming- 1392 farmers benefitted by 20 nos of training from which 60 farmers chemical usage is reduced to half extent in 500 Acres approximately.</li> <li>100 nos. of Facilitation of Home Biogas-under Gobardhan Yojna.</li> <li>Benefited 837 people linkages with Govt. cow based Nurturing Scheme.</li> <li>Supported 1500 farmers for barrel &amp; wormi compost.</li> <li>19 nos. of Market Linkage for supporting to green carnival at Samudra Township &amp; Shantivan colony 17 472 Kg Vegetable with Rs. 4.36 Lacs.</li> <li>257 Farmers have started to preparing Jiva Mrut &amp; Gaukrupa Amrutam Bio-fertilizer and using in agricrop. Series of Training is arranged by ATMA and Adani Foundation.</li> <li>Adani Foundation has also provided 7.31 lacs kg Dry Fodder and 23.59 lacs kg Green fodder in 29 villages of Mundra and Anjar Block to support the resource dependent villagers, to avoid their dependency on mangroves. The expenditure for fodder supporting activities was approx. 200.89 Lacs during FY 2022-23.</li> <li>Adani Foundation provides Good Quality dry and green fodder to 29 Villages. Project is covering total 14116 Cattels / 3008 farmers and hence enhancing cattle productivity. Dry Fodder 731230 Kg Green - 2359204 Kg.</li> <li>Individual Fodder Cultivation: Farmers were Aware, Convince and trained to cultivate super NapleR Grass in 190-acre area and produce 3800 Fodder Tons Yield annually, lead to save Approx Rs 52 Lacs of farmers.</li> <li>Grass Land development: AF converted 205 acres of denuded village to transform into Fodder Sustain village.</li> <li>Self Help Groups (SHGs): Established 82 self-help groups in various rural and urban areas to provide financial and social support to worme Ne provide financial and social support to worme Notes Stos worme no to become self-reliant with Savings of Rs 30 42 Lacs.</li> </ul>
		Livelihood to Fisherfolk during two months Fishing



From : Oct'22 To : Mar'23

Sr.	Conditions as per	Compliance Status as on
No.	clearance letter	31-03-2023
		<ul> <li>during Off season and developing 162 hector dense mangrove afforestation.</li> <li>5200 Men days work provide to 285 Fisherfolk of Luni, Sekhdiya and Bhadreshwar Villages in coordination with Horticulture Det.</li> <li>Formed Sagar Saheli SHG of Navinal Fisherfolk Women and Linked with DRDA after completion of Stitching Training, received first order of Rs 80 000 to prepare Cotton Bags. Total 12 Women are engaged and planning to expand with more Women and Order.</li> <li>During FY2022-23 Approx. INR 185.37 lakh were spent for Fisherfolk Amenitites work in different core areas.</li> <li>Till FY 2022-23, Adani Foundation has done total expenditure of INR 1338.19 lakh for Fisherfolk Amenities work in different core areas.</li> <li>To protect Cattles against Bovine Brucellosis zoonotic disease, Awareness and vaccination program is ongoing with Kutch fodder fruit &amp; Forest development trust (KFFT) in our 11 Villages. In end of the year 100 percentage female calves will be benefitted by this initiative.</li> <li>Current year KKPC served for Date Packaging box, Milk Supply to Colonies, NB 21 Off suits Supply, Vegetable Seed, Mineral Mixture and Cattle feed supply and plan to extend more service. The company has been set up with 237 Farmers shareholders. Current Year turnover is Rs 28 89 lacs by started Different Kind of Initiatives.</li> <li>Skill Development and Income Generation –Adani Foundation is working with 15 Self-help group and supporting to develop entrepreneur skills to become self-reliant, sourcing more than 850 women to absorb in various job.</li> </ul>
		<ul> <li>Education</li> <li>Conduct baseline assessment of 7034 Students, 3364 Students were progressive learner, 1403 Students mainstreamed.</li> <li>ISLM (International School Library Month) was celebrated by 69 Utthan schools. And school from Russia joined with us in zoom to engage under the virtual connection around the world.</li> <li>100 hours capacity building programs for Uthhan sahayak and school Teachers specially focusing on Foundational Literacy and Numeracy Utthan sahayak attend CBP (Capacity building program) once in every month.</li> <li>Utthan sahayak create 150 Worksheets on Yoga In the run up to India's 75<sup>th</sup> Independence Day celebrated across India's Azadi Ka Amrit Mahotsav The tour covers 75 heritage, tourist and archaeological sites and landmark architectural sites across Gujarat.</li> <li>Provided facility for preparing JNV, NMMS &amp; PSE examination. 898 number of students participated for JNV, NMMS &amp; PSE.</li> <li>Mental and Physical Cognitive Education with Joy full learning activities to 2.5- to 6-year-old children.</li> </ul>



From : Oct'22 To : Mar'23

Sr.	Conditions as per	Compliance Status as on
No.	clearance letter	<b>31-03-2023</b> Provide Nutritional Food Facilities. Capacity Building program for Balwadi teachers.         • Total 82 Active SHG Group – 850 women are engaged with Adani Foundation for Savings activity. Among 15 SHG groups are involved in income generation. We facilitate them capacity building training for quality, Marketing Finance and team work to made them self-
		<ul> <li>sustain.</li> <li>507 underprivileged students of Fisherman &amp; Maldhari communities underprivileged from 8 villages taking education at the Adani Vidya Mandir school.</li> <li>Celebration of various days is villages school.</li> <li>Training Skill Development: Conducted skill development programs for women in various fields such as tailoring, handicrafts, and food processing These training programs helped women develop their skills and start their own businesses We have trained over 320 women in various skills, and many of them have started their own businesses.</li> <li>motivating 150 Woman from different 82 SHG's. Current year theme was Digital ALL: Innovation &amp; texpelopment for acedea countity.</li> </ul>
		Image: Construction of the section
		<ul> <li>Kandgra village.</li> <li>Sluice gate Construction to Control Flood during Flooding at Khoydivadi Vistar Bhujpur.</li> <li>Pond Beatification and Bund Strengthening at Bhujpur village.</li> <li>Check dam gate valve construction at Bhujpur which controlled more than 350 MCFT water to go into sea and get recharged current year.</li> <li>commissioning of Community Training Centre at Shekhadiya.</li> </ul>
		<ul> <li>Two Pond Deepening at Zarpara under Amrut Sarovar Yojna.</li> <li>Ground recharge activities (pond deepening work for 61 ponds) individually and 26 ponds under Sujlam Suflam Jal Abhiyan.</li> <li>Pond Pipeline work at Prasla Vistar Zarpara which increase recharge capacity more than 25% in 100 hector area.</li> <li>JCB &amp; Hitachi Machine Support for Pre-Moonson activities. Repairing and Maintenance work of Approach at Luni, Bavdi and Navinal Fishermen</li> </ul>
		<ul> <li>Bandar.</li> <li>3 Re-strengthening of Approach Road.</li> <li>Renovate Blood storage Lab CHC Mundra Renovation Blood storage Lab CHC Mundra.</li> <li>Constructed 2 nos. of CC Road of 700 mtr.</li> </ul>



From : Oct'22 To : Mar'23

Sr.	Conditions as per	Compliance Status as on
No.	clearance letter	31-03-2023
		<ul> <li>Constructed Community Training center Shekadiya.</li> <li>Constructed 2 nos. Disable Widow Toilet Block</li> <li>Installed R.O. Plant at Mokha with capacity 1000ltr /HR.</li> <li>Constructed 4 nos. Common gathering Open Shed</li> <li>Constructed 03 nos. of Water Tank at Luni Bandar.</li> <li>Developed of Cricket Ground at Hatdi Village</li> </ul>
		ENVIRONMENT SUSTAINABILITY PROJECTS
		<ul> <li>Miyawaki Forest Development, Nana Kapaya - Plantation of 5880 saplings of different 42 species is completed which will result in dense forest within 2 years</li> <li>Smruti Van – Plantation more than 47,000 sapling with more than 115 species through Miyawaki methodology.</li> <li>Ecosystem Restoration, Guneri – Grassland ecosystem restoration and mangrove conservation in 40 Ha area over a period of 4 years. The site visit and soil samplings conducted by GES team. Regular bi monthly meeting conducted to assess the annual phase wise growth of ongoing activities.</li> <li>Multi-Species Mangrove Park - Adani Foundation at Mundra's initiated multi-species mangrove plantation was carried out in 10 ha, during Phase-II (2019-2020) it was 02 ha and during Phase III (2020- 2021) it is 01 ha. During FY 2021-22, 03 ha area coastal stretches have been planted with species. During current FY 2022-23, 04 Hector plantation has been planted with various species. Total 20 Ha. multi- species mangrove plantation has been carried out till March-23 association with M/s. GUIDE,</li> <li>Mangroves Biodiversity Park within one year</li> <li>Home biogas - Under Gram Utthan Project, Adani Foundation is supporting home biogas to farmers to Uthhan Villages phase wise. Total 325 farmers are supported with Biogas as sustainable environment protection.</li> <li>As per SORI use of biogas each farmer can save</li> </ul>
		Rs.23400/year.
		<ul> <li>Water Conservation Projects –</li> <li>Large number of water harvesting structure (18 Nos. of check dams in coordination with salinity department) and Augmentation of 3 check dams.</li> <li>Ground recharge activities (pond deepening work for 61 ponds) individually and 26 ponds under Sujlam Suflam Jal Abhiyan were built leading to a significant increase in water table and higher returns to the farmers.</li> <li>New Pond Deepening Under Ajadi ka Amrut Mahotsav done in Goyarsama village Approx Deepening Capacity is 12000 Cum.</li> </ul>



From : Oct'22 To : Mar'23

Sr.	Conditions as per clearance letter	Compliance Status as on
No.		31-03-2023         • Roof Top Rainwater Harvesting 145 Nos. (40 Nos. current FY 2022-23) which is baving 10,000 litre storage which is sufficient for one year drinking water purpose for 5 people family.         • Recharge Borewell 208 Nos (19 Nos. current FY 2022-23) which is best ever option to direct recharge the soil.         • Drip Irrigation approx. 1505 Farmers benefitted in coordination with Gujrat Green Revolution Company till date.         • Bund construction on way of Nagmati River could save more than 575 MCFT water quantity which recharged in ground due to which borewell depth decreased by 50-100 Ft in Zarpara. Bhujpur and Navinal Vadi Vistar.         • Pond Pipeline work at Prasla Vistar Zarpara which increase recharge capacity more than 25% in 100 hector area.         • Check dam gate valve construction at Bhujpur which controlled more than 350 MCFT water to go into sea and get recharged current year.         Skill       Over the previous few years, Adani Skill Development Center has assessed various aspects of the technical, leadership and soft skills gaps that organizations, in general, face and accordingly focuses on imparting required training in those areas in partnership with various colleges and institutes.         ASDC. Mundra       • Youth Employment - Adani Foundation is committed for youth employment with imparting technical and Non-Technical Training for Fisherfolk Youth and started Electrical. Welder ad Masson work training under Adari Skill Development training.         • Xouth Employment - Adani Foundation jording on Monthly Base. Average Monthly Income Rs.14500/ Individual.         • SDC and Thermax Foundation Jointity Organised , Skill Development training for Tisherfolk Youth



From : Oct'22 To : Mar'23

Sr.	Conditions as per	Compliance Status as on
Sr. No.	Conditions as per clearance letter	31-03-2023         provided 4000 candidates to us for training (Adani Skill Development Centre). Funding from Thermax, CFS and DEO made it possible         Skill Development and Income Generation - Adani Foundation is working with 82 Self-help group and supporting to develop entrepreneur skills to become self-reliant, sourcing more than 850 women to absorb in various job - this will give them identity, confidence and right to speak in any decision for home, village and working area.         Soft Launch of Data Entry Operator Batch: Soft launched Data Entry Operator Batch with 50 candidates under Thermax Foundation Tie up.         ASDC. Bhui         ✓ Mud Work Training-Outreach Batch at Samundra township Total 45 candidates are enrolled.         ✓ Soft Launch of Data Entry Operator Batch Soft launched Data Entry Operator Batch Soft launched Data Entry Operator Batch Soft launched Data Entry Operator Batch Soft Launch of Solar Panel Manufacturing Technician Training of Solar Panel Manufacturing Technician Training of Solar Panel Manufacturing Technician Training at Bhuj, ITI with 25 candidates.         ✓ Soft Launch of DL Training under DEO Project Soft Launch of DL Training at AVMB School with 61 Students         Tie Ups with (Thermax Foundation, Empazer, Navin Group and DEO Kutch @ Rs.24.25 lacs         •         •         •       MOU with Kachchh District Education Office. In this MOU we will provide training of Digital Literacy and Basic Functional English in Kachchh District Schools. As per MOU Kachchh District Education Office will provide minimum 4000 candidates to us for training (Adani Skill Development Centre).         • </th
		Please refer <b>Annexure – 2</b> for full details of CSR activities carried out by Adani Foundation in the Mundra region. Budget for CSR Activity for the FY 2022-23 is to the tune of INR 1894.42 lakh. Out of which, Approx. INR 1527.49 lakhs are spent during the FY 2022-23.



Logistics

Adani Ports and Special Economic Zone Limited, Mundra.

From : Oct'22 To : Mar'23

Sr. No.	Conditions as per clearance letter	Compliance Status as on 31-03-2023
		Till Mar'22, Adani Foundation has done total expenditure of INR 162.97 Cr. for CSR activities in Kutch region since its inception.
(viii)	The fishing activities by the fishermen living in the settlement along the creek should not be hindered and a mechanism may be evolved for the movement of fishing boats vis-a-vis shipping activities.	Complied. No commercial fisheries are prevailing in this area except Pagadia and fishermen with small boats. Unhindered access is provided to the fishing boats. During project proposal, APSEZ proposed to provide four (4) dedicated accesses at Juna Bandar, Luni, Bavdi Bandar and Zarpara for the fishermen to approach the sea for fishing activity. However, during construction as well as operation, through fishermen consultative process, APSEZ has provided seven (7) access roads. Total length of all the approach roads is approx. 23 Kms and expenditure involved is Rs. 637 Lacs. There is no hindrance to the movement of fisherman boats. Details of the same were submitted along with EC Compliance report for the period Apr'18 to Sep'18.
		Communication mechanisms have been developed for the smooth movement of fishing boats vis-à-vis shipping activities. Please refer point no. vii above for further details regarding CSR activities being carried out by Adani Foundation.
(ix)	The relocation of the fishermen and local community if any, in the area should be done strictly in accordance with the norms prescribed by the State Government. The relocated communities should be provided with all facilities including health care, education, sanitation and livelihood.	Complied. The project was conceptualized in such a way that there are no fishermen or local community settlements in the project proposal. APSEZ performs a large-scale socio-economic upliftment program in consultation with FOKIA (Federation of Kutch Industries Association) chaired by District Collector quarterly. APSEZL have provided necessary facilities including health care, education, sanitation, livelihood, drinking water & other infrastructural support to fisher folk community in the region. Please refer point no. vii above for further details regarding CSR activities being carried out by Adani Foundation.
(x)	The project proponent	Complied.



Adani Ports and Special Economic Zone Limited, Mundra.

From : Oct'22 To : Mar'23

Sr. No.	Conditions as per clearance letter	Compliance Status as on 31-03-2023
	should not undertake any destruction of mangroves during construction and operation of the project.	Construction phase is already completed and the project is in operation phase. All developments are carried out as per permissions granted.
		<ul> <li>Conservation of mangroves:</li> <li>In and around APSEZ, approx. 1800 ha. mangrove area was identified by NIO in an EIA report prepared the year 1998.</li> <li>Out of this 1800 ha area, 1254 ha area was further demarcated as potential mangrove conservation by NIO in the year 2008 (as part of the EIA report of WFDP).</li> <li>It may be noted that the entire area of 1254 ha is not covered with mangroves.</li> <li>Entire area is being conserved and there is no disturbance to the mangroves in this area. Measures such as restricted entry and regular surveillance have resulted in overall growth of mangroves within this area.</li> <li>As per MoEF&amp;CC directive, APSEZ entrusted NCSCM to demarcate mangroves in and around APSEZ area. As per their study, mangrove cover in and around APSEZ was over 2340 ha. The analysis of the comparison between 2011 and 2016-17 has shown an overall growth of 246 ha.</li> <li>NCSCM final report on comprehensive and integrated plan for preservation and conservation of mangroves and associated creeks in and around was submitted along with half yearly EC Compliance report for the period Apr'19 to Sep'19. The same was further submitted to GCZMA and MoEF&amp;CC for their examination and recommendation vide (with a copy to MoEF&amp;CC vide letter dated 04.06.2018 &amp; reminder letter vide dated 4<sup>th</sup> Jan, 2019). Presentation on the findings of the report was made to GCZMA committee on 4<sup>th</sup> October 2019 and the recommendation for the same has been received vide email dtd 22<sup>nd</sup> Sept, 2020 with conditions, which was submitted as a part half yearly EC compliance report for the period Oct'20 to Mar'21.</li> <li>As a part of GCZMA recommendations and NCSCM mangrove conservation action plan, APSEZ has undertaken following activities.</li> </ul>



From : Oct'22 To : Mar'23

Sr. No.	Conditions as per clearance letter	Compliance Status as on 31-03-2023						
		Sr.	Recommendations		mpliance			
		<b>No.</b> 1.	Mangrove mapping and monitoring in and around APSEZ	•	APSEZ entrusted NCSCM, Chennai to carry out Monitoring of mangrove distribution in creeks in and around APSEZ and shoreline changes in Bocha island. As a part of this study, overall growth of mangroves in the creeks in and			
					around APSEZ was assessed comparing Google earth images of 2017 & 2019 and it is observed that there was increase in mangrove cover between March 2017 and September 2019 to the extent of 256 Ha, which is about 10.7%.			
				•	This suggests that the mangroves and the tidal system in the creeks remain undisturbed over this period. Analysis of data between categories indicated that there was an increase in dense mangroves and also conversion of scattered to sparse which also shows that the growth of mangroves in a progressive direction.			
				•	Hence, there is an overall growth of mangroves in creeks in and around APSEZ, Mundra is 502 Ha between 2011 and 2019. The cost of the said study was INR 23.56 Lacs incurred by APSEZ.			
		2.	Tidal observation in creeks in and around APSEZ	•	APSEZ carried out the tidal observations at locations similar to 2017 in Kotdi, Baradimata, Navinal, Bocha and Khari creeks under the guidance of NCSCM. The observed tidal ranges indicate that the creeks experience normal tidal ranges, adequate for the growth of mangroves. The cost of the said activity was INR 1.0 Lacs.			
		3.	Removal of Algal and Prosopis growth from mangrove areas	•	Algal and Prosopis growth monitoring was done in and around mangrove area and algal encrustation was found in some of the mangrove areas, which has been removed manually.			



From : Oct'22 To : Mar'23

Sr.	Conditions as per	Compliance Status as on						
No.	clearance letter	31-03-2023						
				•	The cost of the said activity was INR 2.35 Lacs during the FY 2022-23. The details of Removal of Algal and Prosopis growth from mangrove areas is attached as <b>Annexure -3</b> .			
		4.	Awareness of mangroves	•	Adani Foundation – CSR Arm of Adani group has done awareness			
			importance in surrounding communities		camps/activities created in the community regarding importance of mangroves.			
				•	Adani Foundation provides good Quality dry and green fodder to 24 Villages. Project is covering total 14116 Cattels / 3008 farmers and hence enhancing cattle productivity during FY 2022-23.			
				•	Awareness of mangroves importance in surrounding communities & Fodder support - The expenditure for fodder supporting activities was approx. 200.89 Lacs during FY 2022-23, which was incurred by APSEZ.			
				•	Individual Fodder Cultivation: Farmers were Aware, Convince and trained to cultivate super Napier Grass as on farm projects to reduce their Fodder Dependency and expense. With that effort 192 farmers have Adopted and Cultivated Super NAPIER Grass in 190- acre area and produce 3800 Fodder Tons Yield annually, lead to save Approx Rs 52 Lacs of farmers.			
				•	Grass Land development: AF converted 205 acres of denuded village common pastureland gauchar into fertile and productive grassland in Zarpara and siracha village to transform into Fodder Sustain village with Community participation and responsibility for maintain and Monitoring.			
				•	Among that 18 Acre of Guchar land is fenced and sowed with Multispecies Green Fodder with Having Good nutritive value More than 2250 Cattle will sustain with Improving quality and Quantity of Milk.			
				•	Other than this dedicated security guard with gate system deployed by APSEZ across the coastal area and no unauthorized persons allowed within coastal as well as mangrove areas.			



Sr.	Conditions as per	Compliance Status as on						
No.	clearance letter	<ul> <li>31-03-2023</li> <li>APSEZ has celebrated the International Day for the Conservation of the Mangrove Ecosystem on July 26<sup>th</sup> to raise awareness of the importance of mangrove ecosystems as "a unique, special and vulnerable ecosystem". The photographs of celebration were submitted in last compliance period Apr'22 to Sep'22.</li> <li>Refer CSR report attached as Annexure – 1.</li> </ul>						
		Details of activities done as a part of GCZMA recommendations and NCSCM mangrove conservation action plan were submitted as a part of half yearly EC compliance report for the period Oct'20 to Mar'21.						
		To comply with the GCZMA recommendations regarding mangrove monitoring at every 2 years, APSEZ earlier awarded work order to NCSCM, Chennai vide order no. 4802018994, dated 29/07/2022 with cost 23.77 Lacs for mangrove mapping in and around APSEZ, but due to some financial disputes and no proper response from NCSCM side regarding resolution, the work order has been revoked.						
		After that as suggested by Joint Review Committee in its report that mangrove related studies may be undertaken by different agencies on a rotation basis for a better review of the mangroves, APSEZ issued work order to the Gujarat Institute of Desert Ecology (GUIDE), Bhuj vide order no. 4802027981, dated 10/04/2023 for mangrove mapping in and around APSEZ, Mundra. The cost of said work is 23.60 Lacs (Including Taxes), which will be paid by APSEZ.						
(xi)	Sewage arising in the port area should be disposed off through septic tank – soak pit system or should be treated along with the	Complied. Sewage generated from port is being treated in designated ETP and treated sewage is used for horticulture purposes.						
	industrial effluent to conform to the standards stipulated by Gujarat Pollution Control Board and should be utilized /	Location Capacity Quantity of Treated Water Type of ETP / (Avg. from Oct'22 to Mar'23)						



Sr.	Conditions as per	Compliance Status as on						
No.	clearance letter	31-03-2023						
	recycled for gardening,	LT	265	5 KLD	107	' KLD		ivated
	plantation and irrigation.				101	N20	Sli	udge
		Summary of ETP treated water analysis results d compliance period as mentioned below. Frequency of Analysis: Once in a month					ts during	
		Paramet		Unit	Min	Max	Average	Perm. Limit <sup>s</sup>
		ρH			6.94	7.48	7.19	6.5 – 8.5
		SS		mg/L	26	42	33	100
		TDS		mg/L	904	1480	1226	2100
		COD		mg/L	79	86	82	100
		BOD		mg/L	21	23	22	30
		Ammonio Nitrogen NH3-N	as	mg/L	18.60	29.80	24.72	50
		The qualitiand noise accredited Please reference Approx. If monitoring APSEZ. It is also raise along with sample an report sub shows all limit.	e leve l and fer <b>A</b> NR 1 g act noted wasi alysis missi	els are MoEF8 <b>nnexur</b> 5.32 L civities I that ( tewate s report ion for	being r PCC appr re – 4 fo akh is s during t PCB is o r samplin twas sub the durat	eated effli egularly oved agen or detaile pent for the FY 2 doing reg g and ana mitted as ion of Ap	uents, air analyzed ncy. d analysi all envir 022-23 f ular site i lysis. The part of co	by NABL s reports. ronmental or overall nspection last GPCB ompliance o'21 which
(xii)	Project proponent should prepare and regularly update the disaster management plan from time to time.	Complied. Disaster A such as cy is in plac submitted report for	clon ce ar to N	e, earth nd imp \oEF &	nquake, f plemented CC along	lood/heav d. Copy with hal	y rain and of the s f yearly co	d tsunami ame was ompliance
(xiii)	There should be no withdrawal of ground	Complied.	·		•			



Adani Ports and Special Economic Zone Limited, Mundra.

From : Oct'22 To : Mar'23

Sr. No.	Conditions as per clearance letter	Compliance Status as on 31-03-2023				
	•	There is no withdra as Non-CRZ area for is sourced from G Average water con MLD during compli To monitor the grou at various location analysis of the grou year by NABL and M Unistar Environme Summary of the sa mentioned below.	3' awal of or this SWIL a issumpt ance p und wa in the bund w AoEF& ent and me for	<b>I-03-2023</b> ground w project. E nd desalin ion for en eriod i.e. ( ter quality e port and ater is be CC accred d Researc duration f	ater in CRZ ntire water nation plan tire APSEZ Oct'22 to M , bore wells SEZ areas ing carried ited agency h Labs Pvi from Oct'22	requirement at of APSEZ. area is 4.52 ar'23. are provided . Third party out twice a r namely M/s. t. Ltd., Vapi. 2 to Mar'23 is
		Annexure – 4 for the Number of Samplin	ne sam	e.	ports are	
		Parameter	Unit	Minimum	Maximum	Average
		рН @ 25 ° С		7.98	8.01	8.00
		Salinity	ppt	1.02	7.17	4.10
		Oil & Grease	mg/L	*BDL	*BDL	*BDL
		Hydrocarbon	mg/L	ND*	ND*	ND*
		Lead as Pb	mg/L	*BDL	*BDL	*BDL
		Arsenic as As	mg/L	*BDL	*BDL	*BDL
		Nickel as Ni	mg/L	0.02	0.13	0.07
		Total Chromium as Cr	mg/L	*BDL	*BDL	*BDL
		Cadmium as Cd	mg/L	0.09	0.09	0.09
		Mercury as Hg Zinc as Zn	mg/L mg/L	*BDL	*BDL	*BDL
		Copper as Cu	mg/L	0.05 *BDL	0.05 *BDL	0.05 *BDL
		Iron as Fe	mg/L	0.34	0.34	0.34
		Insecticides/Pesticides	µg/L	ND*	0.94 ND*	ND*
		Depth of Water Level from Ground Level	meter	2.00	2.15	2.08
		Please refer <b>Anne</b> Approx. INR 15.32 monitoring activit overall APSEZ, Mur	2 Lakh ies dui	is spent	*BDL - Belo etailed ana for all e	nvironmental
(xiv)	The project should not be commissioned till the	Complied.	iuid.			
	requisite water supply and electricity to the project	Construction activ is in operation pha	•	•	•	



Logistics

Adani Ports and Special Economic Zone Limited, Mundra.

From : Oct'22 To : Mar'23

Sr. No.	Conditions as per clearance letter	Compliance Status as on 31-03-2023
	are provided by PWD/ Electricity Department.	electricity is done through MPSEZ Utilities Ltd. (MUL). Copies of agreements were submitted to MoEF&CC along with half yearly compliance report for the period from Apr – 2016 to Sep – 2016.
(xv)	Specific arrangements for rainwater harvesting should be made in the project design and the rain water so harvested should be optimally utilized. Details in this regard	Complied. Groundwater recharge cannot be done at the project site since the entire project is in the intertidal / sub tidal areas. Rainwater within project area is managed through storm water drainage.
	should be furnished to this Ministry's Regional Office at Bhopal within 3 months.	We have installed Rainwater recharge bore well (4 Nos.) within our township to recharge ground water. Details of the same were submitted along with half yearly EC compliance report for the period Apr'19 to Sep'19. During FY 2022-23 Approx. 5.56 ML of rainwater has been recharged to increase the ground water table.
		We have also connected roof top rainwater duct of operational building (Tug berth building within MPT) with u/g water tank for utilization of collected rain water for gardening / horticulture purpose. Details of the same were submitted along with EC Compliance report for the period Oct'18 to Mar'19.
		However, Adani Foundation – CSR arm of Adani Group has carried out rainwater harvesting activities in the nearby villages for benefit of the locals.
		Water conservation Projects i.e. Roof Top Rain Water Harvesting, Desilting of Check dams, Bore Well Recharge and Pond deepening were taken up in past years, review and monitoring of all water harvesting structures had been taken up.
		To make connections between human actions and the level of biological diversity found within a habitat and/or ecosystem, this year Adani Foundation launch project "Sanrakshan" in coordination with GUIDE and Sahjeevan.
		Since 10 years considerable Water Conservation Work carried out in Mundra Taluka. Due to satisfactory rain in current year 1.11 mtr ground water table increased as per



Adani Ports and Special Economic Zone Limited, Mundra.

From : Oct'22 To : Mar'23

Sr.	Conditions as per	Compliance Status as on
No.	clearance letter	31-03-2023
		increased in coastal belt of Mundra as per Government Figures.
		<ul> <li>Our water conservation work is as below.</li> <li>Large number of water harvesting structure (18 Nos. of check dams in coordination with salinity department) and Augmentation of 3 check dams.</li> <li>Ground recharge activities (pond deepening work for 61 ponds) individually and 26 ponds under Sujlam Suflam Jal Abhiyan were built leading to a significant increase in water table and higher returns to the farmers.</li> <li>New Pond Deepening Under Ajadi ka Amrut Mahotsav done in Goyarsama village Approx Deepening Capacity is 12000 Cum.</li> <li>Roof Top Rainwater Harvesting 145 Nos. (40 Nos. current FY 2022-23) which is having 10,000 litre storage which is sufficient for one year drinking water purpose for 5 people family.</li> <li>Recharge Borewell 208 Nos (19 Nos. current FY 2022-23) which is best ever option to direct recharge the soil.</li> <li>Drip Irrigation approx. 1505 Farmers benefitted in coordination with Gujrat Green Revolution Company till date.</li> <li>Bund construction on way of Nagmati River could save more than 575 MCFT water quantity which recharge din ground due to which borewell depth decreased by 50-100 Ft in Zarpara, Bhujpur and Navinal Vadi Vistar.</li> <li>Pond Pipeline work at Prasla Vistar Zarpara which increase recharge capacity more than 25% in 100 hector area.</li> <li>Check dam gate valve construction at Bhujpur which controlled more than 350 MCFT water to go into sea and get recharged current year.</li> <li>With the objective of to preserve the rainwater to reduce the impact of salinity and recharge the ground water (the main source of water) to facilitate the Agricultural activities as well as for drinking water.</li> </ul>
		spent in FY 2022-23.
(xvi)	The facilities to be constructed in the CRZ area as part of this project should be strictly in	Complied. Construction activities are completed in accordance with the prevailing laws.



## Adani Ports and Special Economic Zone Limited, Mundra.

From : Oct'22 To : Mar'23

Sr. No.	Conditions as per clearance letter	Compliance Status as on 31-03-2023
	conformity with the	
	provisions of the CRZ Notification, 1991 as	
	amended subsequently.	
(xvii)	No product other than	Complied.
	those permissible in the	APSEZ store only those product / cargo within CRZ area,
	coastal Regulation Zone	which are permissible as per Coastal Regulation Zone
	Notification, 1991 should	Notification, 1991 & its amendments.
	be stored in the Coastal	
P Co	Regulation Zone area.	
<b>B.</b> Ge	eneral Condition Construction of the	Complied.
	proposed structures	Complied.
	should be undertaken	All construction activities are carried out confirming to the
	meticulously confirming to	existing rules and regulation and as per the CRZ
	the existing Central / local	notification.
	rules and regulations	
	including Coastal	Required details on No Objection Certificate from Gujarat
	Regulation Zone	State Pollution Control Board and applicable consent are as
	Notification 1991 and its	provided in Specific Condition No. 2 above.
	amendments. All the construction designs /	
	drawings relating to the	
	proposed construction	
	activities must have	
	approvals of the concerned	
	State Government	
	Department / Agencies.	
(ii)	Adequate provisions for	Complied.
	infrastructure facilities	Construction activity is completed and the exciset is in
	such as water supply, fuel, sanitation, etc. should be	
	ensured for construction	operation phase.
	workers during the	No construction camps were located in CRZ area. Most
	construction phase of the	workers came from nearby villages however, for others;
	project so as to avoid	construction camps were located outside CRZ area.
	felling of trees / mangroves	All necessary infrastructure and facilities like mobile toilets,
	and pollution of water and	safe drinking water, medical health care etc. were provided.
	the surroundings.	



Logistics

Adani Ports and Special Economic Zone Limited, Mundra.

From : Oct'22 To : Mar'23

Sr. No.	Conditions as per clearance letter	Compliance Status as on 31-03-2023
(iii)	The project authorities must make necessary	Complied.
	arrangements for disposal of solid wastes and for the treatment of effluents by providing a proper waste water treatment plant outside the CRZ area. The quality of treated effluents, solid wastes and noise levels etc. must conform to the standards laid down by the competent authorities	Liquid Effluent & Sewage - It is being treated at ETP/STP plants outside the CRZ area, treated water from ETP/STP is being used for horticultural purposes. Please refer point no xi of the specific conditions above for further details. All attributes of environment viz. air; water; soil and noise are being regularly analyzed by NABL and MoEF&CC accredited agency M/s. Unistar Environment and Research Labs Pvt. Ltd., Vapi. Please refer Annexure – 4 for detailed analysis report.
	including the Central / State Pollution Control Board and the Union Ministry of Environment and Forest under The	Waste Management – APSEZ has adopted 5R concept for environmentally sound management of different types of solid & liquid wastes. Please refer below details about management of each type of waste.
	Environment Protection Act, 1986, whichever are more stringent.	Non-Hazardous Solid Waste: A well-established system for segregation of dry & wet waste is in place. All wet waste (Organic waste) is being segregated & utilized for compost manufacturing and/or biogas generation for cooking purpose. The compost is further used by in house horticulture team for greenbelt development. Whereas dry recyclable waste is being sorted in various categories. Presently manual sorting is being done for sorting of different types of solid waste. Segregated recyclable
(iv)	The proponents should provide for a regular monitoring mechanism so as to ensure that the treated effluents conform to the prescribed	materials such as Paper, Plastic, Cardboard, PET Bottles, and Glasses, etc. are then sent to respective recycling units, whereas remaining non-recyclable waste is bailed and sent to cement plant (M/s. Ambuja Cement Ltd., Kodinar) for Co- processing as RDF (Refused Derived Fuel).
	standards. The records of analysis reports must be properly maintained and made available for inspection to the concerned state /central	APSEZ, Mundra is certified for Zero Waste to Landfill management system (ZWTL MS 2020) by TUVRheinland India Pvt. Ltd. (valid up to 31.05.2024). Details of the same were submitted during the last half yearly EC compliance report during period Apr'21 to Sept'21.
	officials during their visits.	<ul> <li>Hazardous &amp; Other Waste:</li> <li>Bio medical waste generated from OHCs and Adani Hospital is being disposed at Common Bio Medical Waste</li> </ul>



Adani Ports and Special Economic Zone Limited, Mundra.

From : Oct'22 To : Mar'23

Sr.	Conditions as per	Compliance Status as on
No.	clearance letter	31-03-2023
Sr. No.	Conditions as per clearance letter	<ul> <li>Treatment Facility namely M/s. Distromed Kutch Services Pvt. Ltd., Bhuj.</li> <li>E - Waste &amp; Used Batteries are being sold to GPCB registered recyclers namely M/s. Galaxy Recycling, Rajkot and Sabnam Enterprise, Kutch respectively.</li> <li>Solid Hazardous Waste is being disposed through co- processing / incineration through common facility i.e. M/s. Saurashtra Enviro Projects Pvt. Ltd., Bhachau, Safe Enviro Private Limited, Bharuch and/or cement industries of Ambuja Cement Ltd., Kodinar. The Used/Waste Oil is being sold to GPCB authorized recyclers / re-processors namely M/s. Western India Petro Chem Ind - Bhavnagar, Aviation Corporation - Kutch &amp; Aroma Petrochem - Bhavnagar. It is also being reused within organization for lubrication purpose.</li> <li>Discarded drums / barrels are being sold to authorized decontamination facility i.e. M/s. Jawrawala Petroleum, Ahmedabad. It is also being reused within organization for filling hazardous waste.</li> <li>Solid hazardous waste i.e. Tank bottom sludge is being sold to authorized recycler namely M/s. Mundra Oil Pvt. Ltd., Mundra for recycling.</li> <li>Expired paint materials is being disposed by incineration through common facility i.e. M/s. Saurashtra Enviro Projects Pvt. Ltd., Bhachau.</li> <li>Downgrade chemicals generated from cleaning of storage tanks / pipelines are being sold to authorized solvent recovery facilities namely M/s. Acquire Chemicals, Ankleshwar however during the compliance</li> </ul>
		<ul> <li>Expired paint materials is being disposed by incineration through common facility i.e. M/s. Saurashtra Enviro Projects Pvt. Ltd., Bhachau.</li> <li>Downgrade chemicals generated from cleaning of storage tanks / pipelines are being sold to authorized</li> </ul>



Adani Ports and Special Economic Zone Limited, Mundra.

From : Oct'22 To : Mar'23

Sr. No.	Conditions as per clearance letter	Compliance Status as on 31-03-2023			
		premises.			
		P			
		Details of permissi	ions / agreeme	nts of hazardous waste	
		authorized vendors	s were submit	ed along with pervious	
			pliance Reports	. And there is no further	
		change.			
		The following table summarizes the waste machannel			
		The following table summarizes the waste management practice (from Oct'22 to Mar'23) for different types of			
		wastes at APSEZ:		, for afference types of	
		Type of Waste	Quantity in	Disposal method	
			MT		
		Hazardous Waste Pig Waste	7.12	Co-processing at cement	
		Oily Cotton waste	64.56	industries	
		Used / Spent Oil	57.09	Sell to registered recycler	
		Other Waste	1		
		E-Waste	31.37	Sell to registered recycler	
		Battery Waste	17.83	Sell to registered recycler	
		Bio Medical Waste Non-Hazardous Waste	3.38	To approved CBWTF Site	
				After recovery sent for	
		Recyclables Dry Waste / Scrap	1413.91	recycling / Reuse within premises	
		Non-Recyclable Dry Waste (RDF)	230.01	Co-processing at Cement Industries	
		Wet Waste (Food	Converted to Manure for		
		waste + Organic waste)	Horticulture use / Biogas for cooking purpose		
		waste)		Used for making of manure	
		Horticulture Waste	385.7	and utilize for horticulture	
				purpose	
(v)	In order to carry out the	Complied.			
	environmental monitoring				
	during the operational	Ambient Air Quality	′ (twice in a we	ek) and Noise (once in a	
	phase of the project, the	month) monitoring	are being ca	rried out by NABL and	
	project authorities should	MoEF&CC accred	ited agency	namely M/s. Unistar	
	provide an environmental	Environment and Re	esearch Labs P\	t. Ltd., Vapi. Summary of	
	laboratory well equipped	the same for durati	ion from Oct'22	to Mar'23 is mentioned	
	with standard equipment	below.			
	and facilities and qualified				
	manpower to carry out the	Total Ambient Air 8	Noise Samplin	g Locations: 4 Nos.	
	testing of various	Parameter Unit	Min Max	Average Perm. Limit <sup>\$</sup>	
	environmental parameters.	AAQM			
		PM <sub>10</sub> µg/m <sup>3</sup>	62.18 89.79	80.06 100	



From : Oct'22 To : Mar'23

Sr. No.	Conditions as per clearance letter	Compliance Status as on 31-03-2023					
		PM <sub>2,5</sub>	µg/m³	21.25	49.12	35.29	60
		SO <sub>2</sub>	µg/m <sup>3</sup>	11.24	36.28	25.71	80
		NO <sub>2</sub>	µg/m <sup>3</sup>	16.78	43.65	33.20	80
		Noise	Unit	Leq Min	Leq Max	Leq Avg.	Leq Perm. Limit*
		Day Time	dB(A)	58.20	69.80	64.75	75
		Night Time	dB(A)	54.20	64.50	59.93	70
(vi)	The sand dunes and	Unistar En an enviror equipment out the tes Approx. IN	vironm imenta : and f sting of NR 15.3	e <b>xure – 4</b> f ent and R I laborato acilities au Various e 32 Lakh	* or detailed esearch La ry well eq nd qualifie nvironmen is spent f	as per CC8A g ns to the stipu d analysis r abs Pvt. Lt uipped wi ed manpov tal paramo	standards, 2009 granted by GPCB lated standards. reports. M/s. cd., Vapi has th standard ver to carry eters. vironmental for overall
	mangroves, if any, on the site should not be disturbed in any way.	There are a area. How developed	vever by NS( er Cor	mangrove CSM and s	conserva ame has b	tion plan een submi	the project has been tted. nditions for
(vii)	A copy of the clearance letter will be marked to the concerned Panchayat / local NGO, if any, from whom any suggestion / representation has been received while processing the proposal.	Not applic		present			
(viii)	The Gujarat Pollution Control Board should display a copy of the clearance letter at the Regional Office, District Industries center and	Not Applic This condi		es not bel	ong to pro	ject propo	nent.



Adani Ports and Special Economic Zone Limited, Mundra.

From : Oct'22 To : Mar'23

Sr. No.	Conditions as per clearance letter	Compliance Status as on 31-03-2023
	Collector's Office / Tehsildar's Office for 30 days.	
(ix)	The funds earmarked for environment protection measures should be maintained in a separate account and there should be no diversion of these funds for any other purpose. A year wise expenditure on environmental safeguards should be reported to this Ministry's Regional Office at Bhopal and the State Pollution Control Board.	Complied. Separate budget for the Environment protection measures is earmarked every year. All environment and horticulture activities are considered at corporate level and budget allocation is done accordingly. No separate bank account is maintained for the same however, all the expenses are recorded in advanced accounting system of the organization. Budget for environmental management measures (including horticulture) for the FY 2022-23 is to the tune of INR 1448.06 lakh. Out of which, Approx. INR 1366.28 lakh are spent during the year FY 2022-23. Detailed breakup of the expenditures for the past 3 years is attached as
(x)	Full support should be extended to the officers of this Ministry's Regional Office at Bhopal and the officers of the Central and State Pollution Control Board by the project proponents during their inspection for monitoring purposes, by furnishing full details and action plans including the action taken reports in respect of mitigative measures and other environmental protection activities.	<ul> <li>Annexure - 5.</li> <li>Complied.</li> <li>APSEZL is always extending full support to the regulatory authorities during their visit to the project site.</li> <li>Last visit of Regional Office, GPCB was done on 07.03.2022 for Main port and compliance of the same has been submitted vide our letter dated 11.03.2022. Details of the same were submitted as part of compliance report submission for the duration of Oct'21 to Mar'22.</li> <li>Inline to the compliance certification process of Environment Clearance condition of Waterfront Development Plan, RO, MoEF&amp;CC Bhopal had visited the site on 27<sup>th</sup> &amp; 28<sup>th</sup> January, 2020 for compliance verification. APSEZ provided all requisite information and documents required by the Regional Officer MoEF&amp;CC). During the said compliance verification visit and as per the compliance observed.</li> <li>Inline to the compliance certification process of Consent to Operates of existing facilities developed under Waterfront Development Plan, RO, GPCB, Gandhidham had visited the</li> </ul>



From : Oct'22 To : Mar'23

Sr. No.	Conditions as per clearance letter	Compliance Status as on 31-03-2023
		site on 17 <sup>th</sup> March, 2021 for compliance verification. APSEZ provided all requisite information and documents required by the Regional Officer GPCB). During the said compliance verification visit and as per the compliance certification received, there was no non-compliance observed.
		Inline to the compliance of MoEF&CC Order dated 18 <sup>th</sup> September, 2015, Joint Review Committee (JRC) comprising officials from various competent authorities visited the APSEZ, Mundra from 1 <sup>st</sup> to 3 <sup>rd</sup> September, 2021 to monitor the progress of implementation of the conditions stipulated in the order. APSEZ provided all requisite information and documents required by the JRC. As per the report received by MoEF&CC vide dated 01.12.2021, there was no non- compliance observed.
(xi)	In case of deviation or alteration in the project including the implementing agency, a fresh reference should be made to this Ministry for modification in the clearance conditions or imposition of new one for ensuring environmental protection.	Complied. Construction phase is completed and the project is in operation phase. There is no deviation or alteration in project including implementing agency.
(xii)	This Ministry reserves the right to revoke this clearance, if any of the conditions stipulated are not complied with to the satisfaction of this Ministry.	Point noted.
(xiii)	This Ministry or any other competent authority may stipulate any other additional conditions subsequently, if deemed necessary, for environmental protection, which should be complied with.	Point noted.



Logistics

## Adani Ports and Special Economic Zone Limited, Mundra.

From : Oct'22 To : Mar'23

Sr. No.	Conditions as per clearance letter	Compliance Status as on 31-03-2023
(xiv)	The project proponent should advertise in at least in two local newspapers widely circulated in the region around the project, one of which should be in the vernacular language of the locality concerned informing that the project has been accorded environmental clearance and copies of clearance letter are available with the State Pollution Control Board and may also be seen at the website of the Ministry of Environment & Forests at http://www.envfor.nic.in.	Complied
	The advertisement should be made within seven days from the date of issue of the clearance letter and a copy of the same should be forwarded to the Regional office of this Ministry at Bhopal.	
(xv)	The projects proponents should inform regional Office at Bhopal as well as the Ministry, the date of financial closure and final approval of the project by the concerned authorities and the date of start of land development work.	Complied. The construction phase is completed and the project is in operation phase.

## Annexure – A



#### Status of the conditions stipulated under CRZ Recommendation

Half yearly Compliance report of CRZ recommendation for the project namely "Development of Multipurpose berth (Terminal – 2) at Mundra Port, Dist. Kutch" issued by DoEF, GOG vide letter no. ENV-10-2005-222-P dated 12<sup>th</sup> October, 2006.

Sr. No.	Conditions	Compliance Status as on 31.03.2023
Spec	cific Condition	
1	The provision of the CRZ notification of 1991 and subsequent amendments issued from time to time shall be strictly adhered to by the GAPL. No activity in contradiction to the provision of the CRZ Notification shall be carried out by the GAPL.	Complied. Construction activities are completed and the project is in operation phase. All stipulations with respect to the CRZ notification and its subsequent amendments are complied with.
2	All permissions from different Government Departments / agencies shall be obtained by the GAPL before commencing the expansion activities.	Complied. Please refer to specific condition no. 2 of the EC and CRZ clearance above for details upon NOC & CC&A obtained from GPCB. Construction activity is already completed and the project is in operation phase. APSEZ had obtained No Objection Certificate vide GPCB letter No. GPCB/Unit- 1/FT-139/11944 dated 27 <sup>th</sup> April 2005.
3	No Dredging and /or reclamation activity shall be carried out in the CRZ area categorized as CRZ (i) and it shall have to be ensured that the mangrove habitats and other ecologically important and significant areas are not affected due to any of the project activities.	Complied. No dredging or reclamation is carried out in CRZ – 1 (A) area. Capital dredging is completed and only maintenance dredging is being carried out, Please refer to specific condition no. x of the EC and CRZ clearance for mangrove conservation.
4	The dredge material shall be disposed of into pre- designated areas duly identified and got approved through the Gujarat Coastal Zone Management Authority	Complied. Construction and capital dredging activities are completed and the project is in operation phase. Impact assessment was done for the same and EIA report was submitted to GCZMA and MoEF&CC based on which the final Environmental and CRZ clearance was granted.



From : Oct'22 To : Mar'23

Sr. No.	Conditions	Compliance Status as on 31.03.2023
	for which the company shall have to make separate application along with proper EIA indicating the exact location of the dredge material disposal area on the CRZ map of the region prepared by the Space Application Center, Ahmedabad, as there exists best mangrove area in and around Bocha and Navinal islands, which requires to be protected.	Detail on study for conservation and monitoring for natural mangrove stands at Mundra is as provided in condition no. 3 above.
5	Massive mangrove plantation activity in at least 1200 ha. Area shall be carried out within a time frame of 5 years commencing from July, 2006 without any delay whatsoever.	Complied. It may be noted that to enhance the marine biodiversity, till date APSEZ has carried out mangrove afforestation in 3890 ha. area across the coast of Gujarat. Total expenditure for the same till date is INR 1070.8 lakh. Details on mangroves afforestation & Green belt development carried out by APSEZ till date is annexed as <b>Annexure – 1</b> . Please refer condition no. v of specific conditions (EC & CRZ Clearance) for further details.
6	No effluent or sewage shall be discharged into the sea / creek or in the CRZ area and shall be treated to conform the norms prescribed by the Gujarat Pollution Control Board and would be reused/ recycled within the plant premises.	Please refer to specific condition no. xi of the EC and CRZ clearance above for more details.
7	All the recommendation and suggestions given by the NIO in its Comprehensive Environment Impact Assessment report for conservation / protection and betterment of	environment given by the NIO in its comprehensive EIA have been implemented. Few examples are provided



From : Oct'22 To : Mar'23

Sr. No.	Conditions		nce Status as on 1.03.2023
	environment shall be implemented strictly by the	Few Marine EIA recommo	endations:
	GAPL.	Operational protocols and safety procedure should be printed and freely available to concerned staff. The employees must be adequately trained to inculcate a high level of competence not only in day to day operations but also during emergency situations. Periodic refresher courses must also be organized to maintain the level of their competence.	operational protocols and safety procedures as a part of ISO 14001:2015, ISO 45001:2018 and ISO 9001:2015 certifications. APSEZ has established training department to impart training to its employees. IMO module course organized by OSCT India, ICG & Sea Care Marne Services are conducted & 24 personnel have achieved IMO level 1, 04 personnel have achieved IMO Level 2. Different training modules as Oil Spill, Oil Spill Equipment, Oil spill Management course, Notification exercise, Table Top, Incident are conducted at different frequency.
		Temporary colonies of workforce should be located sufficiently away from the HTL with proper sanitation. Adequate arrangement of fuel supply to the workers should be made to discourage them from using mangroves for firewood.	Construction activity is already completed. Most of the construction labours were residing in the nearby villages where all basic facilities are easily available. However, for those residing near the construction site, infrastructure facilities such as water supply, fuel, sanitation, first aid, ambulance etc. were provided by APSEZ.



From : Oct'22 To : Mar'23

Sr. No.	Conditions	Compliance Status as on 31.03.2023				
		required to adherence of ships to Marpol protocol and related regulations.				
		ManualListingBerthingPolicy& TariffProcedureforStructure is made availableconductingshipforconductingshipmovement operationsin the port area muststaff and made available onweblinkbeavailableto theweblinkconcerned staff.PIB_06122013.pdfPort Information Booklet is also made available on weblink www.adaniports.com/Port_ Operations_Port_Tariffs.aspx				
8	The construction and operational activities shall be carried out in such a way that there is no negative impact on mangroves and other coastal / marine habitat. The construction activities and dredging shall be carried out only under the constant supervision of the NIO.	Complied. Construction and capital dredging activity is already completed. All operational activities are being carried out in such a way that there are no impacts on the nearby mangroves. Details on mangrove conservation and afforestation are provided against Specific Condition No. 5 above.				
9	The GAPL shall strictly ensure that no creeks are blocked due to any activity at Mundra Port and the mangrove habitats are neither disturbed nor destroyed due to any activity.					
		All above creeks are in existence allowing free flow of water and there is no filling or reclamation of any creek area. APSEZL has so far constructed 19 culverts having				



From : Oct'22 To : Mar'23

Sr. No.	Conditions	Compliance Status as on 31.03.2023
		total length of approx. 1100 m with total cost of INR 20 Crores. Three RCC Bridges have been constructed over Kotdi creek with total length of 230 m and cost of INR 10 Crores. Photographs of the same have already been submitted as part of the compliance for the period of Apr'17 to Sep'17.
		As per the bathymetry study carried out by NCSCM in 2017-18, it can be concluded that there are sufficient depths at the creek mouths and all creek mouths are open allowing flushing of water.
10	The GAPL shall contribute	Complied
	financially for any common study or project proposed that may be proposed by this Department for	As part of the directions given by MoEF&CC vides order dated 18 <sup>th</sup> Sep, 2015, following studies were conducted.
	environmental management / conservation / improvement for the Gulf of Kutch.	<ol> <li>NCSCM study on comprehensive and integrated plan for preservation and conservation of mangroves and associated creeks in and around APSEZ and the same was submitted to the GCZMA on 04.06.2018. Details of the same were submitted along with half yearly EC Compliance report for the period Apr'19 to Sep'19. The cost of said study was 3.15 Cr, which was incurred by APSEZ.</li> </ol>
		The same was further submitted to GCZMA and MoEF&CC for their examination and recommendation vide (with a copy to MoEF&CC vide letter dated 04.06.2018 & reminder letter vide dated $4^{th}$ Jan, 2019). Presentation on the findings of the report was made to GCZMA committee on $4^{th}$ October 2019 and the recommendation for the same has been received vide email dtd $22^{nd}$ Sept, 2020 with conditions.
		As a part of GCZMA recommendations and NCSCM mangrove conservation action plan, APSEZ has undertaken following activities with expenditure.
		<ul> <li>a. Mangrove mapping and monitoring in and around APSEZ – 23.56 Lacs</li> <li>b. Tidal observation in creeks in and around APSEZ –</li> </ul>



From : Oct'22 To : Mar'23

Sr.	Conditions	Compliance Status as on
No.		31.03.2023
		<ul> <li>1.0 Lacs</li> <li>Algal &amp; Prosopis removal from Mangrove area - The cost of the said activity was INR 2.35 Lacs incurred by APSEZ during FY 2022-23. The details of algal removal is attached as Annexure - 3.</li> <li>Awareness of mangroves importance in surrounding communities &amp; Fodder support - The expenditure for fodder supporting activities was approx. 200.89 Lacs during FY 2022-23, which was incurred by APSEZ.</li> </ul>
		To comply with the GCZMA recommendations regarding mangrove monitoring at every 2 years, APSEZ earlier awarded work order to NCSCM, Chennai vide order no. 4802018994, dated 29/07/2022 with cost 23.77 Lacs for mangrove mapping in and around APSEZ, but due to some financial disputes and no proper response from NCSCM side regarding resolution, the work order has been revoked.
		After that as suggested by Joint Review Committee in its report that mangrove related studies may be undertaken by different agencies on a rotation basis for a better review of the mangroves, APSEZ issued work order to the Gujarat Institute of Desert Ecology (GUIDE), Bhuj vide order no. 4802027981, dated 10/04/2023 for mangrove mapping in and around APSEZ, Mundra. The cost of said work is 23.60 Lacs (Including Taxes), which will be paid by APSEZ.
		Please refer to specific condition no. x of the EC and CRZ clearance for more details w.r.t. Mangrove conservation action plan.
		2. A Regional Impact Assessment study to identify impacts of all the existing as well as proposed project activities in Mundra region inline to ToR issued by GCZMA. CIA Report was prepared inline to the ToR by Chola MS and the same was submitted to the GCZMA on 30.04.2018. Details of the same were submitted along with half yearly EC Compliance report for the period Apr'19 to Sep'19. The cost of said study was 1.3 Cr, which was incurred by APSEZ.



From : Oct'22 To : Mar'23

Sr. No.	Conditions	Compliance Status as on 31.03.2023
		<ul> <li>Presentation on the findings of the report was made to GCZMA committee on 4<sup>th</sup> October 2019 and after detailed discussion, authority has decided to constitute committee to discuss the details of the report further.</li> <li>Reminder Letter vide dated 07.09.2020 &amp; 10.03.2021 submitted to the GCZMA, Gandhinagar for further directives to present the findings of the CIA report in detail. Details were submitted along with last half yearly compliance report for the period Oct'20 to Mar'21.</li> <li>Presentation done before GCZMA on 31.10.2021 and 16.02.2021 to discuss proposed EMP of CIA study in detail and way forward.</li> <li>GCZMA, Gandhinagar issued a letter to co-ordinate with various departments in the matter of CIA with Gujarat Pollution Control Board as Nodal Agency vide dated 12th July, 2022.</li> <li>APSEZ submitted the letter to GPCB for detailed deliberation and suitable action / way forward vide letter dated 20th July, 2022. Details are -the same were submitted during last compliance period Apr'22 to Sep'22.</li> <li>However, APSEZ is already complying with the Environment Management Plan (applicable to APSEZ) suggested in Cumulative Impact Assessment report. The detailed compliance, applicable to APSEZ is attached as Annexure - 6.</li> </ul>
11	The construction debris and/or any other type of waste shall not be disposed of into the sea, creek or in the CRZ areas. The debris shall be removed from the construction site immediately after the construction is over.	Complied.
12	The construction camp shall be located outside the CRZ area and the construction labour shall be provided the	Complied. The construction activity of said project is already completed. Project is in operation phase.



Sr. No.	Conditions	Compliance Status as on 31.03.2023
	necessary amenities, including sanitation, water supply & fuel and it shall be ensured that the environmental conditions	No construction camps were located in CRZ area. Most workers came from nearby villages however, for others; construction camps were located outside CRZ area.
	are not deterioted by the construction labours.	All necessary infrastructure and facilities like mobile toilets, safe drinking water, medical health care etc. were provided.
13	The GAPL shall prepare and regularly update their local Oil Spill Contingency and Disaster Management Plan in for their all activities in Mundra Port consonance with the National Oil Spill and Disaster Contingency Plan and shall submit the same to this department after having it vetted through Indian Coast Guard.	Complied. Oil spill contingency response plan is being updated on regular basis and the same was last updated on 31.07.2022 is in place and implemented. The Oil spill contingency response plan same were submitted during last compliance period Apr'22 to Sep'22. Latest Regional Level Pollution Response exercise <b>"SWACHCHH SAMUDRA-NW 2022"</b> was carried out by Indian Coast Guard on 12 <sup>th</sup> April, 2022 at Vadinar, Gujarat. All participants from various Oil Handling Agencies and Stakeholders (ICG, RELIANCE, ESBTL, OOCL, APSEZ, BORL, VOTL (NAYARA) were participated in this exercise. Details of the same same were submitted during last compliance period Apr'22 to Sep'22.
		For responding to oil spill, the Indian Coast Guard has developed the National Oil Spill Disaster Contingency Plan NOSDCP which has the approval of the Committee of Secretaries and has been in operation since 1996. Oil Spill Contingency Response Plan (OSCRP) prepared by APSEZ is in accordance with the NOSDCP. Disaster Management Plan is updated regularly and the
		updated DMP was submitted to the MoEF & CC along with half yearly compliance report Apr – 2016 to Sep – 2016.
		On Site Emergency Response Plan and Crisis Management Plan is in place and implemented. The updated On site emergency plan were submitted along with EC compliance report submission for the period of



From : Oct'22 To : Mar'23

Sr.		Compliance Status as on				
No.	Conditions	31.03.2023				
		Oct'21 to Mar'22.				
14	The Gujarat Maritime Board shall expedite for the Vessel Traffic Management System for the Gulf of Kutch and would work out the modus operandi for cost sharing by	Point noted. APSEZ is practicing well defined traffic control procedure. A VTMS service for Gulf of Kutch is operated by				
	the different players in the Gulf indicating the GAPL. The GAPL shall contribute	Directorate General of Lighthouses and Lightships (DGLL), Govt. of India.				
	for the same as may be decided by the Gujarat Marine Board or any other	Marine Control of APSEZ provides traffic update to vessels in Mundra Port Limit on VHF Channel- 77.				
	competent authority for this purpose.					
		Mundra port has subscribed and taking VTMS feed from Kandla from link <u>www.vts.gov.in</u>				
15	The GAPL shall bear the cost of the external agency that may be appointed by this Department for supervision / monitoring of proposed activities and the environmental impacts of the proposed activities.	Complied Please refer to condition no. 10 of the CRZ recommendations above for details upon cost incurred for various proposed studies and activities.				
Gene	eral Condition					
16	The ground water shall not be tapped by the GAPL to meet with the water requirement in any case.	Complied. APSEZ does not draw any ground water for the water requirement. Present source of water for various project activities is desalination plant of APSEZ and/or Gujarat Water Infrastructure Limited (GWIL). Average water consumption for entire APSEZ area is 4.52 MLD during compliance period i.e. Oct'22 to Mar'23.				
17	The GAPL shall take up massive greenbelt development activities in consultation with Forest and	Complied. APSEZ has consulted Gujarat Institute of Desert Ecology (GUIDE) as they are one of the authorized agencies of				



From : Oct'22 To : Mar'23

Sr.	Conditions	Compliance Status as on
No.		31.03.2023
	Environment Department.	Dept. of Forest & Env., Govt. of Gujarat for carrying out mangrove afforestation. Please refer condition no. v of specific conditions (EC & CRZ Clearance) for further details.
18	The GAPL shall have to contribute financially for taking up the socio- economic upliftment activities in this region in consultation with the Forests and Environment Department and the District Collector / District	upliftment program and shares with FOKIA (Federation of Kutch Industries Association) chaired by District Collector quarterly. APSEZL have provided necessary facilities including health care, education, sanitation, livelihood, drinking
19	Development officer. A separate budget shall be earmarked for the purpose of socio-economic upliftment activities and details thereof shall be furnished to this department as well as the MoEF&CC, GOI from time to time. The details with respect to the expenditure from this budget head shall also be furnished on annual basis.	water & other infrastructural support to Local community in the region. For further information related to the CRS activities being carried out by Adani Foundation in Mundra region, please refer to specific condition no. 7 of the EC and CRZ clearance above.
20	A separate environment management cell with qualified personnel shall be	Complied. APSEZL has a well-structured Environment Management Cell, staffed with qualified manpower for implementation of the Environment Management Plan at site. Site team report to Sr. Manager (Environment) at Corporate, who heads the Environment Management Cell who directly reports to the top management. Environment Management Cell Organogram were submitted as part of compliance report submission for the duration of Apr'21 to Sep'21. And there is no further change.
21	Environmental Post Project	Complied.



Sr. No.	Conditions			Con	-	e Status 3.2023	as on		
	Monitoring report indicating the changes, if any, with respect to the baseline environmental quality in the coastal and marine environment shall be submitted every year by the GAPL to this department as well as to the MoEF&CC, GOI.	The quality of treated effluent, emission and noise level is being monitored regularly by a MoEF&CC/NABL accredited agency namely M/s. Unistar Environment and Research Labs Pvt. Ltd. Monitoring results are confirming to the applicable norms. Marine monitoring (Surface, Bottom & Sediment) is being carried out once in a month. Summary of the same for duration from Oct'22 to Mar'23 is mentioned below.							
		Total S	ampli	ng Loca		09 Nos.			
		Param	11615		Surface	<b>A</b>		Bottom	0
		eter	Unit	Min	Max	Averag e	Min	Max	Avera ge
		ρН		7.96	8.28	8.17	7.68	8.14	8.02
		BOD (3) Days @ 27 oC)         mg/L         2.4         3.4         2.92         BDL(M DL:1.0)         BDL( MDL:1 L:1.0)         BDL(M DL:1.0)							
		TSS	mg/L	86	162	129.76	78	148	110.48
		DO	mg/L	5.8	6.32	6.08	5.63	6.22	5.91
		Salinit y	ppt	35.02	36.82	35.71	35.56	37.02	36.24
		TDS	mg/L	35108	37210	35902	35614	3784 0	36425
						for deta	*MDL - Mir ailed an	alysis r	•
		Approx. INR 15.32 Lakh is spent for all environmental monitoring activities during the FY 2022-23 for overall APSEZ, Mundra.							
22	The GAPL shall have to contribute financially to support the National Green Corps Scheme being implemented in Gujarat by the GEER foundation, Gandhinagar in consultation with Forests and Environment Department.	Complied. Necessary contribution if require will be provided on hearing from GEER foundationto support NGC scheme.							



From : Oct'22 To : Mar'23

Sr. No.	Conditions		Compliance Status as on 31.03.2023			
23	A six monthly report of compliance of the conditions mentioned in this letter shall have to be furnished by the GAPL on a regular basis to this department without fail.					
		Sr. No.	Compliance period	Date of submission		
		1	Oct'19 to Mar'20	20.05.2020		
		2	Apr'20 to Sep'20	26.11.2020		
		3	Oct'20 to Mar'21	25.05.2021		
		4	Apr'21 to Sep'21	30.11.2021		
		5	Oct'21 to Mar'22	30.05.2022		
		6	Apr'22 to Sep'22	30.11.2022		
24	Any other condition that may be stipulated by this department from time to time for environment protection / management purpose shall also have to be complied with by the GAPL.	Any othe	-	ted for environment ose will be complied by		

## Annexure – 1



### Details of Greenbelt Development at APSEZ, Mundra

	Total Green Zone Detail till Up to March 2023					
LOCATION	Area (In Ha.)	Trees (Nos.)	Palm (Nos.)	Shrubs (SQM)	Lawn (SQM)	
SV COLONY	72.29	34920.00	7962.00	69696.00	100646.00	
PORT & NON SEZ	81.61	149359.00	19220.00	75061.78	62966.38	
SEZ	115.70	226120.00	20489.00	220583.60	28162.03	
MITAP	2.47	8113.00	33.00	3340.00	4036.00	
WEST PORT	104.29	248074.00	66816.00	24112.00	16369.00	
AGRI PARK	8.94	17244.00	1332.00	5400.00	2121.44	
SOUTH PORT	14.45	27530.00	3470.00	3882.00	3327.26	
Samundra Township	58.26	63722.00	11834.00	23908.89	47520.07	
Productive Farming (Vadala Farm)	0.00	0.00	0.00	0.00	0.00	
TOTAL (APSEZL)	457.99	775082.00	131156.00	425984.27	265148.18	
		906238.00				



#### Details of Mangrove Afforestation done by APSEZ

SI. no.	Location	District	Area (Ha)	Duration	Species	Implementation agency
1	Mundra Port	Kutch	24	-	Avicennia marina	Dr. Maity, Mangrove consultant of India
2	Mundra Port	Kutch	25	-	Avicennia marina	Dr. Maity, Mangrove consultant of India
3	Luni/Hamirmora (Mundra,)	Kutch	160.8	2007 - 2015	Avicennia marina, Rhizophora mucronata, Ceriops tagal	GUIDE, Bhuj
4	Kukadsar (Mundra)	Kutch	66.5	2012 - 2014	Avicennia marina	GUIDE, Bhuj
5	Forest Area (Mundra)	Kutch	298	2011 - 2013	Avicennia marina	Forest Dept, Bhuj
6	Jangi Village (Bhachau)	Kutch	50	2012 - 2014	Avicennia marina	GUIDE, Bhuj
7	Jakhau Village (Abdasa)	Kutch	310.6	2007-08 & 2011-13	Avicennia marina, Rhizophora mucronata, Ceriops tagal	GUIDE, Bhuj
8	Sat Saida Bet	Kutch	255	2014-15 & 2016-17	Avicennia marina & Biodiversity	GUIDE, Bhuj
9	Dandi Village	Navsari	800	2006 - 2011	Avicennia marina, Rhizophora mucronata, Ceriops tagal	GEC, Gandhinagar
10	Talaja Village	Bhavnagar	50	2011-12	Avicennia marina	Forest Dept, Talaja
11	Narmada Village	Bhavnagar	250	2014 - 2015	Avicennia marina	GEC, Gandhinagar
12	Malpur Village	Bharuch	200	2012-14	Avicennia marina	SAVE, Ahmedabad
13	Kantiyajal Village	Bharuch	50	2014-15	Avicennia marina	SAVE, Ahmedabad
14	Devla Village	Bharuch	150	210-16	Avicennia marina	SAVE, Ahmedabad
15	Village Tala Talav (Khambhat)	Anand	100	2015 - 2016	Avicennia marina	SAVE, Ahmedabad
16	Village Tala Talav (Khambhat)	Anand	38	2015 - 2016	Avicennia marina	GEC, Gandhinagar
17	Aliya Bet, Village Katpor (Hansot)	Bharuch	62	2017-18	Avicennia marina & Rhizophora spp.	GEC, Gandhinagar
18	Kukadsar- (Bhadeswar- Mundra)	Kutch	250	2021-22	Avicennia marina	Shreeji Enterprise, Amreli
19	Kukadsar- (Bhadeswar- Mundra)	Kutch	750	2022-23	Avicennia marina	Shreeji Enterprise, Amreli
	Total					

# Annexure – 2





# Annual Report 2022-23

CSR Kutch

Adani Foundation Adani House, Port Road, Mundra – Kutch 370 421 [info@ądanifoundation.com] [www.adanifoundation.com]



#### Our Journey by Mr. Rakshit Shah Executive Director APSEZ

The year 2022-23 has passed off with <u>motivation</u> through recognition by ASSOCHEM for health care awards which shows <u>courage</u> to work for the commitment given to the community. It is necessary that sustained growth is achieved at rural level along with the industrial development. This can be made possible by involving more and more people in the rural development programme.

Since beginning, The Adani Foundation Mundra is committed to the cause of the deprived and underprivileged. It has been working relentlessly across 6 Talukas, covering 92 villages, to uplift the lives of more than 60,000 families with a multi-faceted approach.

This year conceded with more streamline and scalable project of Education i.e. Utthan – to enhance primary education of 70 schools of Mundra including 8 High Schools, milestone achievement in Fisherman amenities project by Providing skill and livelihood to 34 fisherfolk youth, 225 Homebiogas with partnership approach with objective to reduce chemical fertilizer usage in seven villages of Mundra , considerable impact created by Mangroves Biodiversity projects and new era defined in agriculture projects i.e. Super Napier, dates offshoots and Dragon Fruit Cultivation

Gram Bharti has proved a benchmark platform for Self help groups at PAN India which is true support with promoting skill & sustainability. Massavie Tree plantation drive "Vriksh Se Vikas" initiated with aim of plantation 1 Lac Trees in Mundra Taluka in upcoming year.

Jyoti ben Tank – one of the best women farmer of Mundra awarded by "Amazing Indian Award by Vice President of India". District Animal Welfare Department recognized Adani Foundation for best contribution during Lumpy outbreak.

The people of Kutch have generously supported the activities carried out by the Adani Group or else this wouldn't have been possible. Their determination, understanding and commitment have strengthened the development even more.

Our Achievement would not be possible without the ultimate support by Mr. Gowda (COO, AF), Mr. V S Gadhvi, Executive Director – AF, Ms. Shilin R Adani (Managing Trustee) and generous faith and passionate support by Dr. (Mrs.) Priti G Adani, Chairperson– Adani Foundation

## index

CSR Kutch	
Environment Sustainability	5
Education Sustainable Livelihood Projects	14 25
Community health Project	41
Community Infrastructure Development	45
Community Resource Center-CRC	48
Adani Skill Development –Bhuj	51
Dignity of Work Force Program – EVP	55
CSR Tuna	59
CSR Abdasa	61
Community Speaks	62
Events and Day Celebration	71
Awards and Accolades	81
Beneficiaries Count	83
Budget Utilization	84
Media Coverage	85

## Demographic Details

CSR
KUTCH

Block	Villages	No. of HHs	Population
Mundra	61 Village and 9 Fishermen Vasahat	35192	153179
Anjar	3 Villages	4350	18500
Nakhtrana	8 Villages	4093	16373
Bite – Abdasa	12 Villages	2415	9660

- 1. Adani Ports and SEZ Limited
- 2. Adani Power Mundra Limited
- 3. Adani Wilmar Limited
- 4. Adani Wilmar Caster Limited
- 5. Kutchh Copper Limited
- 6. Mundra Solar Panel Making Unit
- 7. Green to PVC Mundra Limited
- 8. Adani Kandla Bulk Terminal Port Pvt Limited
- 9. Adani Solar Limited Bitta, Abdasa
- 10. Adani Green Energy Limited Nakhatrana
- 11. Adani Cementation Limited Lakhpat
- 12. Adani Transpoission Limited Mandvi

## ENVIRONMENT SUSTAINABILITY PROJECTS



## ENVIRONMENT SUSTAINABILITY

Environmental sustainability is the responsibility to conserve natural resources and protect global ecosystems to support health and wellbeing for present and future. These components are closely interrelated and mutually re-enforcing Under Corporate Environmental responsibility.

To make connections between human actions Environment & biological diversity found within a habitat and/or ecosystem, Adani Foundation executing various Project i.e. massive tree plantation drive, Mangroves, biogas provision, forest development and drip irrigation

**Biodiversity conservation**: to preserve biodiversity and Natural Resources. **Regenerative capacity**: Protect the depletion of natural resources and keep the harvest rate of renewable resources within the capacity of regeneration.

Environment Sustainability Projects : Ensuring ecological balance, protection of flora and fauna, terrestrial and coastal spices conservation, welfare, agro forestry, conservation of natural resources and maintaining quality of soil, air and water





#### 1. Miyawaki – Nana Kapaya

Miyawaki- Dense Plantation is developed n year 2021-22 at Nana Kapaya Village in 2.0 acre land. Miyawaki plot is very close to sewage water tank so watering to plantation by the same. From current year GP has taken ownership for monitoring and watering.

Plantation of 5880 saplings of different 42 spices is completed which will resulted in dense forest due to good rain this year.

#### 2. Smritivan Memorial park- Bhuj

The memorial will occupy around 406 acres of space of the Bhujia Dungar near Bhuj, Kutch that will show people's oppressive response to a natural disaster.


Adani Foundation has supported for 47000 saplings in Smriti van @ 100 Las INR.

With a vision to Enhance the diversity of mangrove and its associated species in suitable coastal region of Kachchh, which in turn would enhance the faunal diversity and fishery resources of the area by providing suitable habitats and breeding ground. The ultimate aim of the project is to improve overall coastal biodiversity of the region which in turn assist in improving the livelihood of the coastal populace

Total five mangrove species, such as Ceriops, Aegiceras and Rhizophora were selected which in turn enhanced the dependent faunal diversity of the area. Thereby, there will be an increase considerable biodiversity of the area. The initial pilot trails were undertaken in an area of approximately 16 hector during the period between 2019 and 2023 with the active participation of local communities. Current year 4 Hector plantation is in progress which will be resulted in 20 Hector Mangroves Biodiversity Park within one year

S. NO	Mangrove Associate	Life form
1	Suaeda Spp.	Herb
2	Porteresia coarctata	Herb
3	Opuntia elatior	Shrub
4	Sesuvium portulacastrum	Herb
5	Ipomoea biloba	Climber
6	Salvadora persica L.	Shrub
7	Urochondra setulosa	Herb







Home biogas is the Israel based company was founded in 2012 manufactures dynamic biogas unit not only for farm waste but for kitchen waste too. Under Gram Utthan Project, Adani Foundation is supporting home biogas to farmers periphery Villages.

Promotion of Natural Farming-Home biogas And Improving the health and living conditions for the millions of families that are still cooking on charcoal and wood. Adani Foundation is not only supporting but creating awareness to save environment and health of the community who regularly cooking on Chula. It is proven that one hour cooking on Chula is as dangerous as smoking 40 cigrates.

Till date 225 farmers are utilizing it with satisfaction and considerable outcome by saving Average Rs. 23,400 for gas and fertilizer as well – with Economic benefit of Rs. 52.65 Lacs. 100 Farmers are linked up with Gobardhan Yojana in which DRDA is providing Biogas with Rs. 5000 Contribution. Adani Foundation has worked as a facilitator between DRDA and Beneficiaries farmers in filling and submission of forms. Total 325 farmers are supported with Biogas as sustainable environment protection



#### 4,176 TONS OF ANIMAL MANURE TREATED

359,687 HOURS OF CLEAN COOKING;9.3 TONS OF BIOGAS CREATED325 TONS OF FIREWOOD REPLACED;

#### 47,375 HOURS SAVED ON REDUCTION OF FIREWOOD &COLLECTION 1225 TONS CO2 EMISSION REDUCTION



Reducing organic waste + Transitioning to renewable energy + Motivation for reduction in use for fertilizer

#### 5. Water Conservation Project - CSR

Since 10 years considerable Water Conservation Work carried out in Mundra Taluka. Due to satisfactory rain in current year 1.11 mtr ground water table increased in coastal belt of Mundra as per Government Figures. Our water conservation work is as Below.

- Large number of water harvesting structure (18 Nos. of check dams in coordination with salinity department) and Augmentation of 3 check dams
- Ground recharge activities (pond deepening work for 61 ponds) individually and 26 ponds under Sujlam Suflam Jal Abhiyan were built leading to a significant increase in water table and higher returns to the farmers
- New Pond Deepening Under Ajadi ka Amrut Mahotsav done in Goyarsama village. Approx Deepening Capacity is 12000 Cum.
- Roof Top Rain Water Harvesting 145 Nos. (40 Nos current year) which is

having 10,000 litre storage which is sufficient for one year drinking water purpose for 5 people family.

- Recharge Bore well 208 Nos which is best ever option to direct recharge the soil
- Drip Irrigation approx. 1505 Farmers benefitted in coordination with Gujrat Green Revolution Company till date
- Bund construction on way of Nagmati River could save more than 575 MCFT water quantity which recharged in ground due to which bore well depth decreased by 50-100 Ft in Zarpara, Bhujpur and Navinal Vadi Vistar.
- Check dam gate valve construction at Bhujpur which controlled more than 350 MCFT water to go into sea and get recharged current year.
- Pond Pipe line work at Prasla Vistar Zarpara which increase recharge capacity more than 25% in 100 hector area.





#### • Impact

- 218500 men, women, children, and elderly impacted by this initiative.
- Total Dissolved Solids (TDS) in the ground water down by 16.7%.
- Ground water table up by 4.2 ft. over the last 5 years.
- In four villages water levels have increased by 15-20 ft. through borewell recharging facility
- Storage capacities of check dams and ponds increased by 106.44 MCFT. Total area benefited 2857 hectors.
- Annually 10000 Liters of water saved and up to INR 10000 saved per family.
- 80% reduction in money spent on labour.
- Up to 20% less money spent on electricity bills.
- 50% less water used as compared to conventional methods.
- Potable water available at doorstep. Earlier on an average women used to walk 1.3 kms to fetch water.
- On an average there has been up to 25% decrease in expenses on healthcare.
- Water availability has also ensured safety, security and overall wellbeing of women and children in the area.
- Initiatives and efforts made under water projects by Adani Foundation continues to provides sustainable solutions for community for their improved farming and ease of living.



## Water conservation and Management

#### Process Flow for Rooftop Rain Water Harvesting System



Social Survey & TDS mapping

Community Contribution





RRWHS



Impact

- Portable water at door step
- Cost saving for portable water
- Improved water quality with
- Creates water conservation
   awareness in rural community
- Improves standard of living of rural community

Total RRWHS :- 145 RRWHS Constructed in 2022-23 :- 40 Population Impacted :- 500+ Savings per household :- 10000+

## TDS difference between Ground water and RRWHS water



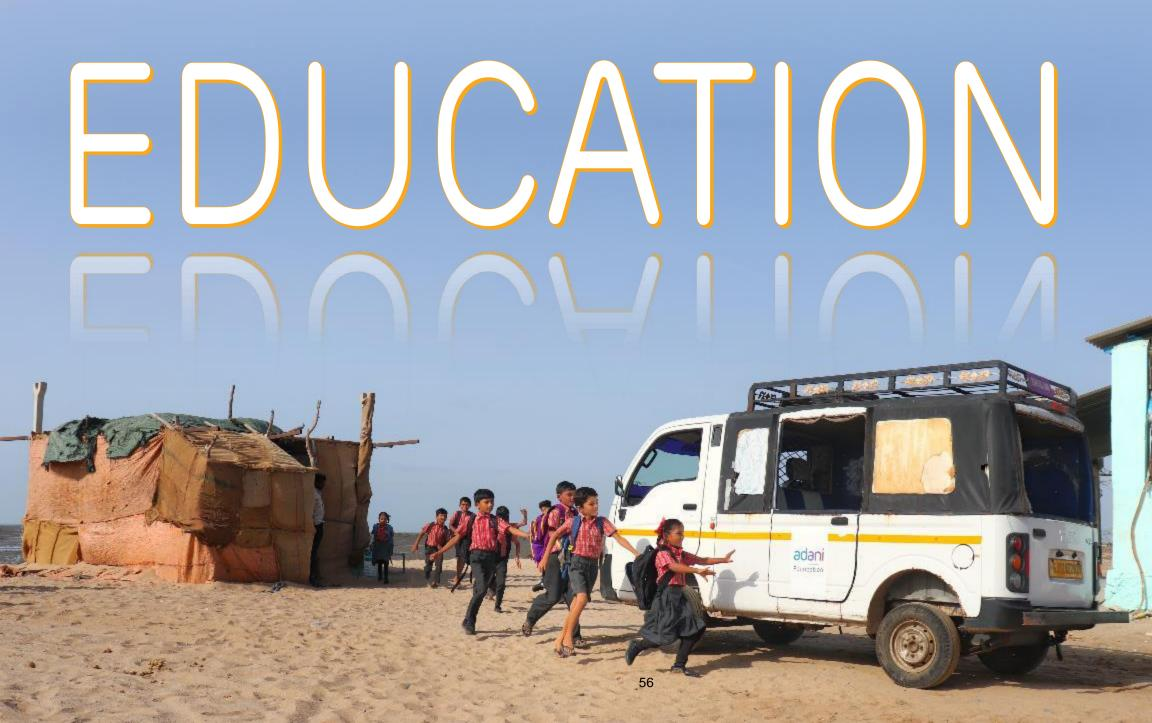
#### 6. Tree Plantation

Till the date 70,540 Tree have been planted at various Public places , Schools, GP and crematorium with their responsibility to nurture and maintain regularly.

For this passionate work our team Member Mr. Karshan Gadhvi was Felicited with Van Mitra Award by Forest department and GOG.

Adani Foundation has planted 1100+ fruit bearing trees at Bhujpur and 2100+ neem, pipal and native spices at Dhrub in coordination with District Forest Department and community with partnership approach







Utthan Schools in Kutch

## **PROJECT UTTHAN**

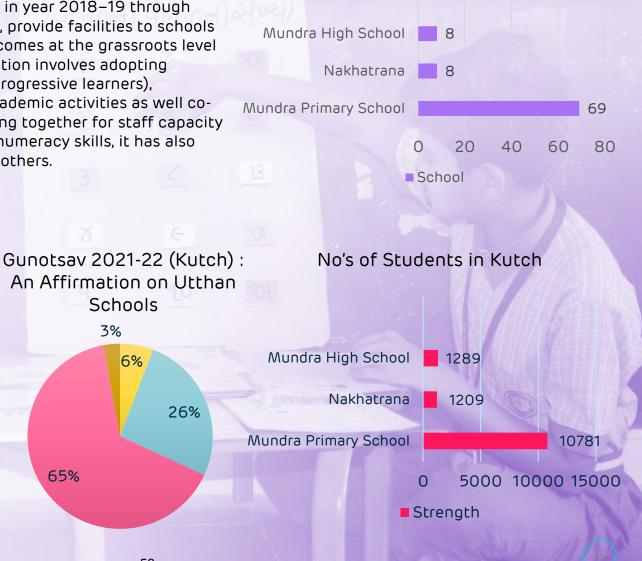
The Adani Foundation set out an innovative intervention in year 2018–19 through project Utthan to improve students' learning capabilities, provide facilities to schools to improve environment and achieve better learning outcomes at the grassroots level with the help of Utthan sahayak. This extensive intervention involves adopting government primary schools, tutoring Priya Vidyarthi's (progressive learners), introducing English as a Third Language, with various academic activities as well cocurriculum activities to end the dropout rates, and working together for staff capacity building. In order to improve children' basic literacy and numeracy skills, it has also engaged the help of educators and parents, especially mothers.

#### Key Aspect of Project Utthan

- Adopting government primary schools.  $\checkmark$
- Main streaming Progressive learners
- Enhancing Learning Outcomes  $\checkmark$
- Arresting dropout rates
- Introducing English as a Third Language  $\checkmark$
- Enabling Joyful Learning Spaces  $\checkmark$
- Collaborating for teachers' capacity building  $\checkmark$

Gunotsav is a quality enhancement initiative of the Government of Gujarat for bringing about improvement in learning levels of students at Elementary level Assessment is based on four core areas :

- Teaching learning outcomes  $\checkmark$
- School management  $\checkmark$
- Co-Scholastic activities  $\checkmark$
- Usage of resources.



A+ A B C

65%



Conduct baseline assessment of 7034 Students, 3364 Students were progressive learner, 1403 Students mainstreamed.

Location	Total Strength	Baseline Assessment	Progressive learner	Mainstream Students
Mundra	10799	6047	3029	1247
Nakhatrana	1267	987	335	156

Facilitating English from Classes 1-4 : 7500 + are taking the advantage of this intervention.

#### Cultivating Reading Culture

Introduced DEAR (Drop Everything and Read) period on every first and third Saturdays for an hour; Library activities on every Second & fourth Saturdays.



Year 2020-21	22890 books
Year 2021-22	60780 books
Year 2022-23	110205 books



IT on Wheels : 2 Dedicative Van, 55 Laptops Empowering 2620 Students of 5-8 Std. In Gujarat

IT on wheel program is run to teach them basic emphasizes elementary school digital literacy. In early schooling is the first step to addressing access disparities in this evolving digital environment which is not feasible for rural students. Customize basic syllabus impede their development.

#### Day Celebration every Month : Summer Camp & Diwali Mela in Vacation

Every month Utthan sahayak celebrates day in which encourage students to

participate in co-curriculum Activity which create opportunity to learn and experience new things. Also planned 15 days Summer camp & 10 days Diwali mela during vacation. 2800+ students participated with more than 4000 handmade traditional products, 3500+ footfalls during exhibition cum sale. Diwali mela attracted 7363 students. That included 12 Activities, 28529 Total Expenses &, 37529 earn students. Sarpanch, SMC members, Mothers, and Parents all take part enthusiastically.

#### **Competitive exam Preparation**

Location	JNV	NMMS	PSE
Mundra	227	324	347
Nakhatrana	23	48	48

#### 500+ Mothers meet with 11000+ Mothers

Every month, on the Fourth Saturday, Utthan Sahayaks conduct Mothers meets. A child grows a most during the first few years of school, when both the mother and the teacher are crucial in developing their character and personality. Many of the kids are first-generation learners with uneducated parents; in these circumstances, Mother's Meet encourages mothers and teachers in working together to support the education of the child. Also, mothers get a sense of empowerment and value and regularly updates on school activities. Recreational activities during the meeting add an element of surprise and rejuvenation among the Mothers.



#### International School Library Month (ISLM)

ISLM (International School Library Month) was celebrated by 69 Utthan schools. And school from Russia joined with us in zoom to engage under the virtual connection around the world.

Students from Samaghogha School No.1 performed Garba, while students from Vandh school gave information about library activities. Bookmarks' & Digital bookmarks were distributed with partner schools. This is continuing, 3<sup>rd</sup> time Utthan schools participated in ISLM.

#### Signed MoU with 18 more Government Primary Schools at Mundra

#### Signed MoU with 8 Government High Schools : 8 Village 8 High Schools, 2 Adani Education Evening Center

To overcome challenges of High schools and improve the quality of education, Utthan appointed 2 Utthan sahayak at High schools. 1 for Science/Math's & 1 for English as most of the students facing problems in this subjects. Utthan organized a Parents Teachers Meeting at 8 schools in 8 villages, there were over 450 parents gathered.

After school, children get the opportunity to study at three levels at the Adani Education Evening Center. (AEEC) Remedialcoaching.



Project Title	Participation of Utthan School	Partner Schools	Partner Countries
Bookmark	51	63	08
Digital Bookmark	37	78	10
Virtual Connectio n Around the World	10	10	09
Total	98	151	27

#### Utthan's outreach strategies to Increase children's learning

- Project Utthan has been studied and selected as 'University Practice Connect' by Azim Premji University, Bengaluru.
- Project is in alignment with NIPUN Bharat (National Initiative for Proficiency in Reading with Understanding and Numeracy Bharat Program) & FLN (Foundational Literacy & Numeracy)
- ✓ Navneet e-Sense software updated in all schools.
- 100 hours capacity building programs for Utthan sahayak and school Teachers. specially focusing on Foundational Literacy and Numeracy. Utthan sahayak attend CBP (Capacity building program) once in every month.
- 100% participation in 100 days
   reading campaign.

- Google Map : All Utthan schools added in Google map. Utthan sahayak upload photos continuously. that's uploaded Photos got 200k+ views.
- ✓ Utthan sahayak create content for Reading, Writing & Numeracy.
- ✓ Utthan sahayak create 150 Worksheets on Yoga In the run-up to India's 75th Independence day celebrated across India's Azadi Ka Amrit Mahotsav. The tour covers 75 heritage, tourist and archaeological sites and landmark architectural sites across Gujarat.
- Utthan Sahayak, Hetalba Vaghela encouraged students from Mokha Primary School to write the story. Saptahik Phulwadi, Ahemdabad published the story written by student.
  - TLM, Sports, Music & Science kit distributed to create joyful


environment.

- ✓ Inter school competition organized to encourage physical activity & develop talent.
- ✓ Utthan sahayak encouraged & trained students in various competition organized by GoG.



## EDUCATION PROJECT

Adani Vidya Mandir, Bhadreshwar



EDUCATION: FREE AND COMPULSORY - vision of Adani Foundation to provide cost-free education, food, uniform, books to the children of economically challenged families of Mundra Bock. Adani Vidya Mandir, Bhadreshwar was established in June 2012, with aim of uplifting the communities through education. The school is equipped with excellent infrastructure and resources required for all-round development of the student. The child is given admission in class 1 and is molded to be an educated and a good human being by experienced and compassionate teachers. The school follows a curriculum designed by GSEB. **507 underprivileged students of Fisherman & Maldhari communities from 8 villages benefitted costfree education at the school** 

Teachers Day Celebration with facilitation of all teachers and awarded 5 best teachers in academics. District Education Officer Mr. Prajapati graced the occasion and motivated the staff.

# ADANI VIDYA MANDIR, BHADRESHWAR



milestone achievement of Adani Vidya Mandir Bhadreshwar Gujrat Board Standard 10<sup>th</sup> Examination Result is 100%.

- The grand celebration of the year 2022-23 at AVMB was Shri Gautam Adani sir's Birthday.
- Promoting the harmony across all communities, Special Assemblies are conducted on a regular basis where all the Festivals irrespective of the religion & following are fondly celebrated.
- Periodical assessments and evaluations are conducted for the students and their progress are informed to the parents frequently.



	Adani Vidya Mandi 2021-22 (10 <sup>1</sup>		
NO	GRADE	STUDENTS	
1	Above 80 %	3	
2	60-80%	18	
3	40-60%	10	
	TOTAL	31	
	Result	100%	
		1200	

# **PROJECT UDAAN**

Vision : To create a pool of inspired young mind Mission : To motivate young students to dream big





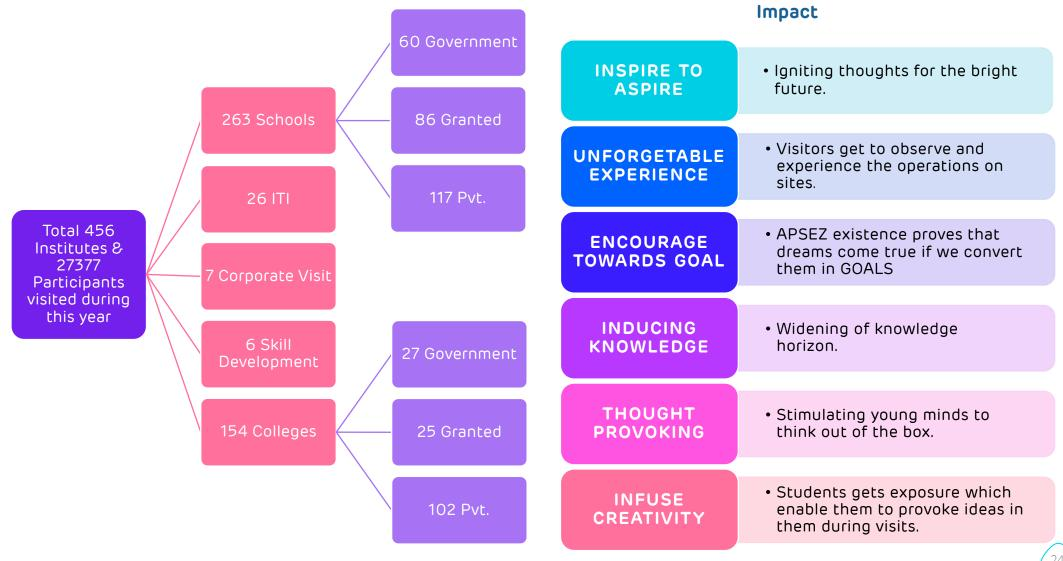
Udaan is a special project inspired by the life changing story of Mr. Gautam Adani. As a child, he had visited the Kandla port in Gujarat, and after looking at the expanse of the port, he dreamt of having his own port one day. The rest is history. Under this project exposure tours are organized where school students are given a chance to visit the Adani Group facilities such as Adani Port, Adani Power and Adani Wilmar refinery at Mundra to get an insight into the large-scale business operations and thus get inspired to dream big in life. The exercise stimulates the young minds to dream big and help them become entrepreneurs, innovators and achievers of tomorrow, and thus play an active role in the process of nation building

Adani Foundation, Udaan Project invited the members of self-finance School Association, Gujarat for an exposure visit. 90 participants were facilitated with extraordinary experience of Port, Power, Wilmar and Solar plants visit.

Under Project Udaan total revenue generation is Rs.218.77 lacs.

# **PROJECT UDAAN**

## **Dashboard** Sustainable project revenue generated





67

25

### The Pashudhan & Preventive Health care management

Program is a revolutionary initiative by Adani Foundation to provide support and aid to farmers in managing their cattle's health and nutrition needs. The program aims to bring about a positive change in the lives of farmers of Mundra ,who heavily rely on their livestock for income and sustenance.

One of the key components of the Pashudhan Program is providing fodder support to farmers, especially during periods of drought or crop failure. Adani Foundation provides good Quality of dry and green fodder which covered 14116 Cattle of 24 Villages / 3008 farmers. This Program help them to feed their cattle with good quality of fodder that meets all nutritional requirements which increase the productivity of livestock and improve their overall health. In turn, this has resulted in increased income for farmers and improved food security for families.

In addition to this, we also focuses on farmers training for effective cattle health management techniques and Vaccination Drive as prevention measures.





### Grass Land development

AF converted 205 acres of denuded village common pastureland (gauchar) into fertile and productive grassland in Zarpara and siracha village to transform into Fodder Sustain village with Community participation and responsibility for maintain and Monitoring.

Among that 18 Acre of Guchar land is fenced and sowed with Multispecies Green Fodder with Having Good nutritive value. More than 2250 Cattle will sustain with Improving quality and Quantity Of Milk.

Average 2450 cattle get benefitted by green fodder for 72 days –which increase 0.5 litre milk quantity of 50% cattle.

(1225 cattle x 0.5-liter milk quantity Increase x 40 INR per liter=Rs.1592000).

Apart that Open grazing Benefit save farmer cost to purchase Fodder .(2450 cattle x 7kg /Day X 72 Days = Rs. 37,04,400 (Rs. 3 per kg)

### This Intervention could save Rs.52,96,400.00

It would be highlighted as best Demonstration and replicate in the other villages as sustainable fodder development project.

### Individual Fodder Cultivation

Farmers were Aware ,Convince and trained to cultivate super Napier Grass- as on farm projects to reduce their Fodder Dependency and expense. its update Varity of grass and Can be harvested three time in year with Good growth and Nutritive Value. With that effort 192 farmers have Adopted and Cultivated Super NAPIER Grass in **190-acre area and produce 3800 Fodder Tonnes Yield annually, lead to save Approx. Rs.52 Lacs of farmers.** 

### Cattle health camp

Adani Foundation and Animal Husbandry department Veterinary Jointly organizing cattle health Awareness and vaccination programs in 24 Villages of our periphery villages. A cattle health camp typically involves a team of Government veterinary Doctor who provide check-ups and treatments for common ailments and remaining Medicines and Vaccine was provided by AF

Program is very effective to maintaining the optimal health of livestock and help to protect the cattle from deadly diseases such as Foot-and-Mouth Disease (FMD) and Clostridial infections. The vaccines used in these programs are specifically designed to provide long-lasting immunity against specific diseases, ensuring that the animals remain healthy even in harsh environmental conditions.

# Total 17299 cattle of 19 Villages had benefitted With different kind of medicines and vaccines.

Apart that 973 camels kharai camels were vaccinated with fitodas and Antisaras in the Phulai-Chhari Dhandh area of Nakhtrana taluka.



### Lumpy Disease Vaccination Drive.

An effective and Immediate step was taken to Mitigate lumpy Skin disease outbreak in the Kutch In co-ordination of District Animal Husbandry department through Vaccination and awareness drive at grass Root level. Total 40,000+ cattle were covered through therapeutic and ayurvedic treatment and Nutritive Cattle feed Support.

**Bovine brucellosis** is a chronic infectious disease of cattle that causes abortion, the birth of weak or dead calves, infertility and, as a consequence, reduced milk production. Cattle and buffaloes of all ages are susceptible, and infection can persist for many years.

This disease is also zoonotic (a disease that can be transmitted from animals to people

Hence to protect Cattles against Bovine Brucellosis AF Started Awareness and vaccination program with Kutch fodder fruit & Forest development trust (KFFT) in our 11 Villages.

### Under this project following activities were carried out,

Meeting with Gram Panchayat, Farmers and Livestock Owners

Development and Distribution of the Awareness Materials among the stakeholders

Mass Level awareness by pasting the poster and meetings with Village Gram Panchayat's

Primary Survey and Sample Collections i.e., Milk Ring Test, Blood Collection and testing

Brucella Vaccination and Ear Tagging etc. Brucellosis Control Project 2020 Cumulative Progress of various important

No	Name of Activity	2020-21	2021-22	2022-23	Total
	Awareness Meetings	19	23	18	60
2	Milk Ring Test	48	11	34	93
3	Blood Sample Collection	29	23	18	70
4	Vaccination	2132	2951	2970	8053
5	Family Covered (Direct)	287	379	484	1150
6	Total Benefited (in Direct) Families	1435	1895	2420	5750



### Promotion of Natural Farming

Natural farming is a method of agriculture that prioritizes soil health and sustainability Instead of relying on synthetic fertilizers and pesticides. one key aspect of natural farming is the use of cow-based preparation like Jivamrut, Gau Krupa Amrutam and wormy Compost Fertilizers.

Adani Foundation Promote Farmers to adopt Cow based farming with end to End Program from Awareness to Market Linkage. 1392 farmers benefitted by training from which 60% farmers chemical usage is reduced to half extent in 500 Acres approximately.

### Impact

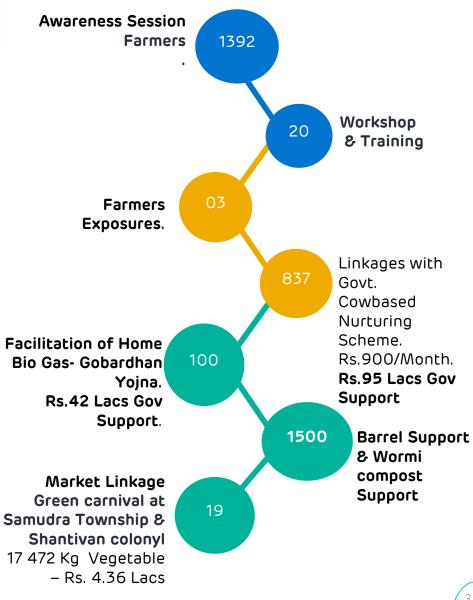
- I. Production Cost- 20% Reduced
- II. Chemical & pesticide exposure- 30 to 40% Reduced
- III. Premium product price-5% increase
- IV. Crop Yield & Taste Better taste and quality-





**Implementation Process of Projects** 

# SUSTAINABLE LIVELIHOOD DEVELOPMENT **Natural Farming**





### Prakrutik Sahkari Mandli

Formation of Shree Raj Shakti Prakrutik Kheti sahkari Mandali Limited Mangara and register Under Gujarat Cooperative Society act-1961 with 60 Members which is the First Organic Company of Registered across Kutch. AF Started an Initiatives **"Green carnival"** an initiatives to Provide Marketing Platform to farmers to sell Natural Farming Vegetable & Agri Produce at Shantivan and Samdudra town Ship ,Mundra on Weekly base.

We provides resources, and technical assistance to help farmers to market their products successfully.

### Farmer's Producer Organization

Kutch Kutch Kalpaturu Producer Entity (KKPC) was established in the year 2020 to address the interests of farmers, particularly to provide an entrance for outputs and inputs. The company was founded with 237 farmers KKPC served for Date Packaging box, Milk Supply to Colonies, NB 21 Off suits Supply, Vegetable Seed ,Mineral Mixtureand Cattle feed supply and plan to extend more service.

KKPC Current Year turnover is. Rs.28.89 lacs by started Different Kind of Initiatives



# SUSTAINABLE LIVELIHOOD -FISHERFOLK COMMUNITY



Access of Pre-primary education.to 3 Vashat – 125 Students

<b>91</b>	
Ę.	
1	

Transportation Facilities to Govt. & AVMB School- 33 Students



Free AVMB –School Education -147 Students



Book Support -43 High School Students



Scholarship Support -43 Students of SMJ School Luni

Coaching for 10<sup>th</sup> Exam OF 8<sup>th</sup> .9<sup>th</sup> Failed Students -28 Students Fisherfolk education has had a significant impact on communities to shaping individuals' lives By providing Access of quality education for Pre- primary to Higher Education. More than 500+ Fisherfolk children are getting Education

### Impact

I. Access Of Quality Education

- 2. Promoting Girl Child Education.
- 3. Increase Economic Productivity
- 4. Creating Employment Opportunity
- 5. Social Development & Networking

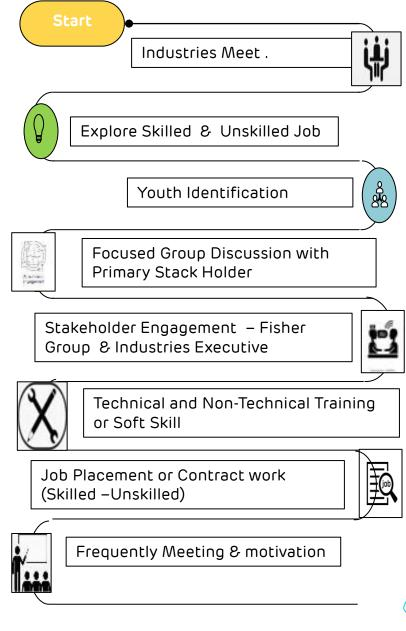
### Fisherfolk Livelihood -Industrial Collaboration

# SUSTAINABLE LIVELIHOOD DEVELOPMENT

- 194 fishermen and women are engaged through Contract adani Group Company on regular base.
- 23 Youth have been Placed in Different company after Completion of Technical training.

Total 217 Fisherfolk are Employed and earning on Monthly Base. Average Monthly Income Rs.14500/ Individual





### Fisherfolk Livelihood -Industrial Collaboration

# SUSTAINABLE LIVELIHOOD DEVELOPMENT

### Fisherfolk Livelihood

Mangrove plantation and Nursery development work has created a two facet impact by providing Livelihood to Fisherfolk during two months Fishing during Off season and developing 162 hector dense mangrove afforestation. **5200 Men days** work provide to **285 Fisherfolk** of Luni ,Sekhdiya and Bhadreshwar Villages in coordination with Horticulture Det.

Formed **Sagar Saheli SHG of** Navinal Fisherfolk Women and Linked With DRDA after completion of Stitching Training ,received first order of Rs.80,000 to prepare Cotton Bags. Total 12 Women are engaged and planning to expand with more Women and Order. Liaising with Fisheries department to Facilitate Fishermen welfare Scheme and Form Filling Process. Pagdiya Fisherfolk Kit, Boat Licence renewal, Boat Token Process.





Women are essential to the entire development process, whether in a single household, a village, a state, or a nation. Adani Foundation provides a platform for Community women to overcome the social barriers by becoming change - makers in their communities and societies while maintaining their traditions. Mundra has witnessed a significant shift in the development of women beneficiaries in various fields of occupation including such agriculture, self-employment, horticulture, and so on. The Adani Foundation has a strong emphasis on strengthening rural women and betterment through sustainable livelihood support, resulting to socioeconomic shits in the rural population.

Strategy & Process of **Empowering Women by** SHG Group Identification of target Group Mobilization and formation Capacity building & Training Saving & Credit Activity **Income generating Activities Connect with Government &** other organization Monitoring & Evaluation

Adani Foundation has been working towards empowering women through various programs and initiatives. Here is a brief overview of our work in women empowerment :

- ✓ Self Help Groups (SHGs) : We have established 82 self-help groups in various rural and urban areas to provide financial and social support to women. We provided training and capacity building workshops to members of these SHGs to help them develop incomegenerating activities and improve their livelihoods. Through this initiative, we have empowered over 850 women to become self-reliant with Savings of Rs. 30.42 Lacs
- ✓ Training & Skill Development : We conducted skill development programs for women in various fields such as tailoring, handicrafts, and food processing. These training programs helped women develop their skills and start their own businesses. We have trained over 320 women in various skills, and many of them have started their own businesses.
- ✓ Women's Health : We organized several health camps and awareness programs for women, with a special focus on menstrual Hygine. These programs aimed to educate women about their health and empower them to make informed decisions. We provided health services to over 1150 women through these camps.
- Assistance in Job & Government scheme : We empower 256 women by help them to seek Job, they all earn average 9288/- Monthly. Also Gave awareness about government scheme which directly benefit to woman & helped them in the process to apply.
- Advocacy and Awareness : We conduct awareness campaigns and advocacy programs to promote gender equality and women's rights. We aim to challenge the social norms and cultural practices that prevent women from achieving their full potential.

1. 56+ women by Gram Bharati Platform

2. 102 + Menstrual Hygiene workshops

3. 12+ Advocacy and Domestic violence sessions

4. 82 SHG - Saving & Credit Activity

5. 220 + Job Placement









38

SHG Name	Our Intervention	No. of Woman	Get Order from	Order of	Total Order (lac)	Grambharati (lac)	Till today Turnover
Jyot Saheli Swa Sahay Juth	Collaboration with RSETI & trained woman by Rural Self Employment Training institute	10	Mundra Navratri Celebration	Moti work, Bead work neckless as well as Panjo	0.42	0.75	1.17
Saheli Swa Sahay Juth	Help them for tender process	10	Jilla Mahila ane Bal Adhikari Kutch,Bhuj	Sanitary Pad	1.20	0.00	2.50
Tejashvi Saheli Swa Sahay juth	Help them to increase variety in stitching related work, Wall Hangings, folder bag, Uniform	15	AVMB – Bhadreshwar	Uniform, Folder bag,Jatt bag	9.12	1.10	20.25
Food Sister Saheli group	Help them to start the Canteen at Rangoli Gate	10	APSEZ + Rangoli Driver Shed	Food	3.00	0.00	3.50
Shradhha Saheli	Tender from ATMA + Various ordered of Food + Snacks provided to various Balvadi	10	ATMA, Adani Public school & Balavadi	Lunch + snacks	8.63	0.20	15.00
Meghadhanush Saheli	organized an exhibition of Eco- friendly Ganpati	11	Utthan Project	Mud frames	1.39	0.60	12.00
Radhe Saheli Swa Sahay Juth	Exhibition cum sale & Inspire them to participate in Grambharti	16	Gram bharati order	various type of Dhadaki	0.40	0.20	2.00
Sonal Saheli Groups	Training them for Making Phynial & Washing Powder	10	Port & Wilmar	Sale washing powder	3.60	0.00	12.00
Karimbhai Mansuri	Namda Craft				1.80	0.00	9.80
Over All Corporate	Marketing & Gift packing Training	35	corporate order	Various order from all SHG	9.76		9.76
Total	-	127	- 81	-	39.32	2.85	87.98 39

Training, Awareness programs, Exhibition and Certificate courses can play a critical role in the development of women by providing them with the skills, knowledge, and resources they need to succeed in their personal and professional lives. Adani foundation is providing that opportunity to rural women by exposure. This initiative more than
500 woman trained in subject like
how to run business, Personal
hygiene, Woman rights, social
media marketing etc.
30 Women got the Artisan card
though the RSETI (Rural self
Employment Training Institutes)
Adani foundation celebrated
International women's by

82

motivating 150 Woman from different 82 SHG's. Current year theme was **Digital ALL : Innovation** & technology for gender equality.

Access to quality healthcare is a fundamental right of every individual

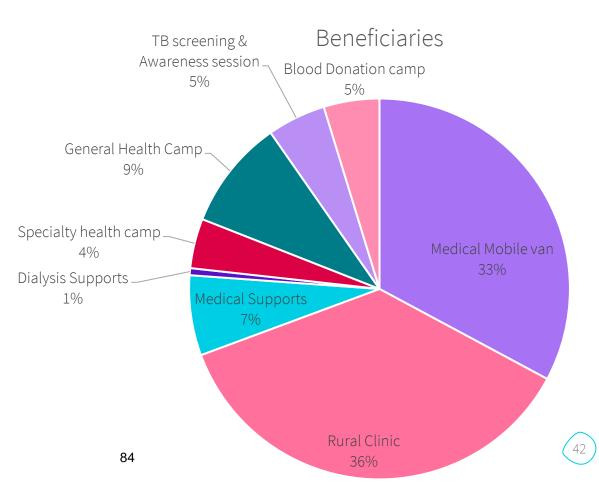
Health plays a crucial role in transforming people's lives.We all realized importance of health after facing challenging situation during Pendamic. Access to quality health care gives a fair chance to lead healthy, productive lives. Healthy people can utilize opportunities available to them.



Sr. No.	Project	Beneficiaries	
1	Medical Mobile van	11879	32 village
2	Rural Clinic	13209	9 village
3	Medical Supports	2460	63 village
4	Dialysis Supports	216	63 village
5	Specialty health camp	1527	
6	General Health Camp	3379	
7	TB screening & Awareness session	1795	
8	Blood Donation camp	1710	
	Total	36175	

### "Healthy mind remain in healthy body which create health community to make healthy Nation."

Adani Foundation is relentlessly working to Provide access of quality health facilities at Doorstep level to create health Society for healthy nation development through various kind of health Projects



### Rural Clinic & Mobile Health Care unit

Adani Foundation focuses on ensuring good health for batter contribution to growth and progress. During this panic situation health is the basic need for development of community. Their objective is to live healthier lives by promoting healthcare seeking behavior.

Mobile Health Care Units and Rural Clinic Services are deployed with the objective of providing basic healthcare facilities to remote rural areas as well as poor peoples. The service is being executed by Adani foundation is to reduce travel time, hardships and expenses.

The mobile health care unit cover 25 villages and 07 fishermen settlements. Around 90 types of general life saving medicines are available in these units. This service become boon for women, elderly and children as the service is availed at their doorstep.

Rural Dispensaries are established where there is a gap in the healthcare services. The Adani Foundation operates Rural Dispensaries in 6 villages of Mundra block, O2 villages of Anjar block and 1 clinics in Mandvi Block. Mobile dispensary and rural clinics provide health services with token charge of 20/- rupees per patient daily by a doctor and a volunteer.

During this year total 11879 beneficiaries were benefitted by Mobile van and total 13209 beneficiaries were benefitted benefits by Rural clinics where female ratio is 65%.





### **Medical Support Detail**

Adani Foundation provides primary health care and financial assistance to needy poor people for ailments such as kidney related problems, paralysis, cancerous and tumor surgeries, neurological and heart problems, blood pressure, diabetes etc.

Partial Medical Support had been given to 2000+ beneficiaries of Mundra, Mandvi and Anjar Block at Adani hospital, Mundra. where as in the Critical cases after stable them we refer them to GKGH, BHUJ for further treatment.

### **Dialysis Support**

The drinking water of Mundra contains high TDS (Total Dissolved Solids). Hence, the proportion of patients with urinary stones and kidney failure is more. Patients suffering from kidney-related diseases require regular dialysis which is costly and adds to the financial burden of the family.

Hence, the Foundation has undertaken a programme to providing dialysis treatment to help the extremely needy patients to live a healthy life. During this year, 4 patients were supported for regular dialysis (twice a week) with partial support.

### NCD Awareness and Prevention

MHCU and Rural Clinic Doctors are working parallelly for creating awareness and prevention measures for Non Communicable diseases, Awareness sessions scheduled in 8 High Schools and 2 community places. More than 110+ patients were supported and counselled for Hypertension and Diabetes. Due to early intervention their life span increased and quality of life became better

### Machhimar Shudhh Jal Yojana

To reduce water born disease and women drudgery to get water, Potable water is provided to the fishermen communities at different vasahat through water tanker since 9 years. Coordination done with Gujrat Water Infrastructure Limited For Juna Bandar, Kutadi Bandar, Veera Bandar and Ghavar Bandar. Adani foundation is supporting to 3 fisherfolk settlements.



# COMMUNITY INFRASTRUCTURE DEVELOPMENT

The Adani Foundation's Community Infrastructure Development (CID) program is the keystone initiative focus on improving infrastructure facilities of rural and urban area with proper designing and implementation to built robust infrastructure, This project impacted Thousand of life toward health care, education, agriculture, water and sanitation and other basic facilities for sustainable rural development



# COMMUNITY INFRASTRUCTURE DEVELOPMENT



Construction & Development, Repairing & Maintenance and Support Work covered during the year

46



Construction & Development, Repairing & Maintenance and Support Work covered during the year

# CRC MUNDRA

### **Community Resource Center**

Community resource Center is the bridge between Government Schemes and real Beneficiaries. It is situated at Adani Field Office, Baroi with the motive to be **Single window point solution (Online Application & Documentation) to Facilitate Government Schemes leveraged to needy and Eligible people.** 



Key Achievements of Community Resource Center Monthly Base

	Government Scheme Facilitation					
Sr. No	Gove Scheme	Gov. Support Rs/Month.	Total Beneficieries	Total Amount/ year		
1	Widow Pension	1250	641	18496350		
2	Bal seva Ayog	2000	49	2254000		
3	Divyang pension	1000	19	323000		
4	Divang Bus pass	300	439			
5	Niradhar Pension	750	126	2808750		
6	Palak Mata Pita	3000	5	516000		
	Total		840	2,43,98,100		

# CRC MUNDRA

### Widow Pension Yojna

Objective of this Yojana is to provide Financial support Rs.1250/Month to widow to made Them Financial independent. Parallelly, we are conducting Motivation Session with them to raise their Value and Positivity to create healthy family Environment.

Till The date Total 641 Widow have been Linked with Government Widow pension Scheme.

### Monthly Pension and other allied Scheme

Under This Program disabled Person are supported with Monthly Pension @ Rs.1000 As well allied facilities like Bus pass, Railway pass to made them Self sustain and Confident.

Till the date total 458 Divayang are linked with Different Government Scheme.

### Bal Sakha Yojna

Aim Of the Yojna is to Provide Financial support Rs.2000/Month for Education Purpose to below 18 year Students who lost their Parents due to Life threatening Disease Including Covid.

Total 49 Students are getting benefit of the scheme.

### Palak Mata Pita Yojna:-

Motive of this scheme is to promote parents who is taking care and Nurture the child who is Below 18 year and lost their parents.@ Rs.3000/Month. Total 5 children are being supported under the scheme.

### **Niradhar Pension Scheme**

Under this Scheme Financial Assistance 750/Month is provide to Senior citizen who don't have Surviving Children (Son) or Below 21 year son.

Till The date 126 senior Citizen availing schematic benefit.







स्वारणाः यो जीमां कृष्ट न प्राप्त न्यां कृष्टी पर सी व्या संस्थानी र अने कर 3 मेरी गुरु स्वार प्राप्तनीयने सामित्र प्राप्त 3 र राज्यते ज्यांत स्वारणां स्वार 3

ર, વાલ્યતીએ ખોટી માહિતી અન્યો પ્રધાન મેળવેલ હતે તો મુક્લાવેલ છે. ભેંચલી કારવામાં અન્યો

# **CRC MUNDRA**

### Key Achievements of Community Resource Center One time

Some Glimpse of Cow Nutrition Support scheme Biogas Under Gobardhan scheme



Sr. No	Gove Scheme one Time	Gov. Support	Total Beneficiaries	Total Amount/Year
1	Covid Support One Time	50000	12	6,00,000
2	Vahali Dikri @ 18 Year	110000	113	1,24,30,000
3	Divayang Sadhan Sahay one time	5000	176	8,80,000
4	Manrega (NB21)	22000	32	7,04,000
5	Pagadiya Sadhan Sahay Yojana	9000	9	81,000
6	Gau Dattak Yojana	10800	857	92,55,600
7	Gobardhan Yojana	42000	100	42,00,000
8	Fishermen Shram Yogi Yojna		163	
			1487	2,81,50,600







50

# ADANI SKILL DEVELOPMENT CENTRE

### Mundra

Courses	Female	Male	Total	Revenue Generated
Pedicurist and Manicurist	68	0	68	68000
Beauty Therapist	18	0	18	36000
Self Employed Tailor	31	0	31	38850
Assistant Electrician	0	50	50	188800
Bar Bender and Steel Fixer	0	29	29	0
Meson General	0	29	29	0
Domestic Data Entry Operator	47	11	58	239000
Junior Crane Operator	0	23	23	642000
Interview Skills	14	18	32	0
Mudwork	71	0	71	61600
Solar PV Manufacturing Technician	0	25	25	109500
Basic Functional English	562	670	1232	707300
Digital Literacy	391	461	852	454290
Total	1202	1316	2518	2545340

### Bhuj

Courses	Female	Male	Total	Revenue Generated
Interview Skills	21	9	30	0
General Duty Assistant	45	8	53	3,09,734
Disaster Management	0	2	2	4000
Basic Functional English	1077	352	1429	8,57,400
Beauty Therapist	2	0	2	4000
Assistant Beauty Therapist	1	0	1	1500
Self Employed Tailor	8	0	8	8000
Digital Literacy	231	270	501	3,00,400
Domestic Data Entry Operator	0			4,720
Non Domain Employability Skills	21	11	32	0
Diet & Nutrition	02	00	02	9440
GST with Tally	16	01	17	98000
Understanding Operating System	21	7	28	0
Entrepreneurship	23	7	30	20,800
Financial Literacy	51	1	52	3600
Total	1519	669	2188	16,21,594
93				

Total Centre Admissions FY 22 - 23

# ADANI SKILL DEVELOPMENT CENTRE BHUJ

### Soft Launching of Self-Employed Tailor – Outreach Batch at Meghpar

Soft Launched Self-Employed Tailor Batch at Meghpar (Out-reach). Total 25 candidates are enrolled.

# Soft Launch of Entrepreneurship Development Program

Soft Launch of Entrepreneurship Development Program Training at Centre under CED with 30 candidates.

### Soft Launch of General Duty Assistant Batch

Soft launched General Duty Assistant Batch with 30 candidates under DDU-GKY scheme as per instruction by GLPC.

### Soft Launch of FL Training under Special Project

Launching Special Project Jointly with KMVS NGO for FSW (Female Sex Worker) Financial Literacy training Inaugurated on 22-07-2022 Total 46 women participant









# ADANI SKILL **DEVELOPMENT CENTRE** MUNDRA

### Mud Work Training- Outreach Batch at Samundra township

Total 45 candidates are enrolled.

### Soft Launch of Data Entry Operator Batch

Soft launched Data Entry Operator Batch with 50 candidates under Thermax Foundation Tie-up

### Soft Launch of Solar Panel Manufacturing **Technician Training** of Solar Panel Manufacturing Technician Training at Bhuj, ITI with 25 candidates.

### Soft Launch of DL Training under DEO Project Soft Launch of DL Training at AVMB School with 61 Students

Tie Ups with (Thermax Foundation, Empazer, Navin Group and DEO Kutch @ Rs.24.25 lacs.







# ADANI SKILL DEVELOPMENT CENTRE MUNDRA

### **DEO Project**

MOU with Kachchh District Education Office. In this MOU ASDC has provided training of Digital Literacy and Basic Functional English in Kachchh District Schools. As per MOU Kachchh District Education Office has provided 4000 candidates to us for training (Adani Skill Development Centre). Funding from Thermax, CFS and DEO made it possible

Courses	Total Students Trained
Basic Functional English	2659
Digital Literacy	1341
Total	4000







# Dignity of Work Force Programe - EVP

India's National TB Elimination Programme (NTEP) aims to meet the ambitious goal, announced by the Honorable Prime Minister Shri. Narendra Modi, of ending the TB epidemic by 2025, five years ahead of the UN Sustainable Development Goals (SDG) of 2030. In response to this call, the Government of India and USAID jointly launched the Corporate TB pledge (CTP), in April 2019 to galvanized corporate support to end TB.

To continue the momentum and efforts, the USAIDsupported iDEFEAT TB project, which is working towards institutional strengthening to accelerate actions for Tuberculosis (TB) and drug resistant TB (DR-TB) in India; was launched as USAID/India's flagship TB project. The project works in collaboration with the Central TB Division (CTD), Ministry of Health and Family Welfare (Mo HFW) of the Government of India across a network of diagnostic, treatment, and program management institutions.

Growth Goodness adani Corporate TB Pledge Ports and Eliminating Tuberculosis from our Workplace Logistics - Our Journey thus far ..... "जून जून को जुगाना है, टीबी को भगाना है" ..... Contractor 92% Completed 8% Employee 62% Completed 38% Total no No of Trainers: covered: 89 8000 No of No of sessions days 200+ 144

# Dignity of Work Force Programe - EVP

The CTP secretariat, hosted at The Union under the iDEFEAT TB project, provides technical assistance to government and corporates to adapt, implement TB interventions, and guide corporate resources for TB and DR-TB care.

Early diagnostics and treatment initiation are key to saving lives and minimizing disease transmission. In 2019, India reached a milestone of 24 lakh notified cases in India, an increase of 12% compared with 2018. Even then, an estimated 5.4 lakh were 'missing' across India, a serious drawback to our TB elimination efforts as what is not measured is unlikely to be improved. Diagnostic delays are also prevalent in India, with studies indicating that these can be attributed to patients as well as health systems.

Adani foundation with APSEZ, APML, AWL and MSPVL HR department in coordination of FOKIA has launched cluster based screening program to eliminate TB in labors under Dignity of workforce program. Adani Ports and SEZ Limited has completed screening with 8000+ work force.

USAID/India team including Director – Health Office has visited Adani Foundation CSR Activities related to community health. He visited Adani Hospital, GKGH Hospital and related activities.



# Dignity of Work Force Programe - EVP

...

Central TB Division | #TBMuk... 
@TbDivision

3

TB-Free Workplace models were showcased in Multisectoral Corporate Engagement towards TB elimination in India conference. @Adaniports through @AdaniFoundation covered a population of over 8000 people comprising employees, family members & contractual workers at Mundra port.





adani linit

Our institutional policy for TB creates a culture of support and inclusion

for colleagues with TB.

adani tara

Transmission of T2 diminishes rapidly once

effective treatment is initiated,

## Health Camp for workforce and Green Carinal Celebration



It is true that we cannot achieve our goal of development unless and until we support to bring up the lives of this community. Basic needs of this work force need to be considered. In labour Vasahats they were not getting even the facility of pure drinking water, proper living condition, sanitation which Adani Foundation has addressed one by one within last years five years span.

With the objective to build up trust and transparency in labour community, union Labours and Smooth business operations, Adani Foundation had organized 45+ labour camps for 2000+ workforce beneficiaries in coordination with Adani Wilmar Limited 18 Green carnivals
17472 Kg Fruits and Vegetable
436000 INR

Started the great initiative from world Soil Day -Biggest Employee volunteering program of Adani Ports and SEZ Limited with more than 56 employees as supporter of event organizer and 225 employees with family as a supporter of Farmers n SHGs.

Children used to enjoyed Games and Dance ! Lucky Draw surprise gift was organic ghee.. HR department, IT department and Admin department has supported a lot and will support every fortnight for this sale every sunday

100

## ADANI KANDLA BULK TERMINAL PVT LTD - TUNA

#### Water at Fisherfolk settlement

Potable water (18 KL per Day) Distribution to Vira and Dhavlvaro Bandar through Water tanker Regularly which improve Hygiene and Health standard and reduce Women drudgery ,Cost and Time to get water by Linkages through AKBTPL and GWIL daily bases.

#### **Fodder Support**

Support of Dry & Green Fodder to Tuna and Rampar Village Gaushala Cattles during Scarcity which impacted on Cattle health and Milk Productivity ultimately Farmers Income as well. Total 643825 Kg green Fodder Supported for 900 Cattles of Tuna & Rampar.

#### **Tree** – Plantation

Total 200 Tree was planted and ensure responsibility for watering and caring. This initiative involved Community and School students and sensitized to plant more trees and nurture. After our plantation, Gram Panchayat also planted 55 Neem trees in same premises.



## ADANI KANDLA BULK TERMINAL PVT LTD - TUNA

#### School Renovation work Rampar

More than 800 students are studying in Rampar near Tuna port. School did great coordination to approve 3 new rooms from Sarv Shiksha Abhiyan. Other part was required renovation which was taken care by Adani Foundation. Due to this Total 6 Rooms are now in full utilization.

#### CC Road Wandi

Wandi is 1 km away from Adani Kandla Bulk Terminal Port Limited and 100 % Population of Fisherfolk. 1 Km Drainage line is done by WASMO – CC road request received in year 2021. Adani Foundation guided for CC road work after drainage work.

#### Common Gathering Flooring work, Tuna

Tuna Village is 2 Kms away from AKBTPL. In Tuna Village, community gathering shed was constructed from MLA Grant. Flooring work was not included in the same, which was taken up by Adani Foundation. Shed is well utilized in SHG meetings, Farmer meetings and Gram Sabha







## ADANI GREEN ENERGY LTD -ABDASA

Adani Solar Plant Bitta is under Adani Green Energy Limited. Adani Foundation is doing regular support of JCB during monsoon or any accident cases as and when required.

Apart from it Celebrated Chairperson's Birthday by distribution of school bags to the children taking admission in class 1 along with necessary books and Education Material. Which includes Bitta School, Nani Dhufi School and Moti Dhufi School.

Deputy Collector of Abdasa taluka place, called for a meeting to all major industries of taluka area. Agenda of the meeting is to develop 7no's "Amrut Sarovar" in Abdasa taluka area under government proposal at every district level.

As per the proposed identified locations by Deputy collector, one of the location he has asked to develop by Adani Power Limited. He has proposed, "Amrut Sarovar" is developed nearby our plant area with amount Rs 20 lacs as per pond size All such proposed "Amrut Sarovar" are new only, not to develop available old pond in nearby area.





Ratanbhai Keshavbhai Gadhavi is a farmer of Moti Khakhar. On 17th May 2022, he purchased NB Super Grass Stalk to cultivate it in 1 acre of his land. After maintaining, nurturing and hard work the grass thrived lush green with a tremendous height that's when he performed his first mowing of it.

Ratanbhai had to feed fodder to his 35 cattle regularly. While interacting, we came to know that he used to require 16kg of dry grass during summer and winter at an estimated cost of ₹1,60,000 but after planting NB Super Grass, he has saved 80-90,000rs which is approximately 50-55%. Apart from this, Ratan bhai also mentioned that during this period, he usually had a demand for 2 to 3 farm trucks of fodder which he used to order from the market but after cultivation of NB Super, not a single farm truck loaded with fodder is demanded from him.

Moreover, due to the cultivation of NB Super Grass fuel and fare expenses on farm trucks have nearly come to end. Also, Ratan bhai has already mowed the grass twice and 3rd mowing is going on having the height of grass 12-14 ft.

Lastly, Ratan bhai stated that his cattle relishes and is habituated with NB Super Grass more than any distinct fodder.



#### Amrutaben desired to ask God for one thing, a new pushcart! -

Jiluben is an elderly woman with physical limitations and a terrible economic state. She's been widowed for thirty years. Jiluben's son is 50 years old, unmarried, and almost face continuously ill. while her daughter Amrutaben is divorced (she got married 20 years ago). Jiluben, who is 70 years old only has her daughter Amrutaben is working. Amrutaben used to use her old pushcart, but it was heavy and too old for her to carry around everywhere, plus she didn't have enough money to buy a new one. Amrutaben only desired to ask God for one thing, a new pushcart! because everything else she could take care of on her own despite such bad situation.

An employee of the Adani foundation has spoken with Sarpanch Hawaben about the work being done by the Foundation on support of people with disabilities. As soon as she informed & requested that to make visit at Jiluben house. Their pushcart needs were discussed by representative from the visited, verified all the necessary paperwork, and spoke with Jiluben and her family about government programs for widows and people with disabilities. And a week later the entire process was completed, and the new pushcart was provided to them. She is now able to work promptly and help their family in overcoming this difficulty.



Hiruben Karsan Tharu lives with her parents in Nani Bhujpur village. She fell very ill when she was three years old. After treatment, she recovered, but her both legs were affected by the paralysis in both legs. At such a young age, she started coping up with her disability Adani Foundation provided platform to women of Nani Bhujpur village by providing them with Sewing Machine and enrolling her in sewing machine training. Moreover, she was provided with Wheelchair and Calipers to help Hiruben move comfortably and attend class regularly.

Presently, she earns Rs. 5,000 to Rs. 6,000 a month from stitching work which is much appreciated and admired by her neighbors and relative.



#### Empowered Women, empowered nation!

India is a land of culture and traditions. These traditions are kept alive in rural locations. One such tradition is gifting daughter during her marriage for her happy married life. Sonalben too received a cow from her maternal family during her wedding. This was given with a purpose of livelihood generation at the time of crises. For sonalben, this gift was priceless, she decided to utilize income received from one cow to buy more cows. She continued to sell milk, buttermilk, Ghee, and other cow-based products and retain income to buy more cows. Gradually she increased her livestock to 66 cows which provides 165 liters of milk per month. Within 7 years of her marriage her livestock increased from 1 cow to 66 cows.

Looking at her zeal and passion towards animal husbandry, Adani Foundation provided her with Biogas kit so that she can save cooking fuel cost and fertilizer cost as waste slurry from biogas acts as a natural fertilizer.

Recently, On Kisan Divas she was felicitated by Adani Foundation for doing exceptional work in Animal Husbandry. She has now become a guide for all those women who wish to make living out of limited means.



"Agriculture is our wisest pursuit, because it will in the end contribute most to read wealth, good morals, and happiness." – Thomas Jefferson

It is said that one can do everything if he or she has direction and clarity towards the goal. Geetaben, a loving wife, responsible mother of 3 daughters and a son and an amazing farmer has always supported her husband in his farming occupation. Her life took a transformational turn when her husband passed away in 2018 due to severe heart attack leaving all responsibilities on her shoulder. Of course, she was working on farm keeping shoulder to shoulder with her husband before he passed away but managing farming single handedly was a tough business for her. Moreover, raising 4 daughters and a son for a widow is a somber task too. It took couple of months for her to hold herself up for the sake of her children and to make her husband's dream true. Her husband Late, Bharat Bhai Jethva hold recognition to be a first farmer in Mundra district who has initiated to cultivate Kamalam (Dragon fruit) in his farm. He had a dream to cultivate best of organic Kamalam and sell his organic fruit to a larger market. He was on cloud nine when his first harvested kamalam blossomed beautifully. But unfortunately, his heart attack pushed him to changed realm. It was her determination to continue his husband's dream and take kamalam cultivation to the next level.

As Geetaben started inclining towards chemical-free farming, she started getting higher value for her crops resulting more income. With foundation's support and guidance, she understood which crops/vegetable to sow for high returns.

Jethva family holds 4 acres of land and Geetaben took charge of cultivating seasonal fruits and vegetables in that farm. Being a female farmer, the use of chemical-based farming impacted her health a bit but still she used to cope up with daily chores until she had an encounter with Adani Foundation in her village Mangra. Team members Mavji Baraiya, SLD Head and Kalyan Gadhavi, Community Mobiliser from Adani Foundation organized Natural Farming training at Mangra village of Mundra district. All farmers of Mangra village participated in that training. she also attended the training in which she got insights of all techniques of natural farming and proposed support from Adani Foundation. She approached foundation team and expressed her willingness to learn more on natural farming techniques for crops, vegetables, and fruits. Before that Jethva family used to cultivate only Kamalam organically but after the intervention and continuous trainings by foundation, she decided to turn her complete farming through natural techniques by gradually taking baby steps toward this new endeavor.

Looking at her zeal and dedication for 0 chemical farming, Foundation provided her with Biogas Kit, Drip Irrigation system, Development of Vermicompost and Jivaamrut. Presently she has 6 to 7 livestock. With the installation of biogas, the slurry produced by biogas digesters makes excellent fertilizer when applied to farms. Moreover, Geetaben learnt how to make Jivaamrut from Adani Foundation's natural farming trainings, which she then applied to her farm where she noticed significant improvements, including a reduction in nutrient deficiencies, an increase in crop size without the use of chemical fertilizers and the presence of lush green, healthy crops. In addition, the Adani foundation brought knowledge of vermicompost to her farm, which she says has already made a big difference in the soil's fertility. Also, setup of drip irrigation system was done in order to save water, nutrients loss, and to provide the water direct to the soil root zone of the plant.

Prosperity knocked her door, and she provided best education to her children. Her daughters completed Engineering and Son is presently studying in Anand Agriculture University. On asking him about his future, Hariom (Son of Geetaben) shares "My father is recognized as first farmer of Kamalam in Kutch and my mother is epitome of strength and a proud farmer. My mother has achieved lot dignity and respect in our society since she received foundation's guidance for practicing natural farming and I will follow her footsteps in same direction by establishing natural farming agriculture business to provide best quality crops to the society." Geetaben continues to strive excellence in learning farming training regularly and become a promoter of same to encourage other farmers to adopt Natural Farming for better cultivation and higher returns.



At Ratadia Ganesh wala village in Mundra taluka, Rabari Megha Vanka lives with 60 percent of his legs divyang.

Meghabhai was working in a garment shop in Mundra two years ago. Bhabhi Ben used to help in running the house by making several pedas. Meghabhai lost his job during Corona time. Then Meghabhai started selling pedas in nearby villages. With the help of Adani Foundation, he was given small help for home based industry and also helped him in the process for obtaining medical certificate and bus pass. Now, Meghabhai with the help of his wife Pabi Ben started home industry 'Pena Home Udyog' and made it as the main means of livelihood. They sell 300 kilos of pedas every month. On an average they earns 18000/- per month.

When the bus pass will come he can save more money by traveling by bus for orders from Gandhidham, Bhuj, Mandvi and nearby areas.



#### Only a teacher can turn the disability into a talent ! - Mundra

Challenges are what make life interesting. Overcoming them is what makes life meaningful". Halepotra sadiya studying in class 4 of Dhrub primary school is the SEN - special education needed .she is not able to see clearly through her eyes that is having the problem of vision by birth, she underwent 4 operations but have a great IQ level which never stopped her from learning new things. sadiya's parents never stopped her coming to school. she had a problem in basic maths ,gujarati reading and writing but within an year she worked continuously during her free time and now is able to read write and perform basic calculation. Her favourite hobby is learning new things, colouring and listening new rhymes from YouTube. she can now stand up in morning assembly and give her introduction in English . "only a teacher can turn the disability into a talent through hard work and self confidence". Her dream is to become a teacher.



Health care service is to save the lives !

Mohammad Sadik Turk, 16, of Dhrub arrived in critical condition because of pain in the area of his kidneys. The condition was treated as an intestinal problem by doctors. The specialists tried their best to treat him & offering variety of medications. Support him for his routine dialysis for six to eight months while paying attention to his condition. He no longer needs dialysis after complete therapy, but he still needs to regularly administer injections three times every month.

Many young children pass away each year from insufficient medical care and inability to pay for necessary treatments. As long as there is only one source of income for the family and everyone depends on him, it is hard to provide costs for those who are living below the poverty line. Although India has more than 50,000 patients who receive long term dialysis, it has only a thousand kidney specialists in the entire country. Furthermore, treatment can be expensive. In situation like this Foundation pays for the child's injections in light of his financial situation and wishes him a quick recovery and a long and healthy life. The main goal of the Adani Foundation's community health care service is to save the lives of children like Sadik.



**World water day** was celebrated on 22<sup>nd</sup> March in coordination by Adanl Foundation at Bhuj.

Program was designed on District level awareness on participatory ground water management on the theme of accelerating the change to solve the water and sanitation crises with exhibition of water saving tool, equipment and IEC material.

On this Occasion Mr Dilip Rana (collector Kutch) was the chief guest and guiding force. He emphasized on RRWHS with assurance to provide 50% Support from government to developed single village as model drinking water sustain village with having 100% RRWHS facilities.

Shri Dobariya Sir administrative officer of Atal Bhujal Yojana and Mr.Nimish Padke Director - Fokia also shared about sustainable management of fresh water sources for future generation. Mr.Mahendra Gadhvi ( Pramukh, Jilla panchayat) also shared his views. More than 200 farmers + Women and Sarpanch of Mundra.



**Project Pragati** :- Success of completion of Project Pragati 1<sup>st</sup> batch was celebrated on 29th April at Adani House, Mundra in esteemed presence of Mr Vikram Tandon, Chief Human Resource Officer, Adani Group, Shri Vasant Gadhavi ,Executive Director, Adani Foundation and Mr Rakshit Shah, Executive Director, APSEZ. Other dignitaries who graced the occasion were Mr AnilKumar Kalaga, , Mr. Charles Douglas, CEO, Mundra and Tuna Ports, Jatin Trivedi, COO, Adani Skill Development Centre and all HR and Department heads of APSEZ, Power, Solar and Wilmar.

The event celebrated by distributing skill training certificate to 52 fisherfolk students, who were trained under Mason and Assistant Electrician job roles under Adani Saksham. All training along with their community leaders shared heartwarming testimonials and expressed emotion of gratitude towards Adani Foundation for providing them skill training opportunities.



Adani Foundation ,Mundra celebrated **World Earth Day on 22nd April** 2022 by distributing 'HomeBio-Gas Kits' to 100 farmers Program intense is to gather 'धरती पुत्रो' who share similar mindset and have determined to use Home Bio-Gas to witness social, economical and environmental impact.

Program was graced by Rakshit Shah, Executive Director, APSEZ along with below mentioned esteemed Guests.

1.Manojbhai Solanki, Trustee, Shree Ram krushna Trust,

#### KUKMA

- 2. Prof. Mrugesh Trivedi, Scientist, Kutch University
- 3. Kalpesh Maheshwari, Project Officer, Atma, Bhuj
- 4. Dr. U.N Tank, KVK, Mundra
- 5.Ms. Riddhi Patel, Officer, kutch
- 6. Shaileshbhai Vyas, Satvik Sanstha, Kutch
- 7. Shantilal Patel, Officer, Mundra



Adani Foundation Mundra has celebrated the **International Disability day on 3<sup>rd</sup> Dec** since 2011 with lots of enthusiasm and Zeal in coordination with District Social Welfare office by planning various support to divyang people.

Current year in line of the international Disable day Theme "Transformative solutions for inclusive development: the role of innovation in fueling an accessible and equitable world." Adani Foundation has organized "Divyang Job Fair" in coordination with 11 SEZ Industries at Mundra on 2nd December 2022. More than 50 Divyang had applied for interview out of them 06 were selected For Job.

Apart that Divayand Aid and equipment (Limb,Chair was Supported In the Esteem Presence of Respected Rakshit sir-EDM, APSEZ, Mundra.



World Environment Day was celebrated on 5<sup>th</sup> June in association with Ayi Shree Vishrimata Seva Trust and Gram Panchayat, Moti Bhujpur at Vishri mata Templae and pledged to plant 51000 for which Gram Panchayat will take responsibility to nurture trees throughout this year.

program was organized at Vishrimata mandir with tree planation activity on this occasion Shree P T Prajapati - Sub Divisional Magistrate remain present and address Public to Nurture environment for Future.



Adani foundation Mundra has celebrated **International women day** on 8<sup>tH</sup> march at different location of Mundra and Bhuj in coordination with District Animal health department and Sarhad Dairy the day was celebrated at Mundra with Appreciation of best 10 cattle owner women of Mundra who did remarkable work with Sarhad dairy. On this Occasion Dr Thakkar (DAHO) and Dr Lalani ( cheif Sarhad dairy) appreciated efforts of Adani foundation in animal vaccination and Animal health care in Mundra. More than 210 cattle owner women remained present.

District Level celebration was done at Bhuj GKGH with Lunching OF Punya sloka book (Stories of 37 empowered women), A Book Written By Adani foundation employee Mrs. Purvi Goswami on The successful women of Kutch. More than 300 Women had participated.



National Farmer day on 22 dec with Honoring Women Farmers.



Animal Husbandry Awareness Program



International wet land ay Celebration Through Poster presentation Competition



Teacher Day & Youth Day Celebration



No Tobacco day celebrated by creating awareness to take preventive measures for workforce



International Yoga Day celebration in coordination with sub divisional Magistrate Mundra.



International coastal Day celebration at Mandavi with Cleanliness Drive



Adani foundation and Agri Department jointly organized district level workshop on Natural Farming Practice with Gram Seval



The International Mangrove Day for the Conservation of the Mangrove Ecosystem is celebrated

## AWARDS

#### ASSOCHAM AWARD FOR HEALTH CARE

Adani Foundation's Community Health project received runner-up position in 'Best CSR excellence award in Healthcare' Associated Chamber of Commerce and Industry of India (ASSOCHAM) in Award ceremony organized at Delhi on 12th October 2022. Community Health project has participated in the grand event to accept the Award on behalf of Adani Foundation, Mundra site.

The award was presented by Chief Guest - Ms Roli Singh, Additional Secretary & Mission Director (NHM), Ministry of Health and Family Welfare, Govt. of India and Dr. Upasana Arora, Co-Chairperson, ASSOCHAM Healthcare Council and Chairperson, Yashoda Super Specialty Hospital.



## Awards and Recognition



Adani Foundation participated in QCFI awards on 4<sup>th</sup> Feb 2023.

Presented Women Empowerment initiatives and received Diamond award for exemplary work done by Adani Foundation for empowering rural women.



our services were appreciated by representative of Ministry of Health Government India, WHO, Union and more than 52 corporate companies present in the National conference on Multisectoral corporate engagement towards TB elimination.

## Awards and Recognition



વિષય - કચ્છ વિદ્યારમાં ગૌલોયમાં કેલ્લોલ લાખી સ્ક્રીમ દીકીલ સંગય વિદ્યમાં અને આપવા તરકોવી પ્લોણ ઉપલા સકાર પડી

ચારા વર્ષે કચ્છ પ્રાયતમાં ગોવામાં પાછીઓમાં કાર્યો સીન (પ્રિંત નામને) વિગ્રામી ખૂબ મેટા પ્રમાણમાં દેશથી કરતે. આ વિત્ર પ્રાયતમાં પ્રથમ વાયત જ જોવા માદેશ કેઇ પ્રમુપ્તાદીમાં અના વિવે પછી વંડ-પૂર્વકા તેમજ ભાની ભાગદી પગ્ર જોવા મહેદ રહી લાખી સીન કીલીઝમે વાધવાર-પ્રથમ દેવ દોવ દોવ તેમાં વિદ્યંત્રણ માટે ભારત મળ્યાત્વીની પેટ્યાઇઝરી મુજય હત્વ-મંત્ર સ્વીકરવા એ મુખ્ય અને અનિ વ્યવાયલ ઉપાય છે. જે અને સ્વાનિક કટાવીથી હેટલીન ઉપાયત્વ વ્યવસ્થ વ્યવસ કે તેનું.

ધ્ય બાયતો આપતી માંગવાનાં થી ગામજીમાંદ અવેવાનો સંઘર્ક કરી અનેથી દેશિક્રેનિક જાણ દરતાં તેઓ કાર તરાત જ મરાવોગાની ધ્યાપ્તી માંગ્યો અનું કંચ લગવામાં કંચ કથા પર 2000 ડીઝ Gasters વેલ્સીન સ્લીકરણ સાટે ઉપલબ્ધ કંચવેલ હતું જેનો તામુલ કંચલવે કાળવાથી કરી રચીકરણ કેરવામાં બાવેલ છે.

ભાગે દેગ વિસ્તાલન મહેતાલ પ્રયત્નેમાં આપના તરકથી અપવિત્ર આ વિષ્ણા મહાવેલની પ્રાત્સના પશુપતને આ દીસ સાથે રહેત કરવા માટે પુત્ર માટે મહેલ છે. માલ પુત્ર-પુલાઇ સરવાયમાં પુસ્લામાં ઉદ્યાપ્તી કેસલ રહેલા વૈદ્યાપાલને તરીત રલીકરવાને પ્રતાવે વિવધિત કરી કાર.ઉદય છે અને કાલ દેશન ચેક પાલ પ્રેટલા સમજારી પુરલ્લમાં ઉઠ તમાં કે એક્સીવ કેસ નોયલેસ નથી,

ાં માં આવેલા પ્રદેશ પર આવેલા બેને પ્રચ્લાવના અનેલાએ કારણીતીય આપના તરાવતે અપક્રોસ અનુપ્રક્ત સ્વચ્લેત્ર માં તે પણપાલના મામાં, પુલ્લા પંચાયત-કાર્ય અનેથિ અપ્સને કારણપૂર્વક પ્રભાવ માનું પૂર કપ્પ પ્રાવસ્થનો પ્લાયમાં આવેલનો આવેલાં પારે આપના તરાવવે આગ્યો પ્રાથમાં પણ પર પ્રચ્લે અનેવાર માન્યું કોઈ તેવી પ્લંચલ થાઉ પુષ્ટામનાઓ અને અનેલિંતને પાંચ પૂ.

HS11 (Pr-128)



Received appreciation letter from District Animal Welfare Departent for commendable work for Cattles affected by Lumpy Virus



Jyoti ben tank received Awaard from Vice Precident in Amazing Indians Awards who is member of Prakrutik Sahkari Mandali supported by Adani Foundation.

## Support to children lost their parents in Morbi bridge collapsed incidence



Adani Foundation supported 25 Lacs each for 20 children who lost their single/both the parents. Adani foundation was honored by IAS G T Pandya Collector and District magistrate of Morbi district for helping children who lost their parents in Morbi bridge accident. One step forward towards growth with goodness...

Children residing at Morbi, Kutch, Ahmedabad, Rajkot and Dwarka who lost their single or both parents in Morbi Julta Bridge collapse incidence received support of 25 lacs each from Adani Foundation.

Representatives from Adani Foundation, Karsanbhai and Jagrutiben visited above districts to check on the affected children and also met with SBI bank officials, collectors regarding disbursal of amount. 10 Children received amount in their respective bank accounts. For others, work is under process.



## Capacity Building Training





Adani foundation team visited Lakhond and Chandrani plant of sarhad Dairy. These three plant out of which two plant milk processing and packing and another plant cattle feed plant were Mr.Nilesh Jalankar, General Manager provided information about how cooperatives work in the field and about their supply chain management.




Adani Foundation team attended Capacity Building Training Program on 3<sup>rd</sup> and 4<sup>th</sup> of October on Adani Competency building and mapping. The training session was conducted by expert trainer Mr Kamal Dabbawala. Two days sessions were filled with theory sessions, Activity based learning and discussion-based learning.

## Awards and Recognition











124

इतिसमद्र वि

## **Beneficiaries List**

Sr. No	Program	Direct	Indirect	Remarks
1	Education	3505	14020	UT than Mundra
2	AVMB-Vidhya mandir	568	2840	AVMB -Students
3	Community Health-Mundra	35832	141130	Rural clinic, MHCU,Health camp, AHMUPL
5	AHMUPL	42455	127365	OPD & IPD Patients
6	SLD-Women	1359	6795	SHG Group & Individual Income Generation
7	SLD-Agri & Animal Husbandry	7718	30768	Fooder,Home biogas, Farmers training, Cow based farming -20,Cattle camp Etc.
8	SLD -Fisherfolk	5957	4476	Education, Mangrove, Potable -Water and Livelihood
9	CRC-Gov Schemes	1106	5530	Government Schemes
10	CID	11767	47054	Fishermen Amenities & Other Rural Infra Work
11	Nakhtrana	1209	4836	UT than
12	AKBTPL,Tuna	10071	16373	Rural clinic, MHCU,Health camp, Drinking Water,Fooder Support, Infra Work
13	Bite	2500		Pond deepening Dhrubhi and Bita
15	ASDC,Bhuj	2188	10940	soft skill and DL .GDA & Online Training
16	ASDC,Mundra	2518	32590	Technical & Non-Tech DL .GDA Training
17	Uddan	27377		Students
	Total	156130	444417	

## Financial overview – Adani Foundation Mundrta Executive Summary – Budget Utiliaztion FY 2022-23

Sr No	Particulars	Approved Bud	lget F.Y. 2022	Utilization 2022-23	% of utilization	
		CAPEX	OPEX	Total	2022-25	
Α	General Management and Administration	1.80	92.35	94.15	98.45	104.56%
В	Education	0.40	141.93	142.33	124.36	87.37%
С	Community Health	-	294.97	294.97	242.16	82.10%
D	Sustainable Livelihood Development	-	466.40	466.40	359.85	77.15%
E	Community Infrastructure Development	-	219.51	219.51	133.88	60.99%
F	EDM Recommended Projects	-	100.00	100.00	98.83	98.83%
	Total AF CSR Budget :	2.20	1,315.16	1,317.36	1,057.53	80.28%
[I]	Adani Vidya Mandir-Bhadreshwar	6.88	255.44	262.32	221.76	84.54%
[11]	Project Udaan-Mundra	-	314.74	314.74	248.20	78.86%
	TOTAL Budget with AVMB & UDAAN F.Y. 2022-23 :	9.08	1,885.34	1,894.42	1,527.49	80.63%



માહીય.ર સમુદાવના બાલકોને

איייוואלגא איא אא



અલ્લ લગ્નરિયાલયર્ટ ભાગ્લોને સોલરક્ષિયના ચેઠનુ વિતરણ હાશી ગામે

ઇમ્પેઝર લોજિસ્ટિક, અદ્યણી પોર્ટ, કર્યો હતો, વડાલાના દિવ્યાંગ નવીન ગ્રૂપ, જે.એન. કે. ઈન્ડિયા, લપાભાઈ રખારીએ રડી શિપિંગ, વાઈબલ, હેફ કેટલ, ફાઉન્ડેશનના પ્રયાસો બિરદાવ્યા

HUM HEREN NOT

New Receive Elevel time drives and

All the sky

મુન્દ્રા સેઝમાં રોજગારીની તક આપીને

અદાણી કોર્પોરેટ હાઉસમાં ગામડાની કળાને ઉજાગર કરતું 'ગ્રામ ભારતી' ૨૨નું પ્રદર્શન

મહિલા શક્તિની આત્મનિર્ભરતાને સલામ! : ગામીણ ભારતની કળાને ગ્લોબલ બનાવવાનો પ્રચાસ





નતી, પરંત "અમારી મહેતોને સન્માન સાથે બહેનોના બનવાના **WYMA** આ તક મળીતે ગૌરવની વાત છે. ઈરાદાઓને સલામ કરી અમો તવે આનાથી વધુ સારી ગુણવત્તા MALIBIT હતા, ત્રીદિવસીય પ્રદર્શનમાં અને આકર્ષક ચીજવસ્તઓ બનાવીને. ગ્રાનકોની જરૂરિયાતો સંતોષવાનો પ્રયાસ કંપનીના કર્મચારીઓએભારે સંખ્યામાં લાભ લઈ ગ્રામજનોની કળાને વખાશી કરીશં.''આત્મવિશ્વાસથી જુવાની હતી મંદ્રાના સ્વસહાય કપાયાના શ્રદ્ધા સહેલી ગ્રૂપના પ્રશાભાએ મહિલાઓએ માત્ર બે દિવસમાં ૧.૫૦ જણાવે છે કે "ગૌતમ અદાલી સાહેબે.

મતારાષ્ટ્ર મધ્યપ્રદેશ કમતસામ આત્મનિર્ભર ભાગ લીધો જેમાં મુંદ્રાના સ્વસહાય મહિલા જુથોની હસ્તકળાએ વિશેષ આ કર્ષશ જમાવ્યું હતું.આ પ્રસંગે અદાણી જુથના ચેરમેન ગોતમભાઈ અદાણી દારામંદ્રાની કપઉદ્યમંત્રીલ બહેનોની સફળ વાર્તાઓ પરાવતાં પુસ્તક "પ્રગ્રતિ"નું લોકાર્પણ કરવામાં

દિવ્યાંગોને પગભર કરવાનો પ્રયાસ અદાણી ફાઉન્ડેશને વિશ્વ દિવ્યાંગ દિવસની કરી અનોખી ઉજવણી Messel Og

કચ્છમાં દિલ્લાંગો માટે છેલ્લા છ વર્ષથી કાર્યરત અદાશી કાઉન્ડેશન કારા વિચ દિલ્યાંગ દિવસ નિમિત્તે મન્દા સ્પેશિયલ ઇકોનોમિક ઝોનમાં રોજગારીની તક આપીને દિવ્યાંગોને પગભર થવાનો સ્તત્ય પ્રયાસ કરાયો હતો, આ માટે કચ્છના 29 જેટલા ગામોમાંથી 53 જેટલા દિવ્યાંગોનો સંપર્ક કરી તેમની અરજીઓ મંગાવવામાં આવી હતી

ુપ્રતાપથર દરામાં દિવ વંધેરેલ દિનની ટેવલકી દ્વાંને બિલિપ સર્વકાવેનું આવેલન કારામાં ભાગું હતું. ભારત કેલ. કેલવોનો મહિતી અથવામાં આવી હતી. 1, જૂથ ચર્ચા, ચિત્ર સ્પર્ધા અને કેમ્પ યોજાયા સર્વે આ ગામના સાથે આવેલા સાથે આવેલા સાથે આવેલા છે. જેમાં 41 નોકરીવાંછઓએ અરજી st ad.

સ્પેશિયલ ઈકોનોમી ઝોનની serve autoritization within solars and again



#### અદાણી ફાઉન્ડેશન. આત્મા અને ખેતીવાડી વિભાગ દ્વારા પ્રાકૃતિક ખેતી માટે તાલીમ આંતરરાષ્ટ્રીય મિલેટ વર્ષ-૨૦૨ ૩ને સસંગત કાર્યક્રમનું સફળ આયોજન

અદીવાદી અધિકારી કે. બી. અજેવાએ જવાળ્યું હતું કે. ''દેશમાં પ્રાકૃતિક અતીને ખુલ પ્રેસ્ટાહન મળી રહ્યું છે. આદે તથક જીજાવમાં ખેડૂનો પ્રાકૃતિક અતીને સમજ્ય તો તેનો ભાગ થયા થયા etal concelling the bare concelling to ઓઝવિકા કાર્યક્રમના ચ ચાલજગાઈ ચાર્ડચાને કાકલિ see on threat small ath-kn-r તાન વર્ડ નોલા લખતે મહત્વની વાલે?. દેશ આ સારીના અપૂત પ્રધાનઘરની ઉજયલી કરી સ્વય છે

includence and

પ્રતાશિવાઈ ગાળી , અને પ્રિયોગમાં દ

and any table on upper it

เหล่าไหนที่

MACHINESS.

40.m6 . 464].

mine Damared without MI.

મોતાલ, નટુભા મોતાલ ભુજપુર મોટીમાં સરવવ ભીષજીભાઇ નિજાન

ઉપસરપંચ માર્લકમાઈ ગઢવી,

ale ale " (LSD) e a estreut auf, accuse accie instant and - este and confect while eye atm.

wan, weddin wan, syw

ા રામાચાર

satural athebasis, satural soil team water of the second states જિલ્લો અનેવાય વાયત્રિક પૈકીઓની દિવસો સુર ખાઉ પ્રાઈકિ પૈકીઓની વાયતિ કાર્યસ્થ મંદ્રસંઘે સ્પર નથી સંદર 200% પ્રાઈક પૈકી નથી વધુના વધુ પંડુતાં સાફીસ્થ પંતીથી મસ્ટલ્લ પ્રાઈક્તિ છે અને કોર્ફને પ્રાપ્ત ક્લાન



CONTRACTOR OF A CONTRACTOR OF sprangent on the section of high-raft over 414423 man a fillen a state of a state of a state of the state of the 

teres and some field field and an and the second

COMPANY AND AND A REAL PARTY

સર્વે સંતુ નિરામયા, સર્વે ભદ્રાણી પચયન્તુ

અદાણી ફાઉ. દ્વારા સ્ત્રીરોગ નિદાન કેમ્પમાં ૩૦૦

જેટલી બહેનોને નિઃશુલ્ક નિદાન અને સારવાર

યુક્સ-પ્રચ્ય પ્રદેશ હોયશિયન, સ્વરંગ પ્રચિત્ર, ગાય કે રાખતના હારા આપતા આદેવ્ય દેવ્યલી

deer embers against teal and and and wolf-

વડલી દાઉચેલન સુંદર, બાળદીય, થીટિંગ, બોબના, નિયમિત દીવે, આઉલ્પની, પ્રાથમિક ક્રમદાયના થોલે સુ

અને આટલી છાતો. જનદલા ચોલો,કાંદના ચોલો જેવા સેવા ગામીલા સમયાવનો ગામચાનરે નિવાન ચવાળો

differences and fills from the latter states from about the should be

ડેએ, ઓદિલ -ચંદરાના સેવા અને સરાયોગથી અનેકલ અગલમાં આવેલો, જાતતા સરાયે જાય છે. નાની

લંગુકન ઉપક્રમ મુંદરા લક્ષ્યનાપૂર્વક લખગીરે થયા જ્યારે આર્થિક દીતે નબથા અને નજથી બીમારીમાં નજીવા

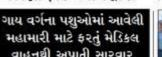
ઈ. એચ. કી. અને છે. માંગ્રી,મુંદર, અને મળાર દર્દીનોને નજીવા દરે મદલી અચે કરે અને કર માંગવે

કચ્છની ગ્રામીણ મહિલાઓમાં 'પેડ વુમન' માસિક અંગે જાગૃતિ ફેલાવી રહી છે

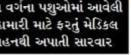
ગી ગોલ ગી. બોમાં બી ગોરા તાલુવાનો કુલ ૨૦ ગામોથા તો સ્પીટલમ ગામવાર દરમ્યાન જરૂરી આ રોગ્ય ગાંધની



અદાવી કાઈ-દેશન તથા પશુપાલન વિભાગના સંયુક્ત ઉપક્રમે કાર્યક્રમે : આ ગામના સંયુક્ત કે આ ગામના સંયુક્ત છે. આ ગામના સંયુક્ત છે. આ ગામના સંયુક્ત છે. આ ગામના સંયુક્ત છે. આ ગામના સંયુ આ ગામના સંયુક્ત સંયુક્ત સંયુક્ત સંયુક્ત સંયુક્ત સંયુક્ત સંયુક્ત છે. આ ગામના સંયુક્ત સંયુક્ત સંયુક્ત સંયુક્ત સંય



acau al guslulas mim તાલુકા પંચાયતઘ ઉપપ્રમુખલી અનગ્યાઈ કે, ગઢધી, ચોરી ખાખા ગામના થાય શાધવારી મહેન્દ્રસિંહ wire, al wateriau wire, al monthike wire, alterational વટવી, ઓસમાનમાઈ માધા, ધલુ રસખાનું ભુજુદ્વના છે. તરેશભાઈ પ્રેશ અને દીખ તથા સતવારી સંગય કરણ પાસમારા, ક્રમ્યટાટ અને મંગાય



વાહનથી અપાતી સારવાર

या नवत्रा कर्न नवविषयता makes any taxas in the dam aften men plat છે. દિવસ મળવાને થયુક ઉદ્યોગ કેલે છે કંકલક્લાલક મહિલ લપર ગામે મુંદરા તાલુકા વિકાસ તૈયકારીઓવિજ્ઞભાઈ આવ fine per -rev-a includ die રેવેલીના હાલે સફખ્યાત કરવામાં





contraction destinations માં આવ્યો છે. વધુ વ દાગ મેં કર AND ALL STREAM intrin to Condered Reaso

ESTE - MU US MORE HUGHEN UND HUGH સરકાર દારા માર્કેટિંગ માટે હસ્તકલા મેળામાં સ્થાન અપાતા વેચાણને ટેકો મળ્યો : સરકારી હોસ્ટેલો દારા ખરીદી કરાતાં મહિલાઓનું મનોબળ વધ્યું

(કચ્છ આવૃત્તિ) ગુજરાદ રાગાચાર 3



antean beatrourys's althe works a whate man and us, and વેલો કાલે વ્યક્ષ વિકારીને વેલેલ્ટી

પચારી દવામાં મને દવામોનો

હારો વર્દને પોનાના મહાપુત્ર

પ્રાપ્યતને અગ્રાગમાં માટે કાપીટન તે

used as an and



મચ્છરના પોરા અને પોરા ભક્ષક માછલીનું નિદર્શન

વિશ્વ મેલેરિયા દિનની ઉજવણીએ

સપૂર્ણ સારવાર પર ભાર મૂકાયાં

સવે દેશ-વિદેશમાં ALMER પચરાઈ છે.ગ્રામીલભારતનીકળાવૈચિક કલક પર ખ્યાતિ પામે તેવા ઉમદા અમદાવાદ સ્થિત અદાવી હાઉસ ખાતે ગ્રામ ભારતી પ્રદર્શન યોજાયં. આ અદ્યણી કાઉન્ડેશન સાથે તામિલનાડ, વગેરે રાજ્યોની મહિલાઓ જુયોએ

અલીમાં નામળી ભૂમિકા, તેલુ પાર્થિક અને આધિક પહસ્ય નથા પહુંસિક બેસે તા માટે તે એવે વિજ્ઞત માહિતી આ પીળી સંવર્ષન માટે હો સેન 260 હેતથી. કોપેરિટ 5505 કાર્યક્રમમાં જો ડાયેલાં છત્તીય ગઢ,

પ્રોક્સારિક આંતના આ પ્રસંગ આ અદાણી ફાઉન્ડેશન દારા ''લમ્પી સ્કીન ડીસીઝ'' થી બચાવવા સારવાર ચાલુ કરાઇ

> અને કેવાભાવી કુવાનોએ ખૂબ ભાગમાં દાવવી હતી. આ સમગ્ર દીવ અને દેવસાંગી પશુપાલાંને તીમનથી ઘમ લેવા અને intelligi na ravitel score el arab

ખાવજાની ગઉર છે.જે માટેની કર

tetiell achildre will

fracted provides and writeway

wint it.

अदानी फाउंडेशन ने उमरपाड़ा तालुका के चोखवाड़ा गांव में मुफ्त स्वास्थ्य शिविर का आयोजन किया अद्दाशी अपना आम लारतीमां प्रदर्शित धर्र અદાણી ગ્રુપના ગ્રામ ભારતીમાં પ્રદર્શિત થઈ



જાળી કે સંસાહ પ્રક્રાર્થક પ્રચાર જ્યું તેમાં સે સો દેવસ કેસ્પાલના પ્રચને પ્રત્યે પ્રચાર દ્વારે જોવા સ્ટ્રેસ પ્રચાર પ્રચાર પ્રચાર પ્રચાર પ્રચાર પ્રચાર પ્રચાર પ્રચાર પ્રચાર છે. તેમાં સમ્પત્ર અને પટાઓ પૂછા બિને સે પીછી અને આપી મુખ્યા અને પછલેલા એક આપીતે સે કુલ ઉપય ને આ પીજાબીક ગ્રાંગર તે છે. આ ગામ છે. આ તે કુલ કે ગોન્ટર તે આ ગામ સાથે કુલ્યા માંગર તે છે. આ ગામ સાથે સુવાર માંગ ગોન્ટ स्था में प्रशासक में माल कर कर मात है। बोर में अफ्रिको बाहत तेवे साहित का उनके में अपरित कर लिया जेवव के नवा है। उन्हें कर भी देन अले देनजियेग्या। आगं सा आगां हे में अपर दिवाई बातूब आवे कहाती. की पहाती स्वयु अनुस्त के प्रोक्षणणुं पत्र। इस स्वयस्त विक्रि से गां में गई के प्रेयुने गंध में बात कि की के इसन के लिंग को का स्वय के लिंग नहीं को का स्वय के लिंग के स्वय का स स्वय प्राय का स्वय का स

> लकितज epaper.loktej.com 12 Nov 2022 - Pere 2

अदाणी फाउंडेशन दहेज द्वारा वागरा तहसील के १४ स्कूलों में परियोजना उत्थान के तहत दीपावली मेले का आयोजन



છત્રછાયા ગુમાવનારા ૨૦ બાળકને પાંચ કરોડની સહાય



ID ONL MURICH ONDER, VIL માં ભાગમાં એક પ્રયોસના આગાવ ચારચી જિલ્લા સમાહતોને સક્રાવ્યપત્ર સુપણત કહેતા થી. એસ. ગાળવ warell and-ber ante all privation upture privat provident and



आयोजन किया। इस केंद्र में, परिक्रम के कह दि शुल्क भारण, आदाने प्याइटेशन को तमरपाड़ গ্রাকুন্দা রিন্দুম্বোগ संवाददाता सुर के दिस्तर अस्पताल के एनं अन्य तमीनों को लिभित तेनों के खोतलाइ के असपान के सत्ता भटने पारंदेशन. n पुरस रुप्रसम्म सिवित का जिसमें ३८८ मरीजे को नेत्र लाभ मिला। इस बैंज के बाद राज है।

## કચ્છની ૫૯ શાળાઓમાં 'ઇકો ફેન્ડલી' રક્ષાબંધનની ઉજવણી

📕 અદાણી ફાઇન્ડેશન પ્રકલ્પ ઉત્થાન પ્રોજેક્ટઅંતર્ગત વિવિધ દિવસોનો કરવામાં આવતી અનોખી સીતે ઉજવણી

કમ્છ આજરત દ સુજ આરત સરેવારોનો દેશ છે. તેમ લનેક તહેવારીની ઉજવલી પાવ છે. આપણે ધાર્મિકા શામાજિક અને રાષ્ટ્રીય તહેવારો ઉજવીએ છે. માં સ્વાબંધન એ બાઈ બહેનનો મંત્ર સહાવનો સહેવારે માનવામાં વાવે છે. અકારી કાઇ-દેશન હારા માંચીએક શિક્ષણમાં ચાલમાં છેલ્લાન ઉપસોનો અનેખી રીતે ઉપયક્ષી કેલાન માળાઓમાં 'ઇકો કેન્ડલી' લાબંધનની ઉજવણી સરવાનું

જવાબદાવી છે. તે મહબ teremication or Studie 2 rate or





ALCONE RAPH HAVE

alatel evel of the

bare conclumn we assure

ખરાવળ તોને જીલાકુરને પ્રભ મે

most end-by both

we can' fama any up

હેલ્થકેર સમિટમાં અદાણી ફાઉન્ડેશનને પ્રતિષ્ઠિત એવોર્ડ એનાયત કરવામાં આવ્યો



mblored de vel Sider, devisité recent avent. Fonder de la recent fonder al de la velocité de velocité recent de પ્લારો ગયાથી સે પાયની માં કરેલા. એક સ્વત્ય તાલુ જ પ્રાયુદ્ધ વિચાલ છે. beite im affen under febre eine mit mit beite in fee R. mail De



અહીંની સંસ્કૃતિથી વાકેફ થયા ता.नी ६७ शाणाना छात्रोनो વર્ચઅલ સંવાદ યોજાયો ભુષ્ઠ, તા. ૧ : ઉત્પાન પ્રોજેક્ટ એ અદાવાી કાઉન્ડેશન દારા ૩૧ ગામની ૬૯ સરકારી પ્રાથમિક સામામાં ૨૦૧૮થી શ્વર્યરત છે. એક ઉત્પાન સહાયકની નિયલૂક થકી

રશિયાના વિદ્યાર્થીઓ કચ્છ અને પ્રેક્ષેક્ટ સંતર્ગત મુંદરા-માંગ્રી

વિચાર્થાઓને દેગ્યુલર કરવા એકથી ચાર પોરલમાં અંગ્રેજી शीभववाना भुभ्य सम्य आवे વિવિધ ખોતિક સુવિધાઓ સાથે યુંદરા અને માંડવી તા.ની શાળાના છાવોના રક્ષિયાના વિદ્યાર્થીઓ બાળકના સવીથી વિકાસ માટે સાથે વર્શ્વગ્રંથલ સવાદની તસવીર.

વિવિધ પ્રવૃત્તિ કરાય છે. બાળકના વિકાસમાં ભળતરનો સાપે પ્રાથમિક શાળાને ૧૦ દેશના ૭૮ એકઠીવીદી તેમજ શાળાની વિવિધ અનુભવ થકી બાળકમાં શાળા પાર્ટનર શાળા તરીકે મળી લાયબ્રેરેનું માળવું સુંદર રીતે રજૂ સમજરા વિક્રસે તે આવશ્યક છે છે હતી કરાયું હતું, તે જ પ્રમાણે અહીંથી



## અદાણી ફાઉન્ડેશન દ્વારા ઉમરપાડાના ખેડૂતોને જેવિક જંગી ખેતી અંગેના વિવિધ વર્દ્વાઓએ ખેતી વિષયક

ખેતી- ટપક સિંચાઈ ખેતી અંગે ગામ ખાતે મોજાઇ હતી. અદાણી જાણસારી અપાઈ



ભુજ - શુક્રવાર, તા. ૦૬-

અને કંપાસ ચોક્સ આપી

અભિવાદિત કરાવા હતા. તેમના

માર્ગદર્શક વિષ્ણાને પશ

પ્રોત્સાહિત કરવામાં આવ્યા હતા.

ખાર્થ વૈક્ષાનિંકો, તેમના માર્ગદર્શકો, તાલુક્ષ સીઆર.સી.

મેમ્બર્સ, બી.બાર.સી. સમીર

મુંદરા તાલુકાની શાળાના

અદાશી શઉન્તેમનના સતકારથી યુંદરાના બી.આર.સી. ભવનમાં માંજાયેલા તાલુકા વિજ્ઞાનમંથામાં કૃતિ વિદાયતા અગ્રણીઓ મહેલાનો.

KRESE

## મુદરા તાલુકા કક્ષાના વિજ્ઞાનમળામા પ૧ શાળાના છાત્રે કરાવ્યા પ્રતિભાના દશેન પરિવતન અને નાવિત્ય, વર્તમાન આવ્યા હતા. ભાગ લીધેલા બધા

ભુષ, તા. ધ : માગલ અવનવુ શીખે, અજમાવસ કરે, નાવિન્ય ડાચ એતિહાસિકવિક્ષસ જ બાલ વૈજ્ઞાનિક્ષેને પશ નવું તોંગ્યા ખોળી બતાવે અંતથા ગણિત જેવા વિષયોનાં પ્રોત્સાહન રૂપે પ્રમાણાપગ, પેટ હેતુસર નાના-મોટા આયોજન થતા રહે એ આવશ્યક છે. એ

અદાશી કાઉન્ડેશનના સંદ્રયોગ સંદર્ભ મુંદરા તાલુક્ષ લોક એટલે થકી કરાય આયોજન કે બી.આ ર.સી. કથાના વિક્રાન મેળાનું આવોજન પ્રભ ૧૦૨ વિદ્યાર્થીએ કૃતિ ૨૪ કરી હાઈસ્કુલના પ્રાંગસમાં કરવામાં

આવ્યું હતું. આ MARK-1 સમાવેશ કરવામાં આવ્યો હતો. આ મેળામાં પગ શાળાના ચંદારાસા તેમજ તેમની ટીમ. જી.અંસ.આર.ટી.સી. ગાંધીનગર અને સમટ કોલેજ ભૂજના ૧૦૨ વિશ્વાર્થીઓએ ભાગ લીધો ટીપી.ઈ.ઓ. ઉમેશ દુવાલી, માર્ગદાન તેટળ કરવામાં આવ્યું તતો જેમાં સી.આર.સી.કલાએ ડી.પી.ઈ.ઓ. જર્મતીલાલ

## દહેજ, અદાણી ફોઉન્ડેશન દારા વાગરા તાલકુાની ૧૪ શાળામાં પ્રોજેક્ટ ઉત્થાન અંતર્ગત દિવાળી મેળો યોજાયો

#### ન્યાવરસંન.સુરત,

અડાલી કોઇન્ડેશનના પોજેક્ટ ઉત્પાન અંતર્ગત દિવાળી વેળાનું આવી જન વાગરા તાલુકાની ૧૪ શાળામાં વેકેશન પ્રવૃતિના ભાગરૂપે થયું હતું. શાળા ઊપાતા જ વેકેશનમાં સિખેલી વાસઓનં પ્રદર્શન તાલુકાની વધીગામ, લુવરા, અર્વેચર, કરેજ કન્યા અને કમાર શાળા, જોલવા, સવા, રહિવાદ, કોદિવાદ, વેગથી અને લ્લાદરાની માથમિક શાળામાં પોજાપું હતું. પાવમિક શાળામાં બાળકોની શોખવાની મુગભૂત



લગતાને સુધારવા ૧૪ ક્રીપે હતો, વેકેશનમાં ચાકોલો, ભાષકોએ સારી ૨કમ ભેગી કાળાઓના ૧૨ ગામોમાં આ પ્રવૃત્તિના છેલ્લા દિવસે શાળામાં કરી હતી. વાલીઓ કહેતા હતા ૧૦ દિવસીય દિવાળી દિવાગી મેળા સ્વટ્યે બધા કે આ રીતે આગઠોમાં ઘટના રજાઓમાં પ્રવૃત્તિ કવામાં આવી સગઢ ખુલ્લો મુકલામાં આવ્યો. સરકારો નું સિંગન શાય છે. આ પોયલાય થી ડના કુલ હતો. ગામના બાગક જવનના મૂલ્યો શીખે ૧, ૩૫૦ થી લધુ બાળકોએ સર્પંચ ઉપસરપંચ, જીસ્તુના છે. આ પ્રથમિ સારા બાળક



લેવિકર મોલ પરંચતે આ સ્વયત SIMPL-WE. આપવી કાઇનોસ્ટનના સ્વીપનું હતું. મુખ્ય અંગણ એવા ોમ્યુનિટી તેમ્પ શેવેક્ટને અદ્યોગ્ય અને થરિયાદ કલ્વતા influents were not strate theorem of the desidentities તેના ઇન્ડાશી ઓક ઇન્ડિયા તેમજ એસોયેમ હેલ્હીય નેવેટેલમાં સંપર્ધ પ્રકાશ છે. માંગણિયના તો વેરપર્શન અને 8. The Red was wanted water and collections ભોષ્યમાં આ શીપેલાનું ડેલાકુંદ નોલિસ્ટન્ટ વેર્ગલનન્ડ ડેલાકન Jailler And alaberty ખાંદાના હતો આ ઇમ્પોર્ક બેલોડી તેઓ શ્વામાં દ્વાર અથ તારીકે એન્દ્રપ્ર ક્ષેત્રઓ આગ્યે હતો. in fairs becau and 

હાલેનાવ, ખેલાંગિયેટા વેલ્લા WEN WITH HALFER the freedom front and allowed warried and ઉત્તિ હાય નથી દિલ્હી માટે એએર્ડેસ્ટર્સ ડેક્સ્ટર્સ હવેર અને તલોવાન તેલ્લકેર મચિતમાં આ ખેલો.[સતો કિંદર દેશમાં આવે મ હોંગીઓ એવોર્ડ એન્ટલ્સ કરવાનાં છે. છે વાખોને ગુણ પ્રાથમકાં, શુપ્રભ in the set and which might deal searched and this work it, so areas where

પ્રેલેપ્સ મંગ્રીયર મધ્યર મળ્યા. પરૂરિયાન પ્રયત્વે પ્રોપયલય પ્રાઇન્ટેલન ભારભય સેવામોને છે. ાને દોક્ટ દેવ કેમ્પ્રુવિટી કેટલ, અન્દરે ભારંગ અર્થ- પ્રતિવિધન, લોવા જેવલાના

સેવાઓ વડી લોકોને ઉત્પ કાઇન્ડેંગન માળે ૧૦ રાજ્યોમાં અહેગ્યમથી કેસમાં પૂરી પડધ ાંગપ્ત પ્રમાણી પહેલે છે. જેમાં 10268

and wood est-bein anota we b. મહેલાની કારોલ હેવ મનેક લાંગ દેવામાં મહેલો છે. જેવાં નાઈલતા, લોડાયાગીવારી મને લચિત્રો, દુર્વાધિત માળશે, હત્વોલને મુને ભારત આવલાન મહેલાઓ, ઉડનીની ક્લન્સાથી અભિગય સાથે કાય છે છે. પીડિય લોકો અને વૃદ્ધને સ્વાર્થ - ૩.૭૦(મેનિયનથી શ્રુ મોકોન વડ્ડિયાનો પૂરી પડ્યા જેવી લાગ્યને ભાઇતા અને વાર મુખ્ય સંચાઓનો સમાવેસ પાય છે. સેનો - દિસ્તા, સાથદાવિક televiser pia Via dia min' Latina, and Laterini Paus લો મેળાવેલ આંગણીવું આ ઈન્દ્રાનુઆ દિવાયને સ ક્રિયોઝમ, સ્વીધિયલ ધાન કેન્દ્રિય મંગે સવાળો સ્વૂટ નોવેશિય પ્રોસેસ્ટ્સ જેવા કે.

Grand-Lass righten it ર્વેજોક કરવાયાં મંત્ર કાર્યોલ ואי שלו בעריים ביצעל And the last and the last of the FINDERS REPAIRS





# Annexure – 3

#### ALGAL REMOVAL WORK FROM MANGROVE AREAS

Creek area is regularly observed for checking algal encrustations. On the mangrove recruits & where the algal encrustation is found to be substantial, it is removed manually by deployment of required manpower. This operation is performed during the low tide conditions. The main object is to provide better growing condition for the growth of mangroves. Periodically, spread of Prosopis sp towards the mangrove areas is also observed as this species will compete with mangrove plants for growth.

Mangroves nursery is developed in a creek behind IOCL & 125,000 nos of new saplings are planted in creek area.

Reference photographs of activities undertaken as per given guidelines,

### A) Plantation of Mangroves & removal of algal encrustations:









# Annexure – 4



"Half Yearly Environmental Monitoring Reports"



## M/S. ADANI PORTS & SPECIAL ECONOMIC ZONE LTD.

PLOT NO. 169/P, AT - NAVINAL ISLAND, TAL. - MUNDRA, DIST. - KUTCH - 370421.

**Monitoring Period: October - 2022 to March - 2023** 

**Submitted By** 



## **UniStar Environment & Research Labs Pvt. Ltd.**

White House, Near GIDC Office, Char Rasta, Vapi, Gujarat, India – 396195





White House, Near G.I.D.C. Office, Char Rasta, Vapi-396 195, Gujarat, India. Phone : +91 260 2433966 / 2425610 Email : response@uerl.in Website : www.uerl.in

MoEF&CC (GOI) Recognized Environmental Laboratory under the EPA-1986 (12.01.2020 to17.03.2023) QCI-NABET Accredited EIA Consultant Organization GPCB Recognized Environmental Auditor (Schedule-II) ISO 9001:2015 Certified Company

ISO 45001:2018 Certified Company

#### MARINE WATER MONITORING SUMMARY REPORT

#### RESULTS OF MARINE WATER [M1 LEFT SIDE OF BOCHA CREEK - N 22°45'183" E 069°43'241"]

SR.	TEST	UNIT		ER-2022	NOVEME			BER-2022	JANUAI		FEBRUA		MARC	H-2023	TEST METHOD
NO.	PARAMETERS		SURFACE	BOTTOM	SURFACE	BOTTOM	SURFACE	BOTTOM	SURFACE	BOTTOM	SURFACE	BOTTOM	SURFACE	BOTTOM	
1.	рН		8.12	8.02	8.14	8.06	8.17	8.02	8.14	7.98	8.16	8.02	8.28	7.94	IS 3025 (Part11)1983
2.	Temperature	°C	30.3	30.2	30	29.9	29.8	29.7	29.7	29.6	29.8	29.7	30	29.9	IS 3025 (Part 9)1984
3.	Total Suspended Solids	mg/L	146	126	138	122	126	114	146	118	104	94	144	112	APHA 23 <sup>rd</sup> Ed.,2017,2540- D
4.	BOD (3 Days @ 27°C)	mg/L	2.9	BDL	2.8	BDL	2.9	BDL	2.8	BDL	2.9	BDL	3.1	BDL	IS 3025(Part 44)1993Amd.01
5.	Dissolved Oxygen	mg/L	6.22	6.02	6.1	5.9	6.2	6	6.2	5.99	6.09	5.88	6.13	5.83	APHA 23 <sup>rd</sup> Ed.,2017,4500-O, B
6.	Salinity	ppt	35.36	35.88	35.32	36.12	36.02	36.44	35.86	36.12	35.46	36.11	36.12	36.84	By Calculation
7.	Oil & Grease	mg/L	BDL	BDL	BDL	BDL	BDL	BDL	BDL	BDL	BDL	BDL	BDL	BDL	IS 3025(Part39) 1991, Amd. 2
8.	Nitrate as NO <sub>3</sub>	µmol/L	2.33	2.24	2.93	2.76	3.45	3.02	2.93	2.76	2.67	2.76	3.45	2.8	APHA 23 <sup>rd</sup> Ed., 2017,4500 NO3-B
9.	Nitrite as NO <sub>2</sub>	µmol/L	0.379	0.362	0.3	0.235	0.302	0.276	0.3	0.235	0.198	0.379	0.345	0.276	APHA 23 <sup>rd</sup> Ed.,2017,4500NO <sub>2</sub> B
10.	Ammonical Nitrogen as NH₃	µmol/L	3.4	3.36	2.54	2.45	3.19	2.84	2.54	2.45	2.24	2.32	3.28	3.1	APHA 23 <sup>rd</sup> Ed., 2017,4500- NH3 B
11.	Phosphates as PO <sub>4</sub>	µmol/L	BDL	BDL	BDL	BDL	BDL	BDL	0.47	BDL	0.65	0.47	0.78	0.6	APHA 23 <sup>rd</sup> Ed.,2017,4500-P, D
12.	Total Nitrogen	µmol/L	6.109	5.962	5.77	5.445	6.942	6.136	5.77	5.445	5.108	5.459	7.075	6.176	APHA 23 <sup>rd</sup> Ed., 2017,4500 NH3 - B
13.	Petroleum Hydrocarbon	μg/L	N.D.	N.D.	N.D.	N.D.	N.D.	N.D.	N.D.	N.D.	N.D.	N.D.	N.D.	N.D.	APHA 23 <sup>rd</sup> ED,2017,5520 F
14.	Total Dissolved Solids	mg/L	35912	36114	35864	36108	36086	36474	35864	36410	35108	35686	36640	37400	APHA 23 <sup>rd</sup> Ed.,2017, 2540- C
15.	COD	mg/L	36.07	28.06	16.62	12.47	32.13	24.1	32.16	24.12	24.19	24.12	28.2	12.08	APHA 23 <sup>rd</sup> Ed.,2017, 5220-B

Continue...



White House, Near G.I.D.C. Office, Char Rasta, Vapi-396 195, Gujarat, India. Phone : +91 260 2433966 / 2425610 Email : response@uerl.in Website : www.uerl.in

MoEF&CC (GOI) Recognized Environmental Laboratory under the EPA-1986 (12.01.2020 to17.03.2023) QCI-NABET Accredited EIA Consultant Organization GPCB Recognized Environmental Auditor (Schedule-II) ISO 9001:2015 Certified Company

ISO 45001:2018 Certified Company

#### RESULTS OF MARINE WATER [M1 LEFT SIDE OF BOCHA CREEK - N 22°45'183" E 069°43'241"]

SR. NO.	TEST PARAMETERS	UNIT	Oct	-22	Nov	-22	Dec-	22	Jan-2	23	Feb-2	3	Mar-	23	TEST METHOD
			SURFACE	BOTTOM	SURFACE	BOTTOM	SURFACE	BOTTOM	SURFACE	BOTTOM	SURFACE	BOTTOM	SURFACE	BOTTOM	
Α	Phytoplankton														
1.	Chlorophyll	mg/m³	2.4	2.36	2.51	3.25	3.21	2.56	3.15	2.51	2.8	3.14	2.45	3.24	APHA (23rd Ed. 2017)10200 H
2.	Phaeophytin	mg/m³	1.02	1.23	0.98	2.1	1.3	1.65	1.11	1.6	1.23	2.11	0.96	1.36	APHA (23rd Ed. 2017)10200 H
3.	Cell Count	No. x 10³/L	90	78	140	87	152	120	162	118	128	129	142	142	APHA (23rd Ed. 2017)10200 F
4	Name of Group		Odentella	Diploneis	Nitzschia	Navicula	Pinnularia	Grammat ophora	Pinnularia	Grammat ophora	Diploneis	Rhizosolen ia	Navicula	Nitzschia	APHA (23rd Ed. 2017)10200 F
	Number and name of group species of each group	ne of species	Cyclotella	Rhizosolen ia	Pinnularia	Cyclotella	Surirella	Rhizosolen ia	Surirella	Rhizosolen ia	Rhizosolen ia	Pinnularia	Cyclotella	Pinnularia	·
			Pinnularia	Nitzschia	Odontella	Pinnularia	Odentella	Nitzschia	Odentella	Nitzschia	Nitzschia	Thalassiot hrix	Pinnularia	Odontella	
			Biddulphia	Thalassiot hrix	Dinophysis	Skeletone ma	Grammat ophora	Thallassio sira	Grammat ophora	Thallassio sira	Cyclotella	Grammat ophora	Skeletone ma	Dinophysis	
			Thallassio sira	Pleurosig ma	Surirella	Thallassio sira	Melosira	Pleurosig ma	Melosira	Pleurosig ma	Pleurosig ma	Ceratium	Thallassio sira	Surirella	

В		Zooplankton												
1	Abudance(Po pulation)	noX103/ 100 m3	52	69	87	92	69	53	APHA (23rd Ed. 2017)10200 G					
2	Name of		Copepods nauplii	Oikoplura	Oikoplura	Oikoplura	Oikoplura	Copepods nauplii						
	Group		Crustacean Larvae	Copepods nauplii	Copepods nauplii	Copepods nauplii	Copepods nauplii	Crustacean Larvae						
	Number and		Oikoplura	Crustacean Larvae	Crustacean Larvae	Crustacean Larvae	Crustacean Larvae	Oikoplura						
	name of		Bivalve Larvae	Crustacean	Crustacean	Crustacean	Crustacean	Bivalve Larvae						
	group species of each group		Oikoplura	Bivalve Larvae	Bivalve Larvae	Bivalve Larvae	Bivalve Larvae	Oikoplura						
3	Total Biomass	ml/100 m <sup>3</sup>	15.36	14.35	15.74	15.74	16.32	16.33						

Continue...



MoEF&CC (GOI) Recognized Environmental Laboratory under the EPA-1986 (12.01.2020 to17.03.2023) QCI-NABET Accredited EIA Consultant Organization GPCB Recognized Environmental Auditor (Schedule-II) ISO 9001:2015 Certified Company

ISO 45001:2018 Certified Company

# RESULTS OF MARINE WATER [M1 LEFT SIDE OF BOCHA CREEK - N 22°45'183" E 069°43'241"]

SR.	TEST	UNIT	Oct-2	22	Nov-22	2	Dec-2	2	Jan-2	3	Feb-	23	Mar	-23	
NO.	PARAMET ERS		SURFACE	BOTTOM	SURFACE	BOTTOM	SURFACE	BOTTOM	SURFACE	BOTTOM	SURFACE	BOTTOM	SURFACE	BOTTOM	TEST METHOD
С								Microbiolog	ical						
1	Total Bacterial Count	CFU/ml	21	10	14	10	15	52	15	50	10	58	14	18	APHA 23 <sup>rd</sup> Ed.2017,9215-C
2	Total Coliform	/100ml	3	2	5	8	4	4	4	2	4	0	4	1	APHA 23 <sup>rd</sup> Ed.2017,9222-B
3	Ecoli	/100ml	1	.4	3	2	2	3	2	2	2	0	3	5	IS :15185:2016
4	Enterococ cus	/100ml	1	2	2	0	1	2	1	4	1	1	2	0	IS:15186:2002
5	Salmonell a	/100ml	Abs	sent	Abs	ent	Abs	ent	Abs	ent	Abs	ent	Abs	ent	IS:15187:2016
6	Shigella	/100ml	Abs	sent	Abs	ent	Abs	ent	Abs	ent	Abs	ent	Abs	ent	APHA 23 <sup>rd</sup> Ed.2017,9260-E
7	Vibrio	/100ml	Abs	sent	Abs	ent	Abs	ent	Abs	ent	Abs	ent	Abs	ent	IS: 5887 (Part V):1976

Resel

Mr. Nilesh Patel Sr. Chemist



Mr. Nitin Tandel Technical Manager



MoEF&CC (GOI) Recognized Environmental Laboratory under the EPA-1986 (12.01.2020 to17.03.2023) QCI-NABET Accredited EIA Consultant Organization GPCB Recognized Environmental Auditor (Schedule-II) ISO 9001:2015 Certified Company

ISO 45001:2018 Certified Company

# RESULTS OF SEDIMENT ANALYSIS [M1 LEFT SIDE OF BOCHA CREEK - N 22°45'183" E 069°43'241"]

SR.	TEST	UNIT	OCTOBER-2022	NOVEMBER-2022	DECEMBER-2022	JANUARY-2023	FEBRUARY-2023	MARCH-2023	TEST METHOD
NO.	PARAMETERS		SEDIMENT	SEDIMENT	SEDIMENT	SEDIMENT	SEDIMENT	SEDIMENT	
1.	Organic Matter	%	0.59	0.62	0.52	0.48	0.52	0.56	IS: 2720 (Part 22):1972 RA.2015, Amds.1
2.	Phosphorus as P	µg/g	534.2	542.4	590.2	520.4	562.2	548.6	IS: 10158 :1982, RA.2009 Method B
3.	Texture		Sandy	Sandy	Sandy	Sandy	Sandy	Sandy	Lab SOP No. UERL/CHM/LTM/108
4.	Petroleum Hydrocarbon	µg/g	N.D.	N.D.	N.D.	N.D.	N.D.	N.D.	APHA 23rd ED,2017,5520 F
5.0	Heavy Metals								
5.1	Aluminum as Al	%	3.52	3.64	3.82	3.88	3.97	3.86	IS3025(Part 55)2003
5.2	Total Chromium as Cr+3	µg/g	102.4	111.2	118.4	126.7	142.2	124.2	EPA 3050B/7190 (Extraction &Analytical Method): 1986
5.3	Manganese as Mn	µg/g	592.5	582.4	610.2	580.4	590.2	602.2	EPA 3050B/7460 (Extraction &Analytical Method): 1986
5.4	Iron as Fe	%	4.21	4.26	4.31	4.21	3.88	3.94	EPA 3050B/7380 (Extraction & Analytical Method): 1986
5.5	Nickel as Ni	µg/g	54.23	55.34	49.82	44.46	52.24	52.22	EPA 3050B/7520 (Extraction &Analytical Method): 1986
5.6	Copper as Cu	µg/g	42.59	44.64	38.25	42.42	40.15	44.36	EPA 3050B /7210 (Extraction &Analytical Method):1986
5.7	Zinc as Zn	µg/g	88.54	84.26	94.21	90.2	82.9	104.2	EPA 3050B/7950 (Extraction &Analytical Method): 1986
5.8	Lead as Pb	µg/g	2.84	2.82	2.54	2.62	2.86	2.36	EPA 3050B /7420 (Extraction & Analytical Method):1986
5.9	Mercury as Hg	µg/g	BDL	BDL	BDL	BDL	BDL	BDL	EPA 7471B (Extraction &Analytical Method) :2007



MoEF&CC (GOI) Recognized Environmental Laboratory under the EPA-1986 (12.01.2020 to17.03.2023) QCI-NABET Accredited EIA Consultant Organization GPCB Recognized Environmental Auditor (Schedule-II) ISO 9001:2015 Certified Company

ISO 45001:2018 Certified Company

#### RESULTS OF SEDIMENT ANALYSIS [M1 LEFT SIDE OF BOCHA CREEK - N 22°45'183" E 069°43'241"]

SR.	TEST	UNIT	OCTOBER-2022	NOVEMBER-2022	DECEMBER-2022	JANUARY-2023	FEBRUARY-2023	MARCH-2023	TEST METHOD						
NO.	PARAMETERS		SEDIMENT	SEDIMENT	SEDIMENT	SEDIMENT	SEDIMENT	SEDIMENT							
D				Benthic Organisms											
1	Macrobenthos		Isopods	Isopods	Amphipods	Amphipods	Amphipods	Isopods	APHA (23rd Ed. 2017)10500						
			Polychates	Polychates	Sipunculids	Sipunculids	Sipunculids	Polychates	С						
			Sipunculids	Sipunculids	Isopods	Isopods	Isopods	Sipunculids							
			Amphipods	Amphipods	Gastropods	Gastropods	Gastropods	Amphipods							
2	MeioBenthos		Polychates	Polychates	Decapods Larvae	Decapods Larvae	Polychates	Polychates							
			Foraminiferan	Foraminiferan	Herpectacoids	Herpectacoids	Herpectacoids	Foraminiferan							
3	Population	no/m²	312	300	245	242	263	236							

Pitel

Mr. Nilesh Patel Sr. Chemist



Mr. Nitin Tandel Technical Manager



MoEF&CC (GOI) Recognized Environmental Laboratory under the EPA-1986 (12.01.2020 to17.03.2023) QCI-NABET Accredited EIA Consultant Organization GPCB Recognized Environmental Auditor (Schedule-II)

ISO 9001:2015 Certified Company

ISO 45001:2018 Certified Company

## RESULTS OF MARINE WATER [M2 MOUTH OF BOCHA & NAVINAL CREEK - N 22°44'239" E 069°43'757"]

SR.	TEST	UNIT	ОСТОВ	ER-2022	NOVEME	BER-2022	DECEMB	ER-2022	JANUA	RY-2023	FEBRUA	RY-2023	MARC	H-2023	TEST METHOD
NO.	PARAMETERS		SURFACE	BOTTOM	SURFACE	BOTTOM	SURFACE	BOTTOM	SURFACE	BOTTOM	SURFACE	BOTTOM	SURFACE	BOTTOM	ĺ
1.	рН		8.18	8.11	8.16	8.04	8.21	8.09	8.18	8.11	8.22	8.14	8.06	7.72	IS 3025 (Part11)1983
2.	Temperature	°C	30.2	30	30.1	30	29.7	29.6	29.7	29.6	29.8	29.7	30	29.8	IS 3025 (Part 9)1984
3.	Total Suspended Solids	mg/L	132	108	128	112	134	114	154	124	148	118	160	134	APHA 23 <sup>rd</sup> Ed.,2017,2540- D
4.	BOD (3 Days @ 27°C)	mg/L	3	BDL	3.1	BDL	3	BDL	3.1	BDL	3	BDL	2.8	BDL	IS 3025(Part 44)1993Amd.01
5.	Dissolved Oxygen	mg/L	6.12	5.92	6	5.8	5.9	5.8	6.1	5.89	6.19	5.99	5.93	5.73	APHA 23 <sup>rd</sup> Ed.,2017,4500-O, B
6.	Salinity	ppt	35.34	35.92	36.14	36.58	35.98	36.51	35.46	36.24	35.52	36.14	36.18	36.9	By Calculation
7.	Oil & Grease	mg/L	BDL	BDL	BDL	BDL	BDL	BDL	BDL	BDL	BDL	BDL	BDL	BDL	IS 3025(Part39) 1991, Amd. 2
8.	Nitrate as NO <sub>3</sub>	µmol/L	2.54	2.5	3.45	2.76	3.23	2.59	3.45	2.76	2.93	2.67	2.16	2.59	APHA 23 <sup>rd</sup> Ed., 2017,4500 NO3-B
9.	Nitrite as NO <sub>2</sub>	µmol/L	0.431	0.414	0.431	0.345	0.413	0.379	0.431	0.345	0.241	0.198	0.189	0.241	APHA 23 <sup>rd</sup> Ed.,2017,4500NO <sub>2</sub> B
10.	Ammonical Nitrogen as NH <sub>3</sub>	µmol/L	3.53	3.4	2.84	2.49	3.66	2.93	2.84	2.49	2.41	2.24	3.84	3.36	APHA 23 <sup>rd</sup> Ed., 2017,4500- NH3 B
11.	Phosphates as PO <sub>4</sub>	µmol/L	BDL	BDL	BDL	BDL	BDL	BDL	BDL	BDL	0.6	BDL	BDL	BDL	APHA 23 <sup>rd</sup> Ed.,2017,4500-P, D
12.	Total Nitrogen	µmol/L	6.501	6.314	6.721	5.595	7.303	5.899	6.721	5.595	5.581	5.108	6.189	6.191	APHA 23 <sup>rd</sup> Ed., 2017,4500 NH3 - B
13.	Petroleum Hydrocarbon	μg/L	N.D.	N.D.	N.D.	N.D.	N.D.	N.D.	N.D.	N.D.	N.D.	N.D.	N.D.	N.D.	APHA 23 <sup>rd</sup> ED,2017,5520 F
14.	Total Dissolved Solids	mg/L	35844	36452	35746	36312	35988	36370	35280	35860	35188	35722	35940	36500	APHA 23 <sup>rd</sup> Ed.,2017, 2540- C
15.	COD	mg/L	32.06	24.05	24.94	20.78	28.11	20.08	36.18	28.14	24.19	12.1	32.22	16.11	APHA 23 <sup>rd</sup> Ed.,2017, 5220-B

Regd. Office : 215, Royal Arcade, Near G.I.D.C.Office, 137 Rasta, Vapi-396 195, Gujarat, India. Extended Work Office : G.I.D.C., Dahej-II, Bharuch, Gujarat. CIN:U73100GJ2007PTC051463



MoEF&CC (GOI) Recognized Environmental Laboratory under the EPA-1986 (12.01.2020 to17.03.2023) QCI-NABET Accredited EIA Consultant Organization GPCB Recognized Environmental Auditor (Schedule-II) ISO 9001:2015 Certified Company

ISO 45001:2018 Certified Company

## RESULTS OF MARINE WATER [M2 MOUTH OF BOCHA & NAVINAL CREEK - N 22°44'239" E 069°43'757"]

SR.	TEST	UNIT	ОСТОВ	ER-2022	NOVEME	BER-2022	DECEME	BER-2022	JANUA	RY-2023	FEBRUA	RY-2023	MARC	H-2023	TEST METHOD
NO.	PARAMETE		SURFAC	BOTTO	SURFAC	BOTTO	SURFAC	BOTTO	SURFAC	BOTTO	SURFAC	BOTTO	SURFAC	BOTTO	
	RS		E	м	E	М	E	М	E	М	E	М	E	М	
Α								Phyto	plankton						
1.	Chlorophyll	mg/m³	2.95	2.05	3.12	3.62	2.63	2.87	3.01	3.01	3.21	2.45	2.96	2.78	APHA (23rd Ed. 2017)10200 H
2.	Phaeophyti n	mg/m <sup>3</sup>	0.9	0.87	0.87	0.65	0.96	1.47	0.86	1.5	1.65	1.29	1.36	2.01	APHA (23rd Ed. 2017)10200 H
3.	Cell Count	No. x 10³/L	100	102	105	98	125	114	132	116	147	98	123	112	APHA (23rd Ed. 2017)10200 F
4	Name of		Diplonei	Pinnulari	Odentell	Surirella	Nitzschi	Coscinod	Nitzschi	Coscinod	Ceratiu	Diplonei	Surirella	Odentell	APHA (23rd Ed.
	Group		S	а	а		а	iscus	а	iscus	m	S		a	2017)10200 F
	Number		Rhizosol	Surirella	Rhizosol	Rhizosol	Pinnulari	Diplonei	Pinnulari	Diplonei	Coscinod	Rhizosol	Rhizosol	Rhizosol	
	and name		enia		enia	enia	а	S	а	S	iscus	enia	enia	enia	
	of group		Nitzschi	Navicula	Coscinod	Nitzschi	Odontell	Rhizosol	Odontell	Rhizosol	Odentell	Nitzschi	Nitzschi	Coscinod	
	species of		а		iscus	а	а	enia	а	enia	а	а	а	iscus	
	each group		Cyclotell	Thallassi	Gramma	Thalassi	Dinophy	Dinophy	Dinophy	Dinophy	Gramma	Thalassi	Thalassi	Gramma	
			a	osira	tophora	onema	sis	sis	sis	sis	tophora	othrix	onema	tophora	
			Pleurosi	Skeleton	Thallassi	Pleurosi	Surirella	Thalassi	Surirella	Thalassi	Melosira	Pleurosi	Pleurosi	Thallassi	
			gma	ета	osira	gma		onema		onema		gma	gma	osira	

В					Zoo	plankton			
1	Abudance( Population )	noX103 / 100 m3	47	58	69	72	88	90	APHA (23rd Ed. 2017)10200 G
2	Name of		Copepods	Decapoda	Decapoda	Decapoda	Decapoda	Copepods	
	Group		Oikoplura	Copepods	Copepods	Copepods	Copepods	Oikoplura	
	Number		Crustacean Larvae						
	and name		Crustacean	Crustacean	Crustacean	Crustacean	Crustacean	Crustacean	
	of group species of		Bivalve Larvae	Oikoplura	Oikoplura	Oikoplura	Oikoplura	Bivalve Larvae	
•	each group	1/400	44.00	47.00	47.00	47.00	40.50		
3	Total Biomass	ml/100 m <sup>3</sup>	14.89	15.98	17.69	17.69	18.52	17.44	



MoEF&CC (GOI) Recognized Environmental Laboratory under the EPA-1986 (12.01.2020 to17.03.2023) QCI-NABET Accredited EIA Consultant Organization GPCB Recognized Environmental Auditor (Schedule-II) ISO 9001:2015 Certified Company

ISO 45001:2018 Certified Company

# RESULTS OF MARINE WATER [M2 MOUTH OF BOCHA & NAVINAL CREEK - N 22°44'239" E 069°43'757"]

SR.	TEST	UNIT	OCTOBER-	2022	NOVEMBER-2022	DECE	MBER-2022	JANUARY-	2023	FEBRUARY-2023	MA	RCH-2023	TEST METHOD
NO.	PARAMETERS		SURFACE	BOTTOM	SURFACE	BOTTOM	SURFACE	BOTTOM	SURFAC	E BOTTOM	SURFACE	BOTTOM	
С							Microbiologic	al					
1	<b>Total Bacterial</b>	CFU/ml	200		200		220	218		236		230	APHA 23 <sup>rd</sup>
	Count												Ed.2017,9215-
													С
2	Total Coliform	/100ml	44		44		68	65		37		44	APHA 23 <sup>rd</sup>
													Ed.2017,9222-
													В
3	E.coli	/100ml	22		22		41	42		29		31	IS :15185:2016
4	Enterococcus	/100ml	14		14		21	22		21		20	IS:15186:2002
5	Salmonella	/100ml	Absen	t	Absent		Absent	Absen	t	Absent		Absent	IS:15187:2016
6	Shigella	/100ml	Absen	t	Absent		Absent	Absen	t	Absent		Absent	APHA 23 <sup>rd</sup>
													Ed.2017,9260-
													E
7	Vibrio	/100ml	Absen	t	Absent		Absent	Absen	t	Absent		Absent	IS: 5887 (Part
													V):1976

Pirel

Mr. Nilesh Patel Sr. Chemist



Mr. Nitin Tandel Technical Manager



MoEF&CC (GOI) Recognized Environmental Laboratory under the EPA-1986 (12.01.2020 to17.03.2023) QCI-NABET Accredited EIA Consultant Organization GPCB Recognized Environmental Auditor (Schedule-II)

ISO 9001:2015 Certified Company

ISO 45001:2018 Certified Company

# RESULTS OF SEDIMENT ANALYSIS [M2 MOUTH OF BOCHA & NAVINAL CREEK - N 22°44'239" E 069°43'757"]

SR.	TEST	UNIT	OCTOBER-2022	NOVEMBER-2022	DECEMBER-2022	JANUARY-2023	FEBRUARY-2023	MARCH-2023	TEST METHOD
NO.	PARAMETERS		SEDIMENT	SEDIMENT	SEDIMENT	SEDIMENT	SEDIMENT	SEDIMENT	
1.	Organic Matter	%	0.53	0.58	0.51	0.46	0.51	0.62	IS: 2720 (Part 22):1972 RA.2015, Amds.1
2.	Phosphorus as P	µg/g	512.5	516.8	528.9	544.1	560.4	546.5	IS: 10158 :1982, RA.2009 Method B
3.	Texture		Sandy	Sandy	Sandy	Sandy	Sandy	Sandy	Lab SOP No. UERL/CHM/LTM/108
4.	Petroleum Hydrocarbon	µg/g	N.D.	N.D.	N.D.	N.D.	N.D.	N.D.	APHA 23rd ED,2017,5520 F
5.0	Heavy Metals		·	·	·	·	·	·	
5.1	Aluminum as Al	%	3.64	3.72	3.81	3.89	3.94	4.02	IS3025(Part 55)2003
5.2	Total Chromium as Cr+3	µg/g	102.6	111.8	124.2	134.2	138.6	144.2	EPA 3050B/7190 (Extraction &Analytical Method): 1986
5.3	Manganese as Mn	µg/g	582.4	574.6	602.1	624.5	629.3	594.4	EPA 3050B/7460 (Extraction &Analytical Method): 1986
5.4	Iron as Fe	%	3.74	3.82	3.91	3.94	3.96	4.08	EPA 3050B/7380 (Extraction &Analytical Method): 1986
5.5	Nickel as Ni	µg/g	48.9	52.2	48.62	44.52	46.44	42.35	EPA 3050B/7520 (Extraction &Analytical Method): 1986
5.6	Copper as Cu	µg/g	44.58	46.58	41.28	42.22	42.9	44.05	EPA 3050B /7210 (Extraction &Analytical Method):1986
5.7	Zinc as Zn	µg/g	84.25	84.11	90.8	88.46	86.5	88.29	EPA 3050B/7950 (Extraction &Analytical Method): 1986
5.8	Lead as Pb	µg/g	2.26	2.34	2.29	2.24	2.31	2.38	EPA 3050B /7420 (Extraction &Analytical Method):1986
5.9	Mercury as Hg	µg/g	BDL	BDL	BDL	BDL	BDL	BDL	EPA 7471B (Extraction &Analytical Method) :2007



MoEF&CC (GOI) Recognized Environmental Laboratory under the EPA-1986 (12.01.2020 to17.03.2023) QCI-NABET Accredited EIA Consultant Organization GPCB Recognized Environmental Auditor (Schedule-II) ISO 9001:2015 Certified Company

ISO 45001:2018 Certified Company

#### RESULTS OF SEDIMENT ANALYSIS [M2 MOUTH OF BOCHA & NAVINAL CREEK - N 22°44'239" E 069°43'757"]

SR.	TEST	UNIT	OCTOBER-2022	NOVEMBER-2022	DECEMBER-2022	JANUARY-2023	FEBRUARY-2023	MARCH-2023	TEST METHOD
NO.	PARAMETERS		SEDIMENT	SEDIMENT	SEDIMENT	SEDIMENT	SEDIMENT	SEDIMENT	
D						Benthic Organisms	S		
1	Macrobenthos		Amphipods	Foraminiferan	Polychates	Polychates	Polychates	Foraminiferan	APHA (23rd Ed.
			Decapod Larvae	Decapods Larvae	Gastropods	Gastropods	Gastropods	Decapods Larvae	2017)10500 C
			Isopods	Amphipods	Isopods	Isopods	Isopods	Amphipods	
			Gastropods	Polychates	Sipunculids	Sipunculids	Sipunculids	Polychates	
2	MeioBenthos		Foraminiferan	Turbellarians	Herpectacoids	Herpectacoids	Foraminiferan	Turbellarians	
			Herpectacoids	Foraminiferan	Polychates	Polychates	Polychates	Foraminiferan	
3	Population	no/m <sup>2</sup>	290	325	312	318	300	286	

Puter

Mr. Nilesh Patel Sr. Chemist



Mr. Nitin Tandel Technical Manager



MoEF&CC (GOI) Recognized Environmental Laboratory under the EPA-1986 (12.01.2020 to17.03.2023) QCI-NABET Accredited EIA Consultant Organization GPCB Recognized Environmental Auditor (Schedule-II) ISO 9001:2015 Certified Company

ISO 45001:2018 Certified Company

## RESULTS OF MARINE WATER [M3 EAST OF BOCHAISLANOT DETECTED - N 22°46'530" E 069°41'690"]

SR.	TEST	UNIT		ER-2022		BER-2022		ER-2022	JANUAF		FEBRUA		MARC	H-2023	
NO.	PARAMETERS		SURFACE	BOTTOM	SURFACE	BOTTOM	SURFACE	BOTTOM	SURFACE	BOTTOM	SURFACE	BOTTOM	SURFACE	BOTTOM	TEST METHOD
1.	рН		8.22	8.06	8.19	8.11	8.14	7.98	8.19	8.06	8.16	8.02	7.96	7.68	IS 3025 (Part11)1983
2.	Temperature	°C	30.2	30.1	30	29.9	29.8	29.7	29.7	29.6	29.8	29.7	30	29.9	IS 3025 (Part 9)1984
3.	Total Suspended Solids	mg/L	94	78	86	80	98	82	118	94	104	94	128	114	APHA 23 <sup>rd</sup> Ed.,2017,2540- D
4.	BOD (3 Days @ 27°C)	mg/L	2.6	BDL	2.9	BDL	2.8	BDL	2.9	BDL	2.9	BDL	2.8	BDL	IS 3025(Part 44)1993Amd.01
5.	Dissolved Oxygen	mg/L	6.02	5.81	6	5.9	5.9	5.7	5.99	5.79	6.09	5.88	5.83	5.63	APHA 23 <sup>rd</sup> Ed.,2017,4500-O, B
6.	Salinity	ppt	35.39	36.05	35.4	36.14	35.64	36.22	35.72	35.98	35.46	36.11	36.23	37.02	By Calculation
7.	Oil & Grease	mg/L	BDL	BDL	BDL	BDL	BDL	BDL	BDL	BDL	BDL	BDL	BDL	BDL	IS 3025(Part39) 1991, Amd. 2
8.	Nitrate as NO <sub>3</sub>	µmol/L	2.41	2.37	2.76	2.59	2.49	2.15	2.84	2.59	2.67	2.76	2.93	2.76	APHA 23 <sup>rd</sup> Ed., 2017,4500 NO3-B
9.	Nitrite as NO <sub>2</sub>	µmol/L	0.465	0.448	0.379	0.276	0.259	0.13	0.474	0.31	0.198	0.379	0.3	0.235	APHA 23 <sup>rd</sup> Ed.,2017,4500NO <sub>2</sub> B
10.	Ammonical Nitrogen as NH <sub>3</sub>	μmol/L	3.45	3.4	2.32	1.56	2.28	1.81	2.41	1.89	2.24	2.32	3.1	2.93	APHA 23 <sup>rd</sup> Ed., 2017,4500- NH3 B
11.	Phosphates as PO <sub>4</sub>	µmol/L	BDL	BDL	BDL	BDL	BDL	BDL	BDL	BDL	0.65	0.47	BDL	BDL	APHA 23 <sup>rd</sup> Ed.,2017,4500-P, D
12.	Total Nitrogen	µmol/L	6.325	6.218	5.459	4.426	5.029	4.09	5.724	4.79	5.108	5.459	6.33	5.925	APHA 23 <sup>rd</sup> Ed., 2017,4500 NH3 - B
13.	Petroleum Hydrocarbon	μg/L	N.D.	N.D.	N.D.	N.D.	N.D.	N.D.	N.D.	N.D.	N.D.	N.D.	N.D.	N.D.	APHA 23 <sup>rd</sup> ED,2017,5520 F
14.	Total Dissolved Solids	mg/L	36110	36714	35890	36670	36112	36642	35240	35940	35108	35686	35860	36480	APHA 23 <sup>rd</sup> Ed.,2017, 2540- C
15.	COD	mg/L	28.06	20.04	24.94	16.62	32.13	24.1	32.16	24.12	24.19	24.12	28.2	16.11	APHA 23 <sup>rd</sup> Ed.,2017, 5220-B



MoEF&CC (GOI) Recognized Environmental Laboratory under the EPA-1986 (12.01.2020 to17.03.2023) QCI-NABET Accredited EIA Consultant Organization GPCB Recognized Environmental Auditor (Schedule-II) ISO 9001:2015 Certified Company

ISO 45001:2018 Certified Company

## RESULTS OF MARINE WATER [M3 EAST OF BOCHAISLANOT DETECTED - N 22°46'530" E 069°41'690"]

SR.	TEST	UNIT	ОСТОВ	R-2022	NOVEME	BER-2022	DECEME	BER-2022	JANUAF	RY-2023	FEBRUA	RY-2023	MARC	H-2023	TEST METHOD
NO.	PARAMETE RS		SURFACE	воттом	SURFACE	воттом	SURFACE	воттом	SURFACE	воттом	SURFACE	воттом	SURFACE	воттом	
Α									Phytopl	ankton					
1.	Chlorophyll	mg/m³	2.49	3.11	3.1	3.25	2.87	3.21	3.11	3.2	2.95	2.58	3.11	3.65	APHA (23rd Ed. 2017)10200 H
2.	Phaeophyti n	mg/m³	1.2	2.1	1.41	1.87	1.45	1.84	1.34	1.9	1.56	1.36	2.31	2.03	APHA (23rd Ed. 2017)10200 H
3.	Cell Count	No. x 10³/L	102	120	112	109	135	152	140	160	138	143	178	148	APHA (23rd Ed. 2017)10200 F
4	Name of Group		Ceratium	Coscinod iscus	Pinnulari a	Coscinodi scus	Odentell a	Rhizosole nia	Odentell a	Rhizosole nia	Odentell a	Surirella	Coscinod iscus	Pinnulari a	APHA (23rd Ed. 2017)10200 F
	Number and name		Diploneis	Thalassio nema	Biddulph ia	Thalassio nema	Rhizosol enia	Pinnulari a	Rhizosol enia	Pinnulari a	Rhizosol enia	Rhizosol enia	Thalassio nema	Biddulph ia	
	of group species of		Odentell a	Rhizosol enia	Navicula	Rhizosole nia	Coscinod iscus	Thalassio thrix	Coscinod iscus	Thalassio thrix	Coscinod iscus	Nitzschia	Rhizosol enia	Navicula	
	each group		Gramma	Dinophys	Thallassi	Dinophys	Gramma	Gramma	Gramma	Gramma	Gramma	Thalassio	Dinophys	Thallassi	
			tophora	is	osira	is	tophora	tophora	tophora	tophora	tophora	nema	is	osira	
			Melosira	Skeleton	Skeleton	Skeleton	Thallassi	Ceratium	Thallassi	Ceratium	Thallassi	Pleurosig	Skeleton	Skeleton	
				ета	ета	ета	osira		osira		osira	ma	ета	ета	

В						Zooplankton			
1	Abudance( Population	noX103 / 100 m3	46	50	48	51	59	60	APHA (23rd Ed. 2017)10200 G
2	Name of Group	1115	Egg(Fish and Shrimps)	Oikoplura					
	Number		Oikoplura	Oikoplura	Oikoplura	Oikoplura	Oikoplura	Copepods nauplii	
	and name		Copepods nauplii	Crustacean Larvae					
	of group		Crustacean	Crustacean	Crustacean	Crustacean	Crustacean	Crustacean	
	species of each group		Bivalve Larvae	Bivalve Larvae					
3	Total Biomass	ml/100 m <sup>3</sup>	17.54	16.74	15.89	15.89	14.23	15.63	



MoEF&CC (GOI) Recognized Environmental Laboratory under the EPA-1986 (12.01.2020 to17.03.2023) QCI-NABET Accredited EIA Consultant Organization GPCB Recognized Environmental Auditor (Schedule-II) ISO 9001:2015 Certified Company

ISO 45001:2018 Certified Company

### RESULTS OF MARINE WATER [M3 EAST OF BOCHAISLANOT DETECTED - N 22°46'530" E 069°41'690"]

SR.	TEST	UNIT	ОСТОВЕ	R-2022	NOVEMBE	R-2022	DECEMBER	2022	JANUARY-20	23 F	EBRUARY-2023	MARCH-2023	TEST METHOD
NO.	PARAMETERS		SURFACE	BOTTOM	SURFACE	BOTTOM	SURFACE	BOTTOM	1 SURFACE	BOTTOM	SURFACE	BOTTOM	
С									Microbiological				
1	Total Bacterial	CFU/ml	18	6	186	5	124		126		180	186	APHA 23 <sup>rd</sup>
	Count												Ed.2017,9215-C
2	Total Coliform	/100ml	50	D	49		36		40		60	43	APHA 23 <sup>rd</sup>
													Ed.2017,9222-B
3	E.coli	/100ml	32	2	30		25		30		38	26	IS :15185:2016
4	Enterococcus	/100ml	2	D	25		15		18		23	17	IS:15186:2002
5	Salmonella	/100ml	Abs	ent	Abse	nt	Abser	nt	Absent		Absent	Absent	IS:15187:2016
6	Shigella	/100ml	Abs	ent	Abse	nt	Abser	nt	Absent		Absent	Absent	APHA 23 <sup>rd</sup>
													Ed.2017,9260-E
7	Vibrio	/100ml	Abs	ent	Abse	nt	Abser	nt	Absent		Absent	Absent	IS: 5887 (Part
													V):1976

Perel

Mr. Nilesh Patel Sr. Chemist



Mr. Nitin Tandel Technical Manager



MoEF&CC (GOI) Recognized Environmental Laboratory under the EPA-1986 (12.01.2020 to17.03.2023) QCI-NABET Accredited EIA Consultant Organization GPCB Recognized Environmental Auditor (Schedule-II)

ISO 9001:2015 Certified Company

ISO 45001:2018 Certified Company

# RESULTS OF SEDIMENT ANALYSIS [M3 EAST OF BOCHAISLANOT DETECTED - N 22°46'530" E 069°41'690"]

SR.	TEST	UNIT	OCTOBER-2022	NOVEMBER-2022	DECEMBER-2022	JANUARY-2023	FEBRUARY-2023	MARCH-2023	TEST METHOD
NO.	PARAMETERS		SEDIMENT	SEDIMENT	SEDIMENT	SEDIMENT	SEDIMENT	SEDIMENT	1
1.	Organic Matter	%	0.64	0.62	0.54	0.58	0.52	0.58	IS: 2720 (Part 22):1972 RA.2015, Amds.1
2.	Phosphorus as P	µg/g	562.4	542.2	569.8	542.2	562.2	574.4	IS: 10158 :1982, RA.2009 Method B
3.	Texture		Sandy	Sandy	Sandy	Sandy	Sandy	Sandy	Lab SOP No. UERL/CHM/LTM/108
4.	Petroleum Hydrocarbon	µg/g	N.D.	N.D.	N.D.	N.D.	N.D.	N.D.	APHA 23rd ED,2017,5520 F
5.0	Heavy Metals								
5.1	Aluminum as Al	%	3.72	3.78	3.82	3.91	3.97	3.78	IS3025(Part 55)2003
5.2	Total Chromium as Cr+3	µg/g	124.6	132.2	124.6	134.2	142.2	154.6	EPA 3050B/7190 (Extraction &Analytical Method): 1986
5.3	Manganese as Mn	µg/g	542.2	564.2	576.2	586.2	590.2	602.8	EPA 3050B/7460 (Extraction &Analytical Method): 1986
5.4	Iron as Fe	%	3.66	3.74	3.79	3.84	3.88	4.11	EPA 3050B/7380 (Extraction &Analytical Method): 1986
5.5	Nickel as Ni	µg/g	48.25	51.32	48.64	49.24	52.24	55.35	EPA 3050B/7520 (Extraction &Analytical Method): 1986
5.6	Copper as Cu	µg/g	38.69	40.25	38.42	39.25	40.15	38.24	EPA 3050B /7210 (Extraction &Analytical Method):1986
5.7	Zinc as Zn	µg/g	74.28	72.24	79.81	80.4	82.9	80.38	EPA 3050B/7950 (Extraction &Analytical Method): 1986
5.8	Lead as Pb	µg/g	3.12	2.98	2.84	2.81	2.86	2.75	EPA 3050B /7420 (Extraction &Analytical Method):1986
5.9	Mercury as Hg	µg/g	BDL	BDL	BDL	BDL	BDL	BDL	EPA 7471B (Extraction &Analytical Method) :2007



MoEF&CC (GOI) Recognized Environmental Laboratory under the EPA-1986 (12.01.2020 to17.03.2023) QCI-NABET Accredited EIA Consultant Organization GPCB Recognized Environmental Auditor (Schedule-II) ISO 9001:2015 Certified Company

ISO 45001:2018 Certified Company

### RESULTS OF SEDIMENT ANALYSIS [M3 EAST OF BOCHAISLANOT DETECTED - N 22°46'530" E 069°41'690"]

SR.	TEST	UNIT	OCTOBER-2022	NOVEMBER-2022	DECEMBER-2022	JANUARY-2023	FEBRUARY-2023	MARCH-2023	TEST METHOD
NO.	PARAMETERS		SEDIMENT	SEDIMENT	SEDIMENT	SEDIMENT	SEDIMENT	SEDIMENT	
D					Benthic Or	ganisms			
1	Macrobenthos		Decapods Larvae	Sipunculids	Sipunculids	Sipunculids	Isopods	Amphipods	APHA (23rd Ed.
			Isopods	Polychates	Polychates	Polychates	Sipunculids	Decapod Larvae	2017)10500 C
			Amphipods	Gastropods	Gastropods	Gastropods	Gastropods	Isopods	
			Sipunculids	Isopods	Isopods	Isopods	Isopods	Gastropods	
2	MeioBenthos		Foraminiferan	Herpectacoids	Herpectacoids	Herpectacoids	Herpectacoids	Foraminiferan	
			Herpectacoids	Foraminiferan	Foraminiferan	Foraminiferan	Foraminiferan	Herpectacoids	
3	Population	no/m²	326	365	326	322	268	263	

Perel

Mr. Nilesh Patel Sr. Chemist



Mr. Nitin Tandel Technical Manager



MoEF&CC (GOI) Recognized Environmental Laboratory under the EPA-1986 (12.01.2020 to17.03.2023) QCI-NABET Accredited EIA Consultant Organization GPCB Recognized Environmental Auditor (Schedule-II) ISO 9001:2015 Certified Company

ISO 45001:2018 Certified Company

# RESULTS OF MARINE WATER [M4 JUNA BANOT DETECTEDAR N 22°47'577" E 069°43'620"]

SR.	TEST	UNIT		ER-2022	NOVEME			BER-2022		RY-2023	FEBRUA	RY-2023		H-2023	
NO.	PARAMETERS		SURFACE	BOTTOM	SURFACE	BOTTOM	SURFACE	BOTTOM	SURFACE	BOTTOM	SURFACE	BOTTOM	SURFACE	BOTTOM	TEST METHOD
1.	рН		8.21	8.06	8.18	8.09	8.17	8.05	8.14	8.02	8.19	8.05	8.24	8.01	IS 3025 (Part11)1983
2.	Temperature	°C	30.2	30	29.9	29.8	29.7	29.6	29.6	29.5	29.8	29.7	30	29.8	IS 3025 (Part 9)1984
3.	Total Suspended Solids	mg/L	134	114	118	102	126	112	160	114	142	108	118	110	APHA 23 <sup>rd</sup> Ed.,2017,2540- D
4.	BOD (3 Days @ 27°C)	mg/L	2.5	BDL	2.8	BDL	3.1	BDL	3.3	BDL	3.1	BDL	3.2	BDL	IS 3025(Part 4)1993Amd.01
5.	Dissolved Oxygen	mg/L	6.32	6.22	6.1	6	6	5.8	6.3	6.2	6.3	5.88	6.13	6.03	APHA 23 <sup>rd</sup> Ed.,2017,4500-O, B
6.	Salinity	ppt	35.48	36.11	35.94	36.28	36.11	36.37	35.74	36.12	35.81	36.17	36.24	36.68	By Calculation
7.	Oil & Grease	mg/L	BDL	BDL	BDL	BDL	BDL	BDL	BDL	BDL	BDL	BDL	BDL	BDL	IS 3025(Part39) 1991, Amd.2
8.	Nitrate as NO <sub>3</sub>	µmol/L	2.72	2.67	3.66	3.44	2.72	2.67	2.16	2.59	2.59	2.32	3.23	2.8	APHA 23 <sup>rd</sup> Ed., 2017,4500 NO3-B
9.	Nitrite as NO <sub>2</sub>	µmol/L	0.5	0.483	0.413	0.379	0.5	0.483	0.189	0.241	0.56	0.431	0.379	0.344	APHA 23 <sup>rd</sup> Ed.,2017,4500NO₂B
10.	Ammonical Nitrogen as NH <sub>3</sub>	µmol/L	3.36	3.32	3.96	3.62	3.36	3.32	2.62	3.84	2.49	2.24	3.96	3.36	APHA 23 <sup>rd</sup> Ed., 2017,4500- NH3 B
11.	Phosphates as PO <sub>4</sub>	µmol/L	BDL	BDL	BDL	BDL	BDL	BDL	0.82	BDL	1.38	1.25	0.47	BDL	APHA 23 <sup>rd</sup> Ed.,2017,4500-P, D
12.	Total Nitrogen	µmol/L	6.58	6.473	8.033	7.439	6.58	6.473	4.969	6.671	5.64	4.991	7.569	6.504	APHA 23 <sup>rd</sup> Ed., 2017,4500 NH3 - B
13.	Petroleum Hydrocarbon	μg/L	N.D.	N.D.	N.D.	N.D.	N.D.	N.D.	N.D.	N.D.	N.D.	N.D.	N.D.	N.D.	APHA 23 <sup>rd</sup> ED,2017,5520 F
14.	Total Dissolved Solids	mg/L	36118	35624	35812	36214	35864	36354	35120	35862	35244	36124	36350	37110	APHA 23 <sup>rd</sup> Ed.,2017, 2540- C
15.	COD	mg/L	24.05	32.06	20.78	12.47	20.08	8.03	28.14	20.1	20.16	16.13	32.22	20.14	APHA 23 <sup>rd</sup> Ed.,2017, 5220-B
															Continue



MoEF&CC (GOI) Recognized Environmental Laboratory under the EPA-1986 (12.01.2020 to17.03.2023) QCI-NABET Accredited EIA Consultant Organization GPCB Recognized Environmental Auditor (Schedule-II) ISO 9001:2015 Certified Company

ISO 45001:2018 Certified Company

### RESULTS OF MARINE WATER [M4 JUNA BANOT DETECTEDAR N 22°47'577" E 069°43'620"]

SR.	TEST	UNIT	ОСТОВІ	ER-2022	NOVEME	BER-2022	DECEMB	ER-2022	JANUAI	RY-2023	FEBRUA	RY-2023	MARCI	H-2023	TEST METHOD
NO.	PARAMETE RS		SURFACE	воттом	SURFACE	воттом	SURFACE	воттом	SURFACE	воттом	SURFACE	воттом	SURFACE	воттом	
Α								Phytopla	ankton						
1.	Chlorophyll	mg/m³	2.69	2.78	3.65	2.78	3.2	3.11	2.98	2.87	3.01	2.96	2.58	2.48	APHA (23rd Ed. 2017)10200 H
2.	Phaeophyti n	mg/m³	1.32	0.69	1.25	0.89	0.99	1.56	0.87	1.45	1.23	1.84	1.47	1.86	APHA (23rd Ed. 2017)10200 H
3.	Cell Count	No. x 10³/L	111	110	125	128	127	149	124	152	146	169	123	176	APHA (23rd Ed. 2017)10200 F
4	Name of Group		Pinnulari a	Pleurosig ma	Coscinod iscus	Ceratium	Coscinod iscus	Diploneis	Coscinod iscus	Diploneis	Coscinod iscus	Coscinodi scus	Ceratium	Coscinodi scus	APHA (23rd Ed. 2017)10200 F
	Number and name		Thalassio nema	Cyclotell a	Diploneis	Diploneis	Diploneis	Rhizosole nia	Diploneis	Rhizosole nia	Diploneis	Thalassio nema	Diploneis	Thalassio nema	
	of group species of		Navicula	Biddulph ia	Rhizosol enia	Odentell a	Rhizosol enia	Nitzschia	Rhizosol enia	Nitzschia	Rhizosol enia	Rhizosole nia	Odentell a	Rhizosole nia	
	each group		Thallassi osira	Skeleton ema	Dinophys is	Gramma tophora	Dinophys is	Thalassio thrix	Dinophys is	Thalassio thrix	Dinophys is	Dinophys is	Gramma tophora	Dinophys is	
			Skeleton	Thallassi	Thalassio	Melosira	Thalassio	Pleurosig	Thalassio	Pleurosig	Thalassio	Skeleton	Melosira	Skeleton	
			ета	osira	nema		nema	ma	nema	ma	nema	ета		ета	

В						Zooplankton			
1	Abudance(	noX103	39	60	74	75	66	74	APHA (23rd Ed.
	Population )	/ 100 m3							2017)10200 G
2	, Name of	_	Crustacean Larvae	Decapoda					
	Group		Egg(Fish and	Copepods					
	Number		Shrimps)	Shrimps)	Shrimps)	Shrimps)	Shrimps)		
	and name		Copepods	Copepods	Copepods	Copepods	Copepods	Crustacean Larvae	
	of group		Crustacean	Crustacean	Crustacean	Crustacean	Crustacean	Crustacean	
	species of each group		Bivalve Larvae	Oikoplura					
3	Total	ml/100	15.63	15.96	15.64	15.64	16.52	15.89	
	Biomass	m <sup>3</sup>							



MoEF&CC (GOI) Recognized Environmental Laboratory under the EPA-1986 (12.01.2020 to17.03.2023) QCI-NABET Accredited EIA Consultant Organization GPCB Recognized Environmental Auditor (Schedule-II) ISO 9001:2015 Certified Company

ISO 45001:2018 Certified Company

#### RESULTS OF MARINE WATER [M4 JUNA BANOT DETECTEDAR N 22°47'577" E 069°43'620"]

SR.	TEST	UNIT	OCTOBE	R-2022	NOVEMBER-	2022	DECEMBER-20	22	JANUARY-2023	FEBF	RUARY-2023	MAR	CH-2023	TEST METHOD
NO.	PARAMETERS		SURFACE	BOTTOM	SURFACE	BOTTOM	SURFACE	BOTTON	1 SURFACE	BOTTOM	SURFACE	BOTTOM		
С								М	icrobiological					
1	<b>Total Bacterial</b>	CFU/ml	194	4	194		222		220		250		262	APHA 23 <sup>rd</sup>
	Count													Ed.2017,9215-C
2	<b>Total Coliform</b>	/100ml	30		30		40		38		42		52	APHA 23 <sup>rd</sup>
														Ed.2017,9222-B
3	E.coli	/100ml	22		22		31		33		22		36	IS :15185:2016
4	Enterococcus	/100ml	19		19		22		30		10		26	IS:15186:2002
5	Salmonella	/100ml	Abse	ent	Absent	:	Absent		Absent		Absent	At	osent	IS:15187:2016
6	Shigella	/100ml	Abse	ent	Absent	:	Absent		Absent		Absent	Ak	osent	APHA 23 <sup>rd</sup>
														Ed.2017,9260-E
7	Vibrio	/100ml	Abse	ent	Absent	:	Absent		Absent		Absent	Ak	osent	IS: 5887 (Part
														V):1976

Perel

Mr. Nilesh Patel Sr. Chemist



Mr. Nitin Tandel Technical Manager



MoEF&CC (GOI) Recognized Environmental Laboratory under the EPA-1986 (12.01.2020 to17.03.2023) QCI-NABET Accredited EIA Consultant Organization GPCB Recognized Environmental Auditor (Schedule-II)

ISO 9001:2015 Certified Company

ISO 45001:2018 Certified Company

# RESULTS OF SEDIMENT ANALYSIS [M4 JUNA BANOT DETECTEDAR N 22°47'577" E 069°43'620"]

SR.	TEST	UNIT	OCTOBER-2022	NOVEMBER-2022	DECEMBER-2022	JANUARY-2023	FEBRUARY-2023	MARCH-2023	TEST METHOD
NO.	PARAMETERS		SEDIMENT	SEDIMENT	SEDIMENT	SEDIMENT	SEDIMENT	SEDIMENT	
1.	Organic Matter	%	0.86	0.74	0.62	0.59	0.54	0.57	IS: 2720 (Part 22):1972 RA.2015, Amds.1
2.	Phosphorus as P	µg/g	580.4	538.4	546.7	534	552.4	562.4	IS: 10158 :1982, RA.2009 Method B
3.	Texture		Sandy	Sandy	Sandy	Sandy	Sandy	Sandy	Lab SOP No. UERL/CHM/LTM/108
4.	Petroleum Hydrocarbon	µg/g	N.D.	N.D.	N.D.	N.D.	N.D.	N.D.	APHA 23rd ED,2017,5520 F
5.0	Heavy Metals								
5.1	Aluminum as Al	%	3.52	3.62	3.69	3.62	3.74	3.92	IS3025(Part 55)2003
5.2	Total Chromium as Cr+3	µg/g	110.4	114.5	118.6	104	112	124.2	EPA 3050B/7190 (Extraction &Analytical Method): 1986
5.3	Manganese as Mn	µg/g	539.4	540.9	551.2	548.5	550.4	562.8	EPA 3050B/7460 (Extraction &Analytical Method): 1986
5.4	Iron as Fe	%	4.11	4.06	4.11	4.06	4.09	3.89	EPA 3050B/7380 (Extraction &Analytical Method): 1986
5.5	Nickel as Ni	µg/g	38.64	41.11	46.21	44.02	44.52	42.15	EPA 3050B/7520 (Extraction &Analytical Method): 1986
5.6	Copper as Cu	µg/g	42.61	44.25	46.33	48.26	51.24	48.65	EPA 3050B /7210 (Extraction &Analytical Method):1986
5.7	Zinc as Zn	µg/g	84.21	81.36	89.45	88.05	82.54	80.28	EPA 3050B/7950 (Extraction &Analytical Method): 1986
5.8	Lead as Pb	µg/g	2.56	2.46	2.42	2.51	2.42	2.28	EPA 3050B /7420 (Extraction &Analytical Method):1986
5.9	Mercury as Hg	µg/g	BDL	BDL	BDL	BDL	BDL	BDL	EPA 7471B (Extraction &Analytical Method) :2007



MoEF&CC (GOI) Recognized Environmental Laboratory under the EPA-1986 (12.01.2020 to17.03.2023) QCI-NABET Accredited EIA Consultant Organization GPCB Recognized Environmental Auditor (Schedule-II) ISO 9001:2015 Certified Company

ISO 45001:2018 Certified Company

#### RESULTS OF SEDIMENT ANALYSIS [M4 JUNA BANOT DETECTEDAR N 22°47'577" E 069°43'620"]

SR.	TEST	UNIT	OCTOBER-2022	NOVEMBER-2022	DECEMBER-2022	JANUARY-2023	FEBRUARY-2023	MARCH-2023	TEST METHOD
NO.	PARAMETERS		SEDIMENT	SEDIMENT	SEDIMENT	SEDIMENT	SEDIMENT	SEDIMENT	
D					Benth	ic Organisms			
1	Macrobenthos		Polychates	Polychates	Foraminiferan	Foraminiferan	Foraminiferan	Decapods Larvae	APHA (23rd Ed.
			Gastropods	Gastropods	Gastropods	Gastropods	Gastropods	Isopods	2017)10500 C
			Isopods	Isopods	Isopods	Isopods	Isopods	Amphipods	
			Sipunculids	Sipunculids	Sipunculids	Sipunculids	Sipunculids	Sipunculids	
2	MeioBenthos		Herpectacoids	Herpectacoids	Herpectacoids	Herpectacoids	Decapods Larvae	Foraminiferan	
			Polychates	Polychates	Polychates	Polychates	Polychates	Herpectacoids	
3	Population	no/m <sup>2</sup>	300	328	286	301	295	325	

Perel

Mr. Nilesh Patel Sr. Chemist



Mr. Nitin Tandel Technical Manager



MoEF&CC (GOI) Recognized Environmental Laboratory under the EPA-1986 (12.01.2020 to17.03.2023) QCI-NABET Accredited EIA Consultant Organization GPCB Recognized Environmental Auditor (Schedule-II) ISO 9001:2015 Certified Company

ISO 45001:2018 Certified Company

# RESULTS OF MARINE WATER [M5 TOWARDS WESTERN SIDE OF EAST PORT - N 22°46'041" E 069°47'296"]

NO. 1.	PARAMETERS					BER-2022		ER-2022	JANOA	RY-2023	LDHOA	RY-2023		H-2023	TEST METHOD
1.			SURFACE	BOTTOM	SURFACE	BOTTOM	SURFACE	BOTTOM	SURFACE	BOTTOM	SURFACE	BOTTOM	SURFACE	BOTTOM	
	рН		8.19	8.09	8.21	8.11	8.19	8.1	8.15	8.02	8.21	7.98	8.24	7.88	IS 3025 (Part11)1983
2.	Temperature	° <b>C</b>	30.3	30.2	30	29.9	29.8	29.7	29.7	29.6	29.8	29.7	30	29.8	IS 3025 (Part 9)1984
3.	Total Suspended Solids	mg/L	144	126	134	122	128	112	146	116	132	118	102	92	APHA 23 <sup>rd</sup> Ed.,2017,2540- D
4.	BOD (3 Days @ 27°C)	mg/L	2.8	BDL	2.7	BDL	2.9	BDL	3.4	BDL	2.8	BDL	2.6	BDL	IS 3025(Part 44)1993Amd.01
5.	Dissolved Oxygen	mg/L	6.32	6.12	6.2	6.1	6.1	6	6.3	6.1	6.3	6.19	6.13	5.93	APHA 23 <sup>rd</sup> Ed.,2017,4500-O, B
6.	Salinity	ppt	35.49	35.98	35.64	36.24	35.82	36.34	35.44	35.89	35.64	36.08	36.11	36.72	By Calculation
7.	Oil & Grease	mg/L	BDL	BDL	BDL	BDL	BDL	BDL	BDL	BDL	BDL	BDL	BDL	BDL	IS 3025(Part39)1991, Amd.2
8.	Nitrate as NO <sub>3</sub>	µmol/L	2.8	2.67	2.93	2.37	2.8	2.59	2.59	3.66	2.76	2.59	2.84	2.76	APHA 23 <sup>rd</sup> Ed., 2017,4500 NO3-B
9.	Nitrite as NO <sub>2</sub>	µmol/L	0.414	0.379	0.241	0.198	0.362	0.345	0.259	0.328	0.379	0.276	0.474	0.431	APHA 23 <sup>rd</sup> Ed.,2017,4500NO <sub>2</sub> B
10.	Ammonical Nitrogen as NH₃	μmol/L	3.28	3.23	3.32	3.1	2.8	2.5	3.84	3.79	2.32	1.56	2.93	2.76	APHA 23 <sup>rd</sup> Ed., 2017,4500- NH3 B
11.	Phosphates as PO <sub>4</sub>	µmol/L	BDL	BDL	BDL	BDL	BDL	BDL	BDL	BDL	0.6	BDL	0.78	0.69	APHA 23 <sup>rd</sup> Ed.,2017,4500-P, D
12.	Total Nitrogen	µmol/L	6.494	6.279	6.491	5.668	5.962	5.435	6.689	7.778	5.459	4.426	6.244	5.951	APHA 23 <sup>rd</sup> Ed., 2017,4500 NH3 - B
13.	Petroleum Hydrocarbon	μg/L	N.D.	N.D.	N.D.	N.D.	N.D.	N.D.	N.D.	N.D.	N.D.	N.D.	N.D.	N.D.	APHA 23 <sup>rd</sup> ED,2017,5520 F
14.	Total Dissolved Solids	mg/L	35980	36588	35868	36452	36002	36444	35266	36020	35348	36244	35800	36520	APHA 23 <sup>rd</sup> Ed.,2017, 2540- C
15.	COD	mg/L	20.04	8.02	20.78	8.31	16.06	12.05	24.12	12.06	20.16	16.13	24.17	20.14	APHA 23 <sup>rd</sup> Ed.,2017, 5220-B



MoEF&CC (GOI) Recognized Environmental Laboratory under the EPA-1986 (12.01.2020 to17.03.2023) QCI-NABET Accredited EIA Consultant Organization GPCB Recognized Environmental Auditor (Schedule-II) ISO 9001:2015 Certified Company

ISO 45001:2018 Certified Company

#### RESULTS OF MARINE WATER [M5 TOWARDS WESTERN SIDE OF EAST PORT - N 22°46'041" E 069°47'296"]

SR.	TEST	UNIT	ОСТОВІ	ER-2022	NOVEME	BER-2022	DECEMB	ER-2022	JANUA	RY-2023	FEBRUA	RY-2023	MARC	H-2023	TEST METHOD
NO.	PARAMETE RS		SURFACE	воттом	SURFACE	воттом	SURFACE	воттом	SURFACE	воттом	SURFACE	воттом	SURFACE	воттом	
Α									Phytopl	ankton					
1.	Chlorophyll	mg/m <sup>3</sup>	3.14	2.87	2.69	2.87	3.11	2.87	2.87	2.65	2.58	3.23	3.11	2.68	APHA (23rd Ed. 2017)10200 H
2.	Phaeophyti n	mg/m³	0.85	0.85	1.11	0.36	2.22	1.33	1.89	1.32	1.59	2.56	1.36	2.56	APHA (23rd Ed. 2017)10200 H
3.	Cell Count	No. x 10³/L	101	96	130	86	175	123	167	119	143	178	132	146	APHA (23rd Ed. 2017)10200 F
4	Name of Group		Pinnularia	Grammat ophora	Pinnularia	Ceratium	Navicula	Nitzschia	Navicula	Nitzschia	Ceratium	Nitzschia	Ceratium	Pleurosig ma	APHA (23rd Ed. 2017)10200 F
	Number and name		Biddulphi a	Rhizosole nia	Biddulphi a	Pinnularia	Fragillaria	Grammat ophora	Fragillaria	Grammat ophora	Diploneis	Grammat ophora	Diploneis	Cyclotella	
	of group		Navicula	Nitzschia	Navicula	Odontella	Thalassiot hrix	Diploneis	Thalassiot hrix	Diploneis	Odentella	Diploneis	Odentella	Biddulphi a	
	species of each group		Thallassio sira	Thallassio sira	Thallassio sira	Thalassiot hrix	Grammat ophora	Thalassiot hrix	Grammat ophora	Thalassiot hrix	Grammat ophora	Thalassiot hrix	Grammat ophora	Skeletone ma	
			Skeletone ma	Pleurosig ma	Skeletone ma	Thallassio sira	Surirella	Pleurosig ma	Surirella	Pleurosig ma	Melosira	Pleurosig ma	Melosira	Thallassio sira	

В						Zooplankton			
1	Abudance(	noX103	63	48	50	54	48	55	APHA (23rd Ed.
	Population	/ 100							2017)10200 G
	)	m3							
2	Name of		Copepods nauplii	Egg(Fish and					
	Group			Shrimps)	Shrimps)	Shrimps)	Shrimps)	Shrimps)	
	Number		Oikoplura	Oikoplura	Oikoplura	Oikoplura	Decapoda	Oikoplura	
	and name		Crustacean Larvae	Copepods nauplii					
	of group		Crustacean	Crustacean	Crustacean	Crustacean	Crustacean	Crustacean	
	species of		Bivalve Larvae	Bivalve Larvae	Bivalve Larvae	Bivalve Larvae	Bivalve Larvae	Bivalve Larvae	
	each group								
3	Total	ml/100	17.54	16.35	14.88	14.88	15.68	16.23	
	Biomass	m³							

Continue...

#### RESULTS OF MARINE WATER [M5 TOWARDS WESTERN SIDE OF EAST PORT - N 22°46'041" E 069°47'296"]

Page No. I 22 of 76



	&CC (GOI) R itory under the Ef				QCI-NABET Consultan				cognized Envir r (Sched			SO 9001: ertified Con		ISO 4500 Certified Co	01:2018 ompany
SR.	TEST	UNIT	OCTOBE	R-2022	NOVEMBER	-2022	DECEMBER-20	22	JANUARY-2	)23	FEBR	UARY-2023	MAR	CH-2023	TEST METHOD
NO.	PARAMETERS		SURFACE	BOTTOM	SURFACE	вотто	M SURFACE	BOTT	OM SURFAC	E BO	оттом	SURFACE	BOTTOM		
С	·								Microbiologica						
1	Total Bacterial Count	CFU/ml	19	0	216		256		254			178		196	APHA 23 <sup>rd</sup> Ed.2017,9215-
2	Total Coliform	/100ml	36	;	30		65		70			56		63	APHA 23 <sup>rd</sup> Ed.2017,9222-
3	E.coli	/100ml	27	'	17		41		45			49		42	IS :15185:2016
4	Enterococcus	/100ml	15	i –	10		19		21			29		22	IS:15186:2002
5	Salmonella	/100ml	Abse	ent	Absent	:	Absent		Absent			Absent	A	osent	IS:15187:2016
6	Shigella	/100ml	Abse	ent	Absent		Absent		Absent			Absent	A	osent	APHA 23 <sup>rd</sup> Ed.2017,9260-
7	Vibrio	/100ml	Abse	ent	Absent	:	Absent		Absent			Absent	A	osent	IS: 5887 (Part

Perel

Mr. Nilesh Patel Sr. Chemist



V):1976

Mr. Nitin Tandel Technical Manager



MoEF&CC (GOI) Recognized Environmental Laboratory under the EPA-1986 (12.01.2020 to17.03.2023) QCI-NABET Accredited EIA Consultant Organization GPCB Recognized Environmental Auditor (Schedule-II)

ISO 9001:2015 Certified Company

ISO 45001:2018 Certified Company

# RESULTS OF SEDIMENT ANALYSIS [M5 TOWARDS WESTERN SIDE OF EAST PORT - N 22°46'041" E 069°47'296"]

SR.	TEST	UNIT	OCTOBER-2022	NOVEMBER-2022	DECEMBER-2022	JANUARY-2023	FEBRUARY-2023	MARCH-2023	TEST METHOD
NO.	PARAMETERS		SEDIMENT	SEDIMENT	SEDIMENT	SEDIMENT	SEDIMENT	SEDIMENT	
1.	Organic Matter	%	0.56	0.52	0.48	0.41	0.46	0.54	IS: 2720 (Part 22):1972 RA.2015, Amds.1
2.	Phosphorus as P	µg/g	562.8	544.2	536.6	505.4	510.2	521.4	IS: 10158 :1982, RA.2009 Method B
3.	Texture		Sandy	Sandy	Sandy	Sandy	Sandy	Sandy	Lab SOP No. UERL/CHM/LTM/108
4.	Petroleum Hydrocarbon	µg/g	N.D.	N.D.	N.D.	N.D.	N.D.	N.D.	APHA 23rd ED,2017,5520 F
5.0	Heavy Metals								
5.1	Aluminum as Al	%	3.68	3.71	3.78	3.81	3.89	3.96	IS3025(Part 55)2003
5.2	Total Chromium as Cr+3	µg/g	68.4	69.5	74.8	78.4	80.2	84.4	EPA 3050B/7190 (Extraction &Analytical Method): 1986
5.3	Manganese as Mn	µg/g	448.6	456.6	470.4	501.2	520.2	522.7	EPA 3050B/7460 (Extraction &Analytical Method): 1986
5.4	Iron as Fe	%	3.54	3.63	3.75	3.81	3.88	4.06	EPA 3050B/7380 (Extraction &Analytical Method): 1986
5.5	Nickel as Ni	µg/g	44.67	45.58	42.64	44.25	45.28	41.39	EPA 3050B/7520 (Extraction &Analytical Method): 1986
5.6	Copper as Cu	µg/g	34.59	35.12	38.42	40.14	42.16	46.36	EPA 3050B /7210 (Extraction &Analytical Method):1986
5.7	Zinc as Zn	µg/g	84.56	85.24	89.42	80.28	82.24	80.33	EPA 3050B/7950 (Extraction &Analytical Method): 1986
5.8	Lead as Pb	µg/g	2.54	2.62	2.56	2.64	2.53	2.46	EPA 3050B /7420 (Extraction &Analytical Method):1986
5.9	Mercury as Hg	µg/g	BDL	BDL	BDL	BDL	BDL	BDL	EPA 7471B (Extraction &Analytical Method) :2007



MoEF&CC (GOI) Recognized Environmental Laboratory under the EPA-1986 (12.01.2020 to17.03.2023) QCI-NABET Accredited EIA Consultant Organization GPCB Recognized Environmental Auditor (Schedule-II) ISO 9001:2015 Certified Company

ISO 45001:2018 Certified Company

#### RESULTS OF SEDIMENT ANALYSIS [M5 TOWARDS WESTERN SIDE OF EAST PORT - N 22°46'041" E 069°47'296"]

SR.	TEST	UNIT	OCTOBER-2022	NOVEMBER-2022	DECEMBER-2022	JANUARY-2023	FEBRUARY-2023	MARCH-2023	TEST METHOD
NO.	PARAMETERS		SEDIMENT	SEDIMENT	SEDIMENT	SEDIMENT	SEDIMENT	SEDIMENT	
D						Benthic Organisms	S		
1	Macrobenthos		Amphipods	Amphipods	Amphipods	Amphipods	Amphipods	Polychates	APHA (23rd Ed.
			Sipunculids	Sipunculids	Polychates	Polychates	Sipunculids	Gastropods	2017)10500 C
			Isopods	Isopods	Isopods	Isopods	Isopods	Isopods	
			Gastropods	Gastropods	Gastropods	Gastropods	Gastropods	Sipunculids	
2	MeioBenthos		Decapods Larvae	Decapods Larvae	Decapods Larvae	Decapods Larvae	Decapods Larvae	Herpectacoids	
			Herpectacoids	Herpectacoids	Herpectacoids	Herpectacoids	Herpectacoids	Polychates	
3	Population	no/m²	328	360	360	362	301	365	

Perel

Mr. Nilesh Patel Sr. Chemist



Mr. Nitin Tandel Technical Manager



MoEF&CC (GOI) Recognized Environmental Laboratory under the EPA-1986 (12.01.2020 to17.03.2023) QCI-NABET Accredited EIA Consultant Organization GPCB Recognized Environmental Auditor (Schedule-II) ISO 9001:2015 Certified Company

ISO 45001:2018 Certified Company

# RESULTS OF MARINE WATER [M7 EAST PORT N 22°47'120" E 069°47'110"]

SR.	TEST	UNIT	ОСТОВ	ER-2022	NOVEME	BER-2022	DECEMB	BER-2022	JANUAI	RY-2023	FEBRUA	RY-2023	MARC	H-2023	
NO.	PARAMETERS		SURFACE	BOTTOM	SURFACE	BOTTOM	SURFACE	BOTTOM	SURFACE	BOTTOM	SURFACE	BOTTOM	SURFACE	BOTTOM	TEST METHOD
1.	рН		8.24	8.08	8.16	8.11	8.19	8.06	8.14	7.94	8.18	8.06	8.14	7.74	IS 3025 (Part11)1983
2.	Temperature	°C	30.2	30.1	29.9	29.8	29.7	29.6	29.6	29.5	29.7	29.6	30	29.8	IS 3025 (Part 9)1984
3.	Total Suspended Solids	mg/L	148	128	134	106	130	112	124	108	144	118	162	148	APHA 23 <sup>rd</sup> Ed.,2017,2540- D
4.	BOD (3 Days @ 27°C)	mg/L	2.9	BDL	2.8	BDL	2.9	BDL	3.2	BDL	3.1	BDL	2.4	BDL	IS 3025(Part 44)1993Amd.01
5.	Dissolved Oxygen	mg/L	6.22	6.02	6	5.9	5.9	5.7	6.2	5.99	6.19	6.09	6.03	5.83	APHA 23 <sup>rd</sup> Ed.,2017,4500-O, B
6.	Salinity	ppt	35.32	36.04	35.84	36.19	35.76	36.21	35.34	35.56	35.38	35.97	35.94	36.51	By Calculation
7.	Oil & Grease	mg/L	BDL	BDL	BDL	BDL	BDL	BDL	BDL	BDL	BDL	BDL	BDL	BDL	IS 3025(Part39)1991, Amd. 2
8.	Nitrate as NO <sub>3</sub>	µmol/L	2.72	2.67	3.45	3.02	2.76	2.59	3.23	2.37	3.44	2.59	2.76	2.32	APHA 23 <sup>rd</sup> Ed., 2017,4500 NO3-B
9.	Nitrite as NO <sub>2</sub>	µmol/L	0.379	0.362	0.302	0.276	0.379	0.276	0.345	0.302	0.344	0.293	0.379	0.431	APHA 23 <sup>rd</sup> Ed.,2017,4500NO <sub>2</sub> B
10.	Ammonical Nitrogen as NH <sub>3</sub>	µmol/L	3.45	3.36	3.19	2.84	2.32	1.56	3.62	3.28	3.83	2.75	3.19	3.02	APHA 23 <sup>rd</sup> Ed., 2017,4500- NH3 B
11.	Phosphates as PO <sub>4</sub>	µmol/L	BDL	BDL	BDL	BDL	BDL	BDL	0.52	BDL	0.86	0.78	1.29	1.12	APHA 23 <sup>rd</sup> Ed.,2017,4500-P, D
12.	Total Nitrogen	µmol/L	6.549	6.392	6.942	6.136	5.459	4.426	7.195	5.952	7.614	5.633	6.329	5.771	APHA 23 <sup>rd</sup> Ed., 2017,4500 NH3 - B
13.	Petroleum Hydrocarbon	μg/L	N.D.	N.D.	N.D.	N.D.	N.D.	N.D.	N.D.	N.D.	N.D.	N.D.	N.D.	N.D.	APHA 23 <sup>rd</sup> ED,2017,5520 F
14.	Total Dissolved Solids	mg/L	36110	35614	35718	36214	35894	36338	36288	36582	36324	36842	37210	37840	APHA 23 <sup>rd</sup> Ed.,2017, 2540- C
15.	COD	mg/L	16.03	12.02	37.4	29.09	24.1	20.08	20.1	16.08	32.26	20.16	36.25	24.17	APHA 23 <sup>rd</sup> Ed.,2017, 5220-B



MoEF&CC (GOI) Recognized Environmental Laboratory under the EPA-1986 (12.01.2020 to17.03.2023) GPCB Recognized Environmental Auditor (Schedule-II) ISO 9001:2015 Certified Company

ISO 45001:2018 Certified Company

## RESULTS OF MARINE WATER [M7 EAST PORT N 22°47'120" E 069°47'110"]

SR.	TEST	UNIT	ОСТОВ	R-2022	NOVEME	BER-2022	DECEMB	ER-2022	JANUA	RY-2023	FEBRUA	RY-2023	MARC	H-2023	TEST METHOD
NO.	PARAMETE RS		SURFACE	воттом	SURFACE	воттом	SURFACE	воттом	SURFACE	воттом	SURFACE	воттом	SURFACE	воттом	
Α									Phytopl	ankton					
1.	Chlorophyll	mg/m <sup>3</sup>	2.87	2.89	2.87	3.69	3.25	3.25	3.24	2.8	3.11	3.68	2.78	2.58	APHA (23rd Ed. 2017)10200 H
2.	Phaeophyti n	mg/m <sup>3</sup>	0.78	1.95	0.74	2.48	1.56	1.75	1.45	1.8	2.13	2.21	1.58	2.36	APHA (23rd Ed. 2017)10200 H
3.	Cell Count	No. x 10³/L	90	125	121	142	147	168	140	155	176	93	125	100	APHA (23rd Ed. 2017)10200 F
4	Name of Group		Coscinodis cus	Coscinodis cus	Coscinodis cus	Surirella	Ceratium	Grammat ophora	Ceratium	Grammat ophora	Thalassiot hrix	Odentella	Grammat ophora	Grammat ophora	APHA (23rd Ed. 2017)10200 F
	Number and name		Diploneis	Diploneis	Diploneis	Thalassiot hrix	Diploneis	Melosira	Diploneis	Melosira	Surirella	Rhizosole nia	Rhizosole nia	Rhizosole nia	,
	of group		Rhizosole nia	Rhizosole nia	Rhizosole nia	Navicula	Odentella	Odentella	Odentella	Odentella	Navicula	Coscinodis cus	Nitzschia	Nitzschia	
	species of		Dinophysi	Dinophysi	Dinophysi	Skeletone	Grammat	Pinnularia	Grammat	Pinnularia	Thallassio	Grammat	Thallassio	Thallassio	
	each group		S	S	S	ma	ophora		ophora		sira	ophora	sira	sira	
			Thalassio	Thalassion	Thalassio	Thallassio	Melosira	Pleurosig	Melosira	Pleurosig	Skeletone	Thallassio	Pleurosig	Pleurosig	
			nema	ema	nema	sira		ma		ma	ma	sira	ma	ma	

В					Zoopla	nkton			
1	Abudance( Population )	noX103 / 100 m3	50	38	44	52	57	59	APHA (23rd Ed. 2017)10200 G
2	Name of Group		Egg(Fish and Shrimps)	Crustacean Larvae	Crustacean Larvae	Crustacean Larvae	Copepods nauplii	Crustacean Larvae	
	Number and name		Oikoplura	Egg(Fish and Shrimps)	Egg(Fish and Shrimps)	Egg(Fish and Shrimps)	Crustacean Larvae	Egg(Fish and Shrimps)	
	of group		Copepods nauplii	Copepods	Copepods	Copepods	Oikoplura	Copepods	
	species of		Crustacean	Crustacean	Crustacean	Crustacean	Bivalve Larvae	Crustacean	
	each group		Bivalve Larvae	Bivalve Larvae	Bivalve Larvae	Bivalve Larvae	Oikoplura	Bivalve Larvae	
3	Total Biomass	ml/100 m <sup>3</sup>	15.78	15.28	16.89	16.89	15.55	17.23	



MoEF&CC (GOI) Recognized Environmental Laboratory under the EPA-1986 (12.01.2020 to17.03.2023) QCI-NABET Accredited EIA Consultant Organization GPCB Recognized Environmental Auditor (Schedule-II) ISO 9001:2015 Certified Company

ISO 45001:2018 Certified Company

#### RESULTS OF MARINE WATER [M7 EAST PORT N 22°47'120" E 069°47'110"]

SR.	TEST	UNIT	OCTOBE	R-2022	NOVEMBER-	2022	DECEMBER-20	22	JANUARY-2023	FEB	RUARY-2023	MAR	CH-2023	TEST METHOD
NO.	PARAMETERS		SURFACE	BOTTOM	SURFACE	BOTTON	1 SURFACE	вотто	M SURFACE	BOTTOM	SURFACE	BOTTOM		
С								Ν	/licrobiological					
1	<b>Total Bacterial</b>	CFU/ml	250	)	184		242		240		290		244	APHA 23 <sup>rd</sup>
	Count													Ed.2017,9215-C
2	Total Coliform	/100ml	36		33		36		40		55		36	APHA 23 <sup>rd</sup>
														Ed.2017,9222-B
3	E.coli	/100ml	29		29		29		31		41		25	IS :15185:2016
4	Enterococcus	/100ml	18		19		21		22		32		16	IS:15186:2002
5	Salmonella	/100ml	Abse	nt	Absent		Absent		Absent		Absent	At	osent	IS:15187:2016
6	Shigella	/100ml	Abse	nt	Absent		Absent		Absent		Absent	Ab	osent	APHA 23 <sup>rd</sup>
														Ed.2017,9260-E
7	Vibrio	/100ml	Abse	nt	Absent		Absent		Absent		Absent	Ab	sent	IS: 5887 (Part
														V):1976

Perel

Mr. Nilesh Patel Sr. Chemist



Mr. Nitin Tandel Technical Manager



MoEF&CC (GOI) Recognized Environmental Laboratory under the EPA-1986 (12.01.2020 to17.03.2023) QCI-NABET Accredited EIA Consultant Organization GPCB Recognized Environmental Auditor (Schedule-II) ISO 9001:2015 Certified Company

ISO 45001:2018 Certified Company

# RESULTS OF MARINE WATER [M8 RIGHT SIDE OF BOCHA CREEK N 22°45'987" E 069°43'119"]

SR.	TEST	UNIT	ОСТОВІ	ER-2022	NOVEME	BER-2022	DECEMB	BER-2022	JANUAF	RY-2023	FEBRUA	RY-2023	MARC	H-2023	
NO.	PARAMETERS		SURFACE	BOTTOM	SURFACE	BOTTOM	SURFACE	BOTTOM	SURFACE	BOTTOM	SURFACE	BOTTOM	SURFACE	BOTTOM	TEST METHOD
1.	рН		8.18	7.98	8.22	8.12	8.18	8.07	8.21	8.12	8.19	8.11	8.28	8.04	IS 3025 (Part11)1983
2.	Temperature	°C	30.2	30.1	30	29.9	29.6	29.5	29.5	29.4	29.8	29.7	30	29.8	IS 3025 (Part 9)1984
3.	Total Suspended Solids	mg/L	118	104	124	112	130	116	152	114	146	124	128	120	APHA 23 <sup>rd</sup> Ed.,2017,2540- D
4.	BOD (3 Days @ 27°C)	mg/L	3.1	BDL	3	BDL	2.8	BDL	3.1	BDL	2.9	BDL	2.8	BDL	IS 3025(Part 44)1993Amd.01
5.	Dissolved Oxygen	mg/L	6.12	5.92	5.8	5.7	5.9	5.7	6.1	5.89	6.09	5.99	5.93	5.73	APHA 23 <sup>rd</sup> Ed.,2017,4500-O, B
6.	Salinity	ppt	35.64	36.12	35.61	36.24	36.82	36.19	36.12	36.32	35.86	36.17	36.18	36.74	By Calculation
7.	Oil & Grease	mg/L	BDL	BDL	BDL	BDL	BDL	BDL	BDL	BDL	BDL	BDL	BDL	BDL	IS 3025(Part39) 1991, Amd. 2
8.	Nitrate as NO <sub>3</sub>	µmol/L	2.54	2.5	2.49	2.32	2.8	2.37	2.33	2.24	3.45	2.8	2.84	2.59	APHA 23 <sup>rd</sup> Ed., 2017,4500 NO3-B
9.	Nitrite as NO <sub>2</sub>	µmol/L	0.431	0.414	0.259	0.215	0.259	0.189	0.379	0.362	0.345	0.276	0.56	0.517	APHA 23 <sup>rd</sup> Ed.,2017,4500NO <sub>2</sub> B
10.	Ammonical Nitrogen as NH <sub>3</sub>	μmol/L	3.1	3.02	2.28	2.16	4.05	3.83	3.4	3.36	3.28	3.1	3.36	3.1	APHA 23 <sup>rd</sup> Ed., 2017,4500- NH3 B
11.	Phosphates as PO <sub>4</sub>	µmol/L	BDL	BDL	BDL	BDL	BDL	BDL	BDL	BDL	0.65	BDL	BDL	BDL	APHA 23 <sup>rd</sup> Ed.,2017,4500-P, D
12.	Total Nitrogen	µmol/L	6.071	5.934	5.029	4.695	7.109	6.389	6.109	5.962	7.075	6.176	6.76	6.207	APHA 23 <sup>rd</sup> Ed., 2017,4500 NH3 - B
13.	Petroleum Hydrocarbon	μg/L	N.D.	N.D.	N.D.	N.D.	N.D.	N.D.	N.D.	N.D.	N.D.	N.D.	N.D.	N.D.	APHA 23 <sup>rd</sup> ED,2017,5520 F
14.	Total Dissolved Solids	mg/L	36218	36684	36188	36522	36124	36514	35620	36080	35760	36240	36300	37050	APHA 23 <sup>rd</sup> Ed.,2017, 2540- C
15.	COD	mg/L	24.05	20.04	33.25	24.94	24.1	16.06	28.14	24.12	28.22	24.19	32.22	28.2	APHA 23 <sup>rd</sup> Ed.,2017, 5220-B



MoEF&CC (GOI) Recognized Environmental Laboratory under the EPA-1986 (12.01.2020 to17.03.2023) QCI-NABET Accredited EIA Consultant Organization GPCB Recognized Environmental Auditor (Schedule-II) ISO 9001:2015 Certified Company

ISO 45001:2018 Certified Company

# RESULTS OF MARINE WATER [M8 RIGHT SIDE OF BOCHA CREEK N 22°45'987" E 069°43'119"]

SR.	TEST	UNIT	ОСТОВ	R-2022	NOVEME	3ER-2022	DECEMB	ER-2022	JANUAI	RY-2023	FEBRUA	RY-2023	MARC	H-2023	TEST METHOD
NO.	PARAMETE RS		SURFACE	BOTTOM	SURFACE	BOTTOM	SURFACE	BOTTOM	SURFACE	BOTTOM	SURFACE	BOTTOM	SURFACE	BOTTOM	
Α									Phytopl	ankton					
1.	Chlorophyll	mg/m <sup>3</sup>	2.36	2.36	3.25	2.14	2.96	2.77	3.11	2.78	2.65	2.87	2.45	3.14	APHA (23rd Ed. 2017)10200 H
2.	Phaeophyti n	mg/m <sup>3</sup>	1.86	0.75	0.95	0.89	1.11	1.28	0.98	1.32	1.12	1.66	1.69	2.13	APHA (23rd Ed. 2017)10200 H
3.	Cell Count	No. x 10³/L	120	142	135	128	163	86	170	95	162	120	122	175	APHA (23rd Ed. 2017)10200 F
4	Name of		Grammat	Rhizosole	Thalassiot	Rhizosole	Coscinodis	Skeletone	Coscinodis	Skeletone	Coscinodis	Dinophysi	Coscinodis	Coscinodis	APHA (23rd Ed.
	Group		ophora	nia	hrix	nia	cus	ma	cus	ma	cus	S	cus	cus	2017)10200 F
	Number and name		Rhizosole nia	Pinnularia	Surirella	Pinnularia	Diploneis	Grammat ophora	Diploneis	Grammat ophora	Diploneis	Pinnularia	Diploneis	Diploneis	-
	of group		Nitzschia	Thalassiot hrix	Navicula	Thalassiot hrix	Rhizosole nia	Nitzschia	Rhizosole nia	Nitzschia	Rhizosole nia	Thalassiot hrix	Rhizosole nia	Rhizosole nia	
	species of		Thalassio	Grammat	Thallassio	Grammat	Dinophysi	Thalassiot	Dinophysi	Thalassiot	Dinophysi	Grammat	Dinophysi	Dinophysi	
	each group		nema	ophora	sira	ophora	s	hrix	S	hrix	s	ophora	s	s	
			Pleurosig	Ceratium	Skeletone	Ceratium	Thalassio	Pleurosig	Thalassio	Pleurosig	Thalassio	Ceratium	Thalassio	Thalassion	
			ma		ma		пета	ma	пета	та	пета		nema	ета	

В					Zoopla	nkton			
1	Abudance( Population )	noX103 / 100 m3	45	56	61	70	52	50	APHA (23rd Ed. 2017)10200 G
2	Name of		Crustacean	Copepods nauplii	Copepods nauplii	Copepods nauplii	Copepods	Copepods	
	Group		Oikoplura	Copepods	Copepods	Copepods	Oikoplura	Oikoplura	
	Number		Crustacean Larvae						
	and name		Oikoplura	Bivalve Larvae	Bivalve Larvae	Bivalve Larvae	Crustacean	Crustacean	
	of group species of		Bivalve Larvae	Crustacean	Crustacean	Crustacean	Bivalve Larvae	Bivalve Larvae	
	each group								
3	Total Biomass	ml/100 m³	17.21	16.98	15.48	15.6	16.24	17.42	



MoEF&CC (GOI) Recognized Environmental Laboratory under the EPA-1986 (12.01.2020 to17.03.2023) QCI-NABET Accredited EIA Consultant Organization GPCB Recognized Environmental Auditor (Schedule-II) ISO 9001:2015 Certified Company

ISO 45001:2018 Certified Company

#### RESULTS OF MARINE WATER [M8 RIGHT SIDE OF BOCHA CREEK N 22°45'987" E 069°43'119"]

SR.	TEST	UNIT	OCTOBE	R-2022	NOVEMBER-	2022	DECEMBER-20	22	JANUARY-2023	FEBF	UARY-2023	MAR	CH-2023	TEST METHOD
NO.	PARAMETERS		SURFACE	BOTTOM	SURFACE	BOTTOM	SURFACE	BOTTON	SURFACE	BOTTOM	SURFACE	BOTTOM		
С								Mi	crobiological					
1	Total Bacterial	CFU/ml	270	D	128		284		284		164		256	APHA 23 <sup>rd</sup>
	Count													Ed.2017,9215-C
2	Total Coliform	/100ml	40	)	24		41		42		35		41	APHA 23 <sup>rd</sup>
														Ed.2017,9222-B
3	E.coli	/100ml	33		12		33		32		28		31	IS :15185:2016
4	Enterococcus	/100ml	20	)	8		16		18		11		23	IS:15186:2002
5	Salmonella	/100ml	Abse	ent	Absent		Absent		Absent		Absent	At	osent	IS:15187:2016
6	Shigella	/100ml	Abse	nt	Absent		Absent		Absent		Absent	Ab	sent	APHA 23 <sup>rd</sup>
														Ed.2017,9260-E
7	Vibrio	/100ml	Abse	nt	Absent		Absent		Absent		Absent	Ab	sent	IS: 5887 (Part
														V):1976

Perel

Mr. Nilesh Patel Sr. Chemist



Mr. Nitin Tandel Technical Manager



MoEF&CC (GOI) Recognized Environmental Laboratory under the EPA-1986 (12.01.2020 to17.03.2023) QCI-NABET Accredited EIA Consultant Organization GPCB Recognized Environmental Auditor (Schedule-II) ISO 9001:2015 Certified Company

ISO 45001:2018 Certified Company

## RESULTS OF SEDIMENT ANALYSIS [M8 RIGHT SIDE OF BOCHA CREEK N 22°45'987" E 069°43'119"]

SR.	TEST	UNIT	OCTOBER-2022	NOVEMBER-2022	DECEMBER-2022	JANUARY-2023	FEBRUARY-2023	MARCH-2023	TEST METHOD
NO.	PARAMETERS		SEDIMENT	SEDIMENT	SEDIMENT	SEDIMENT	SEDIMENT	SEDIMENT	Í.
1.	Organic Matter	%	0.62	0.59	0.51	0.43	0.48	0.56	IS: 2720 (Part 22):1972 RA.2015, Amds.1
2.	Phosphorus as P	µg/g	541.2	525.2	532.4	506.4	514.2	523.6	IS: 10158 :1982, RA.2009 Method B
3.	Texture		Sandy	Sandy	Sandy	Sandy	Sandy	Sandy	Lab SOP No. UERL/CHM/LTM/108
4.	Petroleum Hydrocarbon	µg/g	N.D.	N.D.	N.D.	N.D.	N.D.	N.D.	APHA 23rd ED,2017,5520 F
5.0	Heavy Metals								
5.1	Aluminum as Al	%	3.49	3.55	3.64	3.71	3.46	3.62	IS3025(Part 55)2003
5.2	Total Chromium as Cr+3	µg/g	74.2	78.5	86.5	88.2	86.3	89.6	EPA 3050B/7190 (Extraction &Analytical Method): 1986
5.3	Manganese as Mn	µg/g	524.64	534.4	551.2	542.4	548.3	555.8	EPA 3050B/7460 (Extraction &Analytical Method): 1986
5.4	Iron as Fe	%	3.58	3.62	3.71	3.76	3.81	3.96	EPA 3050B/7380 (Extraction &Analytical Method): 1986
5.5	Nickel as Ni	µg/g	36.21	36.28	38.26	38.88	39.42	42.21	EPA 3050B/7520 (Extraction &Analytical Method): 1986
5.6	Copper as Cu	µg/g	28.64	29.22	34.21	35.06	36.28	37.21	EPA 3050B /7210 (Extraction &Analytical Method):1986
5.7	Zinc as Zn	µg/g	82.48	84.12	91.24	92.12	91.8	98.1	EPA 3050B/7950 (Extraction &Analytical Method): 1986
5.8	Lead as Pb	µg/g	3.11	2.86	2.81	2.74	2.46	2.52	EPA 3050B /7420 (Extraction &Analytical Method):1986
5.9	Mercury as Hg	µg/g	BDL	BDL	BDL	BDL	BDL	BDL	EPA 7471B (Extraction &Analytical Method) :2007



MoEF&CC (GOI) Recognized Environmental Laboratory under the EPA-1986 (12.01.2020 to17.03.2023) QCI-NABET Accredited EIA Consultant Organization GPCB Recognized Environmental Auditor (Schedule-II) ISO 9001:2015 Certified Company

ISO 45001:2018 Certified Company

#### RESULTS OF SEDIMENT ANALYSIS [M8 RIGHT SIDE OF BOCHA CREEK N 22°45'987" E 069°43'119"]

SR.	TEST	UNIT	OCTOBER-2022	NOVEMBER-2022	DECEMBER-2022	JANUARY-2023	FEBRUARY-2023	MARCH-2023	TEST METHOD
NO.	PARAMETERS		SEDIMENT	SEDIMENT	SEDIMENT	SEDIMENT	SEDIMENT	SEDIMENT	
D									
1	Macrobenthos		Gastropods	Gastropods	Isopods	Isopods	Isopods	Sipunculids	APHA (23rd Ed.
			Polychates	Polychates	Polychates	Polychates	Polychates	Polychates	2017)10500 C
			Sipunculids	Sipunculids	Sipunculids	Sipunculids	Sipunculids	Gastropods	-
			Amphipods	Amphipods	Amphipods	Amphipods	Amphipods	Isopods	
2	MeioBenthos		Herpectacoids	Herpectacoids	Herpectacoids	Herpectacoids	Herpectacoids	Herpectacoids	
			Foraminiferan	Foraminiferan	Decapods Larvae Decapods Larvae Decapods Larvae Foraminifere		Foraminiferan		
3	Population	no/m <sup>2</sup>	270	240	312	320	347	289	

Puter

Mr. Nilesh Patel Sr. Chemist



Mr. Nitin Tandel Technical Manager



MoEF&CC (GOI) Recognized Environmental Laboratory under the EPA-1986 (12.01.2020 to17.03.2023) QCI-NABET Accredited EIA Consultant Organization GPCB Recognized Environmental Auditor (Schedule-II) ISO 9001:2015 Certified Company

ISO 45001:2018 Certified Company

# RESULTS OF MARINE WATER [M11 MPT T1 JETTY N 22°42'278" E 069°43'450"]

SR.	TEST	UNIT	ОСТОВІ	ER-2022	NOVEME	BER-2022	DECEMB	ER-2022	JANUAF	RY-2023	FEBRUA	RY-2023	MARC	H-2023	
NO.	PARAMETERS		SURFACE	BOTTOM	SURFACE	BOTTOM	SURFACE	BOTTOM	SURFACE	BOTTOM	SURFACE	BOTTOM	SURFACE	BOTTOM	TEST METHOD
1.	рН		8.24	8.11	8.06	7.94	8.12	7.97	8.18	8.04	8.17	8.07	8.12	7.84	IS 3025 (Part11)1983
2.	Temperature	°C	30.3	30.2	29.9	29.8	29.7	29.6	29.6	29.5	29.8	29.7	29.9	28.8	IS 3025 (Part 9)1984
3.	Total Suspended Solids	mg/L	134	116	128	106	134	118	124	108	111	102	118	94	APHA 23 <sup>rd</sup> Ed.,2017,2540- D
4.	BOD (3 Days @ 27°C)	mg/L	2.9	BDL	3.1	BDL	2.8	BDL	3.3	BDL	2.8	BDL	3	BDL	IS 3025(Part 44)1993Amd.01
5.	Dissolved Oxygen	mg/L	6.12	6.02	6	5.9	5.9	5.8	6.1	5.99	5.99	5.88	5.93	5.83	APHA 23 <sup>rd</sup> Ed.,2017,4500-O, B
6.	Salinity	ppt	35.41	36.15	35.44	36.24	35.52	36.22	35.02	35.84	35.24	35.89	35.82	36.27	By Calculation
7.	Oil & Grease	mg/L	BDL	BDL	BDL	BDL	BDL	BDL	BDL	BDL	BDL	BDL	BDL	BDL	IS 3025(Part39) 1991, Amd. 2
8.	Nitrate as NO <sub>3</sub>	µmol/L	2.5	2.41	2.84	2.59	3.66	3.02	2.76	2.59	2.72	2.67	2.93	2.67	APHA 23 <sup>rd</sup> Ed., 2017,4500 NO3-B
9.	Nitrite as NO <sub>2</sub>	µmol/L	0.448	0.431	0.345	0.3	0.328	0.259	0.379	0.276	0.5	0.483	0.241	0.198	APHA 23 <sup>rd</sup> Ed.,2017,4500NO <sub>2</sub> B
10.	Ammonical Nitrogen as NH <sub>3</sub>	μmol/L	3.36	3.28	2.49	2.06	3.79	3.36	2.32	1.56	3.36	3.32	2.84	2.67	APHA 23 <sup>rd</sup> Ed., 2017,4500- NH3 B
11.	Phosphates as PO <sub>4</sub>	µmol/L	BDL	BDL	BDL	BDL	BDL	BDL	BDL	BDL	0.47	BDL	BDL	BDL	APHA 23 <sup>rd</sup> Ed.,2017,4500-P, D
12.	Total Nitrogen	µmol/L	6.308	6.121	5.675	4.95	7.778	6.639	5.459	4.426	6.58	6.473	6.011	5.538	APHA 23 <sup>rd</sup> Ed. <i>,</i> 2017,4500 NH3 - B
13.	Petroleum Hydrocarbon	μg/L	N.D.	N.D.	N.D.	N.D.	N.D.	N.D.	N.D.	N.D.	N.D.	N.D.	N.D.	N.D.	APHA 23 <sup>rd</sup> ED,2017,5520 F
14.	Total Dissolved Solids	mg/L	35984	36594	35864	36486	35800	36470	35422	35940	35420	36260	36890	37400	APHA 23 <sup>rd</sup> Ed.,2017, 2540- C
15.	COD	mg/L	24.05	16.03	29.09	20.78	20.08	12.05	28.14	20.1	24.19	20.16	28.2	24.17	APHA 23 <sup>rd</sup> Ed.,2017, 5220-B



MoEF&CC (GOI) Recognized Environmental Laboratory under the EPA-1986 (12.01.2020 to17.03.2023) QCI-NABET Accredited EIA Consultant Organization GPCB Recognized Environmental Auditor (Schedule-II) ISO 9001:2015 Certified Company

ISO 45001:2018 Certified Company

# RESULTS OF MARINE WATER [M11 MPT T1 JETTY N 22°42'278" E 069°43'450"]

SR.	TEST	UNIT	ОСТОВІ	R-2022	NOVEME	BER-2022	DECEMB	BER-2022	JANUAI	RY-2023	FEBRUA	RY-2023	MARC	H-2023	TEST METHOD
NO.	PARAMETE		SURFACE	BOTTOM	SURFACE	BOTTOM	SURFACE	BOTTOM	SURFACE	BOTTOM	SURFACE	BOTTOM	SURFACE	BOTTOM	
	RS														
A									Phytopl	ankton					
1.	Chlorophyll	mg/m³	3.21	2.6	3.21	3.21	3.26	3.14	3.33	3.17	3.02	3.64	3.25	2.88	APHA (23rd Ed.
															2017)10200 H
2.	Phaeophyti	mg/m <sup>3</sup>	1.02	1.1	2.23	1.47	1.85	2	1.78	1.99	2.01	2.13	1.96	1.86	APHA (23rd Ed.
	n														2017)10200 H
3.	Cell Count	No. x	86	135	90	96	152	135	149	132	140	155	152	146	APHA (23rd Ed.
		10 <sup>3</sup> /L													2017)10200 F
4	Name of		Nitzschia	Melosira	Navicula	Pinnularia	Fragillaria	Ceratium	Fragillaria	Ceratium	Thallassio	Rhizosole	Rhizosole	Diploneis	APHA (23rd Ed.
	Group										sira	nia	nia		2017)10200 F
	Number		Pinnularia	Cyclotella	Skeletone	Surirella	Thalassio	Pinnularia	Thalassio	Pinnularia	Melosira	Pinnularia	Pinnularia	Rhizosole	
	and name				ma		пета		nema					nia	
	of group		Odontella	Odontella	Rhizosole	Odentella	Navicula	Odontella	Navicula	Odontella	Nitzschia	Thalassiot	Thalassiot	Nitzschia	
	• •				nia							hrix	hrix		
	species of		Dinophysi	Skeletone	Dinophysi	Grammat	Thallassio	Thalassiot	Thallassio	Thalassiot	Rhizosole	Grammat	Grammat	Thalassiot	
	each group		S	ma	S	ophora	sira	hrix	sira	hrix	nia	ophora	ophora	hrix	
			Surirella	Thallassio	Thalassio	Melosira	Skeletone	Thallassio	Skeletone	Thallassio	Pleurosig	Ceratium	Ceratium	Pleurosig	
				sira	nema		ma	sira	ma	sira	ma			та	

В					Zoopla	nkton			
1	Abudance( Population )	noX103 / 100 m3	52	49	54	59	64	44	APHA (23rd Ed. 2017)10200 G
2	Name of		Copepods nauplii	Decapoda					
	Group		Copepods	Oikoplura	Oikoplura	Oikoplura	Oikoplura	Copepods	
	Number		Crustacean Larvae						
	and name		Bivalve Larvae	Oikoplura	Oikoplura	Oikoplura	Oikoplura	Crustacean	
	of group species of each group		Crustacean	Bivalve Larvae	Bivalve Larvae	Bivalve Larvae	Bivalve Larvae	Oikoplura	
3	Total Biomass	ml/100 m <sup>3</sup>	14.58	15.63	14.63	15.03	16.47	14.23	



MoEF&CC (GOI) Recognized Environmental Laboratory under the EPA-1986 (12.01.2020 to17.03.2023) QCI-NABET Accredited EIA Consultant Organization GPCB Recognized Environmental Auditor (Schedule-II) ISO 9001:2015 Certified Company

ISO 45001:2018 Certified Company

### **RESULTS OF MARINE WATER [M11 MPT T1 JETTY N 22°42'278" E 069°43'450"]**

SR.	TEST	UNIT	OCTOBER	R-2022	NOVEMBER-	2022	DECEMBER-20	22	JANUARY-2023	FEB	FEBRUARY-2023		CH-2023	TEST METHOD
NO.	PARAMETERS		SURFACE	BOTTOM	SURFACE	BOTTOM	1 SURFACE	BOTTOM	A SURFACE	BOTTOM	SURFACE	BOTTOM		
С								М	icrobiological					
1	Total Bacterial	CFU/ml	248	3	200		200		211		186	:	202	APHA 23 <sup>rd</sup>
	Count													Ed.2017,9215-C
2	Total Coliform	/100ml	35		39		39		41		50		47	APHA 23 <sup>rd</sup>
														Ed.2017,9222-B
3	E.coli	/100ml	30		29		29		32		26		30	IS :15185:2016
4	Enterococcus	/100ml	28		22		22		24		14		21	IS:15186:2002
5	Salmonella	/100ml	Abse	nt	Absent		Absent		Absent		Absent	A	osent	IS:15187:2016
6	Shigella	/100ml	Abse	nt	Absent		Absent		Absent		Absent	A	osent	APHA 23 <sup>rd</sup>
														Ed.2017,9260-E
7	Vibrio	/100ml	Abse	nt	Absent		Absent		Absent		Absent	A	osent	IS: 5887 (Part
														V):1976

Perel

Mr. Nilesh Patel Sr. Chemist



Mr. Nitin Tandel Technical Manager



MoEF&CC (GOI) Recognized Environmental Laboratory under the EPA-1986 (12.01.2020 to17.03.2023) QCI-NABET Accredited EIA Consultant Organization GPCB Recognized Environmental Auditor (Schedule-II) ISO 9001:2015 Certified Company

ISO 45001:2018 Certified Company

# RESULTS OF MARINE WATER [M12 SPM N 22°40'938" F 069°39'191"]

	RESULTS OF MARINE WATER [MIZ SPMIN 22.40.938" E 069.39.191"]														
SR.	TEST	UNIT	ОСТОВ	ER-2022	NOVEMI	BER-2022	DECEMB	ER-2022	JANUA	RY-2023	FEBRUA	RY-2023	MARC	H-2023	TEST METHOD
NO.	PARAMETERS		SURFACE	BOTTOM	SURFACE	BOTTOM	SURFACE	BOTTOM	SURFACE	BOTTOM	SURFACE	BOTTOM	SURFACE	BOTTOM	
1.	рН		8.22	8.1	8.14	8.06	8.19	8.07	8.16	8.01	8.12	8.03	8.17	7.96	IS 3025 (Part11)1983
2.	Temperature	°C	30.3	30.1	29.9	29.8	29.7	29.6	29.6	29.5	29.8	29.7	29.9	29.8	IS 3025 (Part 9)1984
3.	Total Suspended Solids	mg/L	128	116	114	98	120	102	144	112	128	116	112	84	APHA 23 <sup>rd</sup> Ed.,2017,2540- D
4.	BOD (3 Days @ 27°C)	mg/L	2.9	BDL	2.8	BDL	2.9	BDL	3.1	BDL	2.7	BDL	3.1	BDL	IS 3025(Part 44)1993Amd.01
5.	Dissolved Oxygen	mg/L	6.02	5.92	6.1	6	6	5.9	5.99	5.89	6.09	5.99	5.83	5.63	APHA 23 <sup>rd</sup> Ed.,2017,4500-O, B
6.	Salinity	ppt	35.24	36.01	35.22	36.15	35.61	36.24	35.84	36.18	35.94	36.22	36.25	36.98	By Calculation
7.	Oil & Grease	mg/L	BDL	BDL	BDL	BDL	BDL	BDL	BDL	BDL	BDL	BDL	BDL	BDL	IS 3025(Part39) 1991, Amd. 2
8.	Nitrate as NO <sub>3</sub>	µmol/L	2.67	2.54	2.67	2.33	2.84	2.59	2.76	2.59	2.84	2.59	3.66	3.44	APHA 23 <sup>rd</sup> Ed., 2017,4500 NO3-B
9.	Nitrite as NO <sub>2</sub>	µmol/L	0.414	0.362	0.325	0.235	0.474	0.31	0.379	0.276	0.474	0.31	0.413	0.379	APHA 23 <sup>rd</sup> Ed.,2017,4500NO <sub>2</sub> B
10.	Ammonical Nitrogen as NH <sub>3</sub>	μmol/L	3.4	3.32	2.67	2.58	2.41	1.89	2.32	1.56	2.41	1.89	3.96	3.62	APHA 23 <sup>rd</sup> Ed., 2017,4500- NH3 B
11.	Phosphates as PO <sub>4</sub>	µmol/L	BDL	BDL	BDL	BDL	BDL	BDL	BDL	BDL	0.65	BDL	0.56	BDL	APHA 23 <sup>rd</sup> Ed.,2017,4500-P, D
12.	Total Nitrogen	µmol/L	6.484	6.222	5.665	5.145	5.724	4.79	5.459	4.426	5.724	4.79	8.033	7.439	APHA 23 <sup>rd</sup> Ed., 2017,4500 NH3 - B
13.	Petroleum Hydrocarbon	μg/L	N.D.	N.D.	N.D.	N.D.	N.D.	N.D.	N.D.	N.D.	N.D.	N.D.	N.D.	N.D.	APHA 23 <sup>rd</sup> ED,2017,5520 F
14.	Total Dissolved Solids	mg/L	36188	36806	36144	36582	36210	36690	35888	36310	35940	36480	36660	37340	APHA 23 <sup>rd</sup> Ed.,2017, 2540- C
15.	COD	mg/L	20.04	12.02	24.94	33.25	20.08	12.05	24.12	16.08	20.16	16.13	24.17	20.14	APHA 23 <sup>rd</sup> Ed.,2017, 5220-B



MoEF&CC (GOI) Recognized Environmental Laboratory under the EPA-1986 (12.01.2020 to17.03.2023) QCI-NABET Accredited EIA Consultant Organization GPCB Recognized Environmental Auditor (Schedule-II) ISO 9001:2015 Certified Company

ISO 45001:2018 Certified Company

## **RESULTS OF MARINE WATER [M12 SPM N 22°40'938" E 069°39'191"]**

SR.	TEST	UNIT	ОСТОВІ	ER-2022	NOVEME	3ER-2022	DECEMB	ER-2022	JANUA	RY-2023	FEBRUA	RY-2023	MARC	H-2023	TEST METHOD
NO.	PARAMETE RS		SURFACE	BOTTOM	SURFACE	воттом	SURFACE	воттом	SURFACE	воттом	SURFACE	воттом	SURFACE	воттом	
Α									Phytopl	ankton					
1.	Chlorophyll	mg/m <sup>3</sup>	2.11	2.86	2.21	2.86	2.36	2.65	3.26	3.01	2.27	2.89	2.65	3.01	APHA (23rd Ed. 2017)10200 H
2.	Phaeophyti n	mg/m <sup>3</sup>	1.43	0.97	1.87	1.25	0.85	1.49	0.89	1.88	1.11	2.1	1.63	2.44	APHA (23rd Ed. 2017)10200 H
3.	Cell Count	No. x 10³/L	95	97	102	98	140	127	134	130	134	106	145	152	APHA (23rd Ed. 2017)10200 F
4	Name of Group		Odentell a	Diploneis	Melosira	Nitzschia	Thallassi osira	Melosira	Thallassi osira	Melosira	Dinophys is	Pinnulari a	Nitzschia	Nitzschia	APHA (23rd Ed. 2017)10200 F
	Number and name		Rhizosol enia	Rhizosole nia	Pinnulari a	Pinnulari a	Melosira	Cyclotell a	Melosira	Cyclotell a	Pinnulari a	Surirella	Pinnulari a	Gramma tophora	
	of group species of		Coscinod iscus	Nitzschia	Skeleton ema	Odontell a	Nitzschia	Odontell a	Nitzschia	Odontell a	Thalassio thrix	Odentell a	Diploneis	Diploneis	
	each group		Gramma	Thalassio	Thallassi	Dinophys	Rhizosol	Skeleton	Rhizosol	Skeleton	Gramma	Gramma	Gramma	Thalassio	
			tophora	thrix	osira	is	enia	ета	enia	ета	tophora	tophora	tophora	thrix	
			Thallassi	Pleurosig	Thalassio	Surirella	Pleurosig	Thallassi	Pleurosig	Thallassi	Ceratium	Melosira	Ceratium	Pleurosig	
			osira	ma	пета		ma	osira	ma	osira				та	

В						Zooplankton			
1	Abudance(	noX103	40	54	70	72	44	42	APHA (23rd Ed.
	Population	/ 100							2017)10200 G
	)	m3							
2	Name of		Copepods nauplii	Crustacean	Crustacean	Crustacean	Crustacean	Egg(Fish and	
	Group							Shrimps)	
	Number		Oikoplura	Oikoplura	Oikoplura	Oikoplura	Oikoplura	Oikoplura	
	and name		Crustacean Larvae	Copepods nauplii					
	of group		Oikoplura	Oikoplura	Oikoplura	Oikoplura	Oikoplura	Crustacean	
	species of		Bivalve Larvae	Bivalve Larvae					
	each group								
3	Total	ml/100	16.54	17.36	16.32	16.45	13.25	13.45	
	Biomass	m³							



MoEF&CC (GOI) Recognized Environmental Laboratory under the EPA-1986 (12.01.2020 to17.03.2023) QCI-NABET Accredited EIA Consultant Organization GPCB Recognized Environmental Auditor (Schedule-II) ISO 9001:2015 Certified Company

ISO 45001:2018 Certified Company

## RESULTS OF MARINE WATER [M12 SPM N 22°40'938" E 069°39'191"]

SR.	TEST	UNIT	OCTOBEI	R-2022	NOVEMBER-	2022	DECEMBER-20	22	ANUARY-2023	FEBF	RUARY-2023	MARC	H-2023	TEST METHOD
NO.	PARAMETERS		SURFACE	BOTTOM	SURFACE	BOTTOM	SURFACE	BOTTOM	SURFACE	BOTTOM	SURFACE	BOTTOM		
С								Mic	robiological					
1	<b>Total Bacterial</b>	CFU/ml	184	1	196		210		215		206	22	22	APHA 23 <sup>rd</sup>
	Count													Ed.2017,9215-C
2	Total Coliform	/100ml	49		47		48		51		42	3	5	APHA 23 <sup>rd</sup>
														Ed.2017,9222-B
3	E.coli	/100ml	38		25		23		25		35	2	23	IS :15185:2016
4	Enterococcus	/100ml	27		20		20		18		22	1	.4	IS:15186:2002
5	Salmonella	/100ml	Abse	nt	Absent		Absent		Absent		Absent	Abs	sent	IS:15187:2016
6	Shigella	/100ml	Abse	ent	Absent		Absent		Absent		Absent	Abs	sent	APHA 23 <sup>rd</sup>
														Ed.2017,9260-E
7	Vibrio	/100ml	110	<b>)</b>	142		230		222		212	19	96	IS: 5887 (Part
														V):1976

Perel

Mr. Nilesh Patel Sr. Chemist



Mr. Nitin Tandel Technical Manager



MoEF&CC (GOI) Recognized Environmental Laboratory under the EPA-1986 (12.01.2020 to17.03.2023) QCI-NABET Accredited EIA Consultant Organization GPCB Recognized Environmental Auditor (Schedule-II) ISO 9001:2015 Certified Company

ISO 45001:2018 Certified Company

## **RESULTS OF ETP OUTLET WATER**

						ERMINAL	_			
SR.NO.	TEST PARAMETERS	UNIT	OCTOBER-2022	NOVEMBER- 2022	DECEMBER- 2022	JANUARY-2023	FEBRUARY- 2023	MARCH-2023	GPCB Limit	TEST METHOD
			21-10-2022	21-11-2022	28-12-2022	28-01-2023	27-02-2023	29-03-2023	Linit	
1.	Colour	Pt. Co. Scale	30	25	30	20	40	50	100	IS 3025(Part 4)
2.	рН @ 27 ° С		7.05	7.35	7.24	7.48	6.94	7.08	6.5 to 8.5	APHA 23 <sup>rd</sup> Ed.,2017,4500- H <sup>+</sup> B
3.	Temperature	٥C	30.5	30	29	28.5	29	29	40	IS 3025(Part 9)1984
4.	Total Suspended Solid	mg/L	36	32	30	34	42	26	100	APHA 23 <sup>rd</sup> Ed.,2017,2540 –D
5.	Total Dissolved Solids	mg/L	1480	1480	1460	1044	904	990	2100	APHA 23 <sup>rd</sup> Ed.,2017,2540- C
6.	COD	mg/L	81.1	78.6	86.4	82.4	84.2	80.6	100	IS 3025(Part 58)2006
7.	BOD (3 days at 27 <sup>o</sup> C)	mg/L	22	21	23	23	23	22	30	IS 3025(Part 44)1993Amd.01
8.	Chloride (as Cl) -	mg/L	539.1	510.4	311.1	410.5	536	443.2	600	IS 3025(PART 32) 1988
9.	Oil & Grease	mg/L	BDL(MDL:2.0)	BDL(MDL:2.0)	BDL(MDL:2.0)	BDL(MDL:2.0)	BDL(MDL:2.0)	BDL(MDL:2.0)	10	IS 3025(Part39)1991, Amd. 2
10.	Sulphate (as SO <sub>4</sub> )	mg/L	94	88	33.4	46	110	90	1000	IS 3025(Part 24)1986
11.	Ammonical Nitrogen	mg/L	29.8	25.4	25.3	18.6	22.4	26.8	50	IS 3025(Part 34)1988,
12.	Phenolic Compound	mg/L	BDL(MDL:0.1)	BDL(MDL:0.1)	BDL(MDL:0.1)	BDL(MDL:0.1)	BDL(MDL:0.1)	BDL(MDL:0.1)	1	IS 3025(Part 43)1992, Amd.2
13.	Copper as Cu	mg/L	BDL(MDL:0.05)	BDL(MDL:0.05)	BDL(MDL:0.05)	BDL(MDL:0.05)	BDL(MDL:0.05)	BDL(MDL:0.05)	3	IS 3025(Part 42)1992amd.01,
14.	Lead as Pb	mg/L	BDL(MDL:0.01)	BDL(MDL:0.01)	BDL(MDL:0.01)	BDL(MDL:0.01)	BDL(MDL:0.01)	BDL(MDL:0.01)	0.1	APHA 23 <sup>rd</sup> Ed.,2017,3111-B



MoEF&CC (GOI) Recognized Environmental Laboratory under the EPA-1986 (12.01.2020 to17.03.2023) QCI-NABET Accredited EIA Consultant Organization GPCB Recognized Environmental Auditor (Schedule-II) ISO 9001:2015 Certified Company

					LIQUID T	ERMINAL			GPCB Limit	TEST METHOD
SR.NO.	TEST PARAMETERS	UNIT	OCTOBER-2022	NOVEMBER- 2022	DECEMBER- 2022	JANUARY-2023	FEBRUARY-2023	MARCH-2023		
			21-10-2022	21-11-2022	28-12-2022	28-01-2023	27-02-2023	29-03-2023		
15.	Sulphide as S	mg/L	0.12	0.64	0.6	0.94	0.86	0.58	2	APHA 23 <sup>rd</sup> Ed.,2017,4500 S <sup>-2</sup> F
16.	Cadmium as Cd	mg/L	BDL(MDL:0.003)	BDL(MDL:0.003)	BDL(MDL:0.003)	BDL(MDL:0.003)	BDL(MDL:0.003)	BDL(MDL:0.003)	2	APHA 23 <sup>rd</sup> Ed.,2017,3111-B
17.	Fluoride as F	mg/L	0.84	0.64	1.1	1.15	0.94	0.86	2	APHA 23 <sup>rd</sup> Ed.,2017,4500 F, D
18.	Residual Chlorine	mg/L	0.75	0.82	0.94	0.86	BDL(MDL:0.1)	0.92	0.5 Min.	APHA 23 <sup>rd</sup> Ed.,2017,4500-Cl- B
19.	Percent Sodium	%	45.93	45.32	47.91	47.85	46.99	45.28	60	By Calculation
20.	Sodium Absorption ratio		6.5	5.73	4.86	5.03	3.46	3.3	26	By Calculation

Perel

Mr. Nilesh Patel Sr. Chemist



Mr. Nitin Tandel Technical Manager



MoEF&CC (GOI) Recognized Environmental Laboratory under the EPA-1986 (12.01.2020 to17.03.2023) QCI-NABET Accredited EIA Consultant Organization GPCB Recognized Environmental Auditor (Schedule-II)

ISO 9001:2015 Certified Company

ISO 45001:2018 Certified Company

	Results of Ambient Air Quality Monitoring											
Name	e of Location	CT3 RMU-2										
	Date of			Pa	rameter with Res	ults						
Sr. No.	Monitoring	PM <sub>10</sub> μg/m <sup>3</sup>	ΡΜ <sub>2.5</sub> μg/m <sup>3</sup>	SO₂ μg/m³	NO₂ µg/m³	CO mg/m <sup>3</sup>	HC µg/m³	Benzene µg/m <sup>3</sup>				
1.	03-10-2022	84.41	39.33	22.47	29.33	0.92	NOT DETECTED	NOT DETECTED				
2.	06-10-2022	76.53	34.26	19.89	26.34	1.15	NOT DETECTED	NOT DETECTED				
3.	10-10-2022	85.65	38.93	26.69	37.18	1.00	NOT DETECTED	NOT DETECTED				
4.	13-10-2022	86.38	28.63	34.27	41.13	1.20	NOT DETECTED	NOT DETECTED				
5.	17-10-2022	72.97	37.23	31.92	36.48	1.15	NOT DETECTED	NOT DETECTED				
6.	20-10-2022	78.29	42.35	23.74	33.63	1.23	NOT DETECTED	NOT DETECTED				
7.	27-10-2022	82.36	31.12	26.48	36.82	1.00	NOT DETECTED	NOT DETECTED				
8.	28-10-2022	79.19	29.70	34.86	38.62	0.95	NOT DETECTED	NOT DETECTED				
9.	31-10-2022	88.69	34.26	29.85	36.73	1.15	NOT DETECTED	NOT DETECTED				
10.	03-11-2022	85.45	45.12	17.68	29.34	1.00	2.94	NOT DETECTED				
11.	07-11-2022	88.34	44.56	20.14	32.45	0.94	4.69	NOT DETECTED				
12.	10-11-2022	86.78	49.12	19.87	34.12	1.15	3.27	NOT DETECTED				
13.	14-11-2022	79.23	40.16	20.15	32.45	1.15	4.19	NOT DETECTED				
14.	17-11-2022	85.34	47.12	17.89	27.89	1.00	6.83	NOT DETECTED				
15.	21-11-2022	83.45	44.56	21.45	31.89	0.95	6.03	NOT DETECTED				



MoEF&CC (GOI) Recognized Environmental Laboratory under the EPA-1986 (12.01.2020 to17.03.2023) QCI-NABET Accredited EIA Consultant Organization GPCB Recognized Environmental Auditor (Schedule-II) ISO 9001:2015 Certified Company

ISO 45001:2018 Certified Company

Nam	e of Location	CT3 RMU-2						
	Date of			Pai	rameter with Res	ults		
Sr. No.	Monitoring	ΡΜ <sub>10</sub> μg/m <sup>3</sup>	ΡΜ <sub>2.5</sub> μg/m <sup>3</sup>	SO₂ μg/m³	NO₂ μg/m³	CO mg/m <sup>3</sup>	HC µg/m³	Benzene μg/m <sup>3</sup>
16.	24-11-2022	81.26	39.12	22.17	34.12	1.18	3.35	NOT DETECTED
17.	28-11-2022	83.54	44.23	15.89	28.92	1.05	5.12	NOT DETECTED
18.	01-12-2022	83.26	36.38	24.75	36.68	1.15	4.21	NOT DETECTED
19.	05-12-2022	76.23	39.63	16.92	27.13	1.00	3.27	NOT DETECTED
20.	08-12-2022	85.39	42.39	26.46	32.04	1.19	2.19	NOT DETECTED
21.	12-12-2022	74.62	44.26	24.19	28.46	0.92	2.34	NOT DETECTED
22.	15-12-2022	89.34	37.85	24.74	38.19	1.15	4.31	NOT DETECTED
23.	19-12-2022	82.62	41.05	27.64	37.26	1.14	4.72	NOT DETECTED
24.	22-12-2022	75.44	34.97	16.54	29.91	1.00	4.86	NOT DETECTED
25.	26-12-2022	73.86	37.13	18.62	32.25	1.16	2.64	NOT DETECTED
26.	29-12-2022	87.63	32.57	22.39	36.47	1.00	3.18	NOT DETECTED
27.	02-01-2023	71.69	42.17	27.73	33.18	1.00	2.96	NOT DETECTED
28.	05-01-2023	82.11	32.92	24.84	34.79	1.13	3.26	NOT DETECTED
29.	09-01-2023	87.24	31.29	21.46	27.56	1.00	3.28	NOT DETECTED
30.	12-01-2023	85.24	38.37	28.84	34.1	1.15	2.98	NOT DETECTED
31.	16-01-2023	67.86	27.41	18.27	31.36	1.00	3.17	NOT DETECTED



MoEF&CC (GOI) Recognized Environmental Laboratory under the EPA-1986 (12.01.2020 to17.03.2023) QCI-NABET Accredited EIA Consultant Organization GPCB Recognized Environmental Auditor (Schedule-II) ISO 9001:2015 Certified Company

ISO 45001:2018 Certified Company

Name	e of Location	CT3 RMU-2						
	Date of			Pai	rameter with Res	ults		
Sr. No.	Monitoring	ΡΜ <sub>10</sub> μg/m <sup>3</sup>	ΡΜ <sub>2.5</sub> μg/m <sup>3</sup>	SO₂ µg/m³	NO₂ μg/m³	CO mg/m <sup>3</sup>	HC µg/m <sup>3</sup>	Benzene μg/m <sup>3</sup>
32.	19-01-2023	83.02	31.27	22.76	29.14	1.15	3.63	NOT DETECTED
33.	23-01-2023	68.39	38.49	21.27	37.56	1.12	5.72	NOT DETECTED
34.	26-01-2023	86.56	31.28	24.66	36.96	1.19	3.68	NOT DETECTED
35.	30-01-2023	73.42	26.58	28.93	33.41	1.15	2.39	NOT DETECTED
36.	02-02-2023	78.63	34.58	23.73	28.14	1.17	3.28	NOT DETECTED
37.	06-02-2023	64.18	37.16	31.47	39.02	1.00	4.26	NOT DETECTED
38.	09-02-2023	85.3	43.63	27.59	34.61	0.96	3.59	NOT DETECTED
39.	13-02-2023	72.44	31.63	26.56	31.29	1.00	3.73	NOT DETECTED
40.	16-02-2023	87.18	42.16	34.71	41.38	1.14	4.82	NOT DETECTED
41.	20-02-2023	76.28	36.28	31.39	37.86	1.15	2.69	NOT DETECTED
42.	23-02-2023	86.27	34.92	26.37	33.49	1.00	3.61	NOT DETECTED
43.	27-02-2023	71.32	36.47	28.62	32.17	1.12	4.79	NOT DETECTED
44.	02-03-2023	88.48	31.25	27.61	34.05	1.00	3.89	NOT DETECTED
45.	06-03-2023	81.97	43.76	36.28	41.83	1.14	4.79	NOT DETECTED
46.	09-03-2023	85.35	39.68	34.76	39.53	1.17	3.26	NOT DETECTED
47.	13-03-2023	78.12	36.62	29.76	34.14	1.13	3.15	NOT DETECTED



MoEF&CC (GOI) Recognized Environmental Laboratory under the EPA-1986 (12.01.2020 to17.03.2023) QCI-NABET Accredited EIA Consultant Organization GPCB Recognized Environmental Auditor (Schedule-II)

ISO 9001:2015 Certified Company

ISO 45001:2018 Certified Company

Nam	e of Location	CT3 RMU-2						
	Date of			Ра	rameter with Resu	ults		
Sr. No.	Monitoring	ΡΜ <sub>10</sub> μg/m <sup>3</sup>	ΡΜ <sub>2.5</sub> μg/m <sup>3</sup>	SO₂ µg/m³	NO₂ µg/m³	CO mg/m <sup>3</sup>	HC µg/m³	Benzene µg/m³
48.	16-03-2023	86.39	38.11	27.36	32.89	1.00	4.16	NOT DETECTED
49.	20-03-2023	79.83	40.87	33.46	38.95	1.18	3.64	NOT DETECTED
50.	23-03-2023	85.76	42.86	36.14	42.47	1.14	4.28	NOT DETECTED
51.	27-03-2023	72.19	39.76	31.53	37.68	1.00	4.18	NOT DETECTED
52.	30-03-2023	78.84	36.17	28.73	35.66	1.15	3.57	NOT DETECTED
	ble Value as per NAAQMS	100.0	60.0	80.0	80.0	2.0		5.0
Те	st Method	IS - 5182, Part- 23	UERL/AIR/ SOP/11	IS - 5182, Part - 2	IS - 5182, Part - 6	IS - 5182, Part - 10	Gas analyzer	IS – 5182, Part – 11

Nikunj D. Patel (Chemist)



Jaivik S. Tandel (Manager - Operations)



MoEF&CC (GOI) Recognized Environmental Laboratory under the EPA-1986 (12.01.2020 to17.03.2023) QCI-NABET Accredited EIA Consultant Organization GPCB Recognized Environmental Auditor (Schedule-II)

ISO 9001:2015 Certified Company

ISO 45001:2018 Certified Company

	Results of Ambient Air Quality Monitoring											
Name	e of Location	Near Fire Station	l									
	Date of			Pai	rameter with Resu	ılts						
Sr. No.	Monitoring	ΡΜ <sub>10</sub> μg/m <sup>3</sup>	ΡΜ <sub>2.5</sub> μg/m <sup>3</sup>	SO₂ µg/m³	NO₂ µg/m³	CO mg/m <sup>3</sup>	HC µg/m³	Benzene µg/m³				
1.	03-10-2022	87.35	37.24	24.92	32.24	1.00	NOT DETECTED	NOT DETECTED				
2.	06-10-2022	72.06	32.21	27.58	34.39	1.15	NOT DETECTED	NOT DETECTED				
3.	10-10-2022	82.91	28.36	23.93	28.64	0.92	NOT DETECTED	NOT DETECTED				
4.	13-10-2022	75.31	38.95	28.37	37.81	0.95	NOT DETECTED	NOT DETECTED				
5.	17-10-2022	83.28	36.82	31.29	38.62	1.10	NOT DETECTED	NOT DETECTED				
6.	20-10-2022	83.23	31.06	34.22	41.27	1.14	NOT DETECTED	NOT DETECTED				
7.	27-10-2022	79.42	29.24	28.39	36.74	0.90	NOT DETECTED	NOT DETECTED				
8.	28-10-2022	81.29	37.86	28.19	32.68	1.15	NOT DETECTED	NOT DETECTED				
9.	31-10-2022	88.67	38.72	33.26	39.93	1.00	NOT DETECTED	NOT DETECTED				
10.	03-11-2022	81.23	38.76	21.34	26.51	1.00	3.95	NOT DETECTED				
11.	07-11-2022	83.45	35.12	18.12	23.45	1.15	4.13	NOT DETECTED				
12.	10-11-2022	80.12	30.89	25.23	29.23	0.94	4.74	NOT DETECTED				
13.	14-11-2022	73.45	39.76	28.15	33.45	1.10	5.83	NOT DETECTED				
14.	17-11-2022	77.34	31.25	25.66	30.12	1.15	3.89	NOT DETECTED				
15.	21-11-2022	85.67	43.45	27.35	32.05	0.95	5.64	NOT DETECTED				



MoEF&CC (GOI) Recognized Environmental Laboratory under the EPA-1986 (12.01.2020 to17.03.2023) QCI-NABET Accredited EIA Consultant Organization GPCB Recognized Environmental Auditor (Schedule-II) ISO 9001:2015 Certified Company

ISO 45001:2018 Certified Company

Nam	e of Location	Near Fire Station										
	Date of			Ра	rameter with Res	ults						
Sr. No.	Monitoring	ΡΜ <sub>10</sub> μg/m <sup>3</sup>	ΡΜ <sub>2.5</sub> μg/m <sup>3</sup>	SO₂ µg/m³	NO₂ μg/m³	CO mg/m <sup>3</sup>	HC µg/m³	Benzene μg/m <sup>3</sup>				
16.	24-11-2022	82.45	38.12	23.45	28.45	1.13	3.68	NOT DETECTED				
17.	28-11-2022	73.45	29.53	27.15	32.45	1.15	4.13	NOT DETECTED				
18.	01-12-2022	73.28	43.39	17.2	21.63	1.18	2.64	NOT DETECTED				
19.	05-12-2022	78.64	39.17	24.36	32.87	1.00	2.39	NOT DETECTED				
20.	08-12-2022	87.32	34.53	28.61	37.27	1.16	3.18	NOT DETECTED				
21.	12-12-2022	82.59	44.16	21.67	31.46	1.00	4.4	NOT DETECTED				
22.	15-12-2022	71.36	37.49	27.36	35.97	1.15	4.33	NOT DETECTED				
23.	19-12-2022	89.61	36.83	29.72	38.49	1.15	2.97	NOT DETECTED				
24.	22-12-2022	68.42	41.06	28.48	33.74	1.12	5.27	NOT DETECTED				
25.	26-12-2022	78.26	36.11	24.17	29.55	1.00	2.41	NOT DETECTED				
26.	29-12-2022	73.47	39.58	26.74	34.16	1.12	3.79	NOT DETECTED				
27.	02-01-2023	87.55	29.38	14.45	27.52	1.00	3.73	NOT DETECTED				
28.	05-01-2023	73.18	31.84	28.63	28.48	1.13	4.18	NOT DETECTED				
29.	09-01-2023	64.83	38.61	21.99	34.17	1.15	2.48	NOT DETECTED				
30.	12-01-2023	87.36	35.26	26.28	31.63	1.12	3.28	NOT DETECTED				
31.	16-01-2023	69.58	27.42	31.24	39.29	1.00	3.77	NOT DETECTED				



MoEF&CC (GOI) Recognized Environmental Laboratory under the EPA-1986 (12.01.2020 to17.03.2023) QCI-NABET Accredited EIA Consultant Organization GPCB Recognized Environmental Auditor (Schedule-II) ISO 9001:2015 Certified Company

ISO 45001:2018 Certified Company

Name	e of Location	Near Fire Station										
	Date of			Ра	rameter with Res	ults						
Sr. No.	Monitoring	ΡΜ <sub>10</sub> μg/m <sup>3</sup>	ΡΜ <sub>2.5</sub> μg/m <sup>3</sup>	SO₂ µg/m³	NO <sub>2</sub> μg/m <sup>3</sup>	CO mg/m <sup>3</sup>	HC µg/m <sup>3</sup>	Benzene μg/m <sup>3</sup>				
32.	19-01-2023	81.27	31.48	23.59	36.92	1.00	3.39	NOT DETECTED				
33.	23-01-2023	70.92	34.57	29.89	38.56	1.15	2.58	NOT DETECTED				
34.	26-01-2023	79.68	29.72	16.27	24.36	1.14	3.85	NOT DETECTED				
35.	30-01-2023	73.29	32.96	31.36	38.84	1.00	2.14	NOT DETECTED				
36.	02-02-2023	76.38	31.62	18.14	21.28	0.92	3.27	NOT DETECTED				
37.	06-02-2023	88.17	24.29	33.73	43.44	1.00	3.72	NOT DETECTED				
38.	09-02-2023	71.63	31.62	27.38	39.74	1.12	3.86	NOT DETECTED				
39.	13-02-2023	69.74	27.63	21.92	27.53	1.00	2.18	NOT DETECTED				
40.	16-02-2023	85.41	39.84	28.66	32.19	1.17	4.52	NOT DETECTED				
41.	20-02-2023	62.18	36.62	31.39	43.65	0.95	2.18	NOT DETECTED				
42.	23-02-2023	75.37	28.18	19.32	26.17	1.00	4.38	NOT DETECTED				
43.	27-02-2023	83.56	33.69	26.18	37.51	1.16	2.95	NOT DETECTED				
44.	02-03-2023	84.38	26.15	23.89	31.27	1.14	3.57	NOT DETECTED				
45.	06-03-2023	73.81	29.27	26.64	35.86	1	4.13	NOT DETECTED				
46.	09-03-2023	89.64	39.55	34.28	42.46	0.96	4.27	NOT DETECTED				
47.	13-03-2023	82.57	36.39	31.67	37.16	1.15	3.19	NOT DETECTED				



MoEF&CC (GOI) Recognized Environmental Laboratory under the EPA-1986 (12.01.2020 to17.03.2023) QCI-NABET Accredited EIA Consultant Organization GPCB Recognized Environmental Auditor (Schedule-II)

ISO 9001:2015 Certified Company

Nam	e of Location	Near Fire Station	ו					
	Date of			Pa	rameter with Resu	ults		
Sr. No.	Monitoring	ΡΜ <sub>10</sub> μg/m <sup>3</sup>	ΡΜ <sub>2.5</sub> μg/m <sup>3</sup>	SO <sub>2</sub> μg/m³	NO₂ µg/m³	CO mg/m <sup>3</sup>	ΗC μg/m <sup>3</sup>	Benzene µg/m³
48.	16-03-2023	89.79	34.18	28.36	35.13	1.12	4.25	NOT DETECTED
49.	20-03-2023	77.73	39.13	34.88	41.29	1.00	2.69	NOT DETECTED
50.	23-03-2023	74.52	35.07	23.18	31.44	1.14	3.56	NOT DETECTED
51.	27-03-2023	85.36	37.48	29.67	34.89	1.1	3.21	NOT DETECTED
52.	30-03-2023	81.29	41.35	32.58	38.1	1.17	4.24	NOT DETECTED
	ible Value as per NAAQMS	100.0	60.0	80.0	80.0	2.0		5.0
Те	st Method	IS - 5182, Part- 23	UERL/AIR/ SOP/11	IS - 5182, Part - 2	IS - 5182, Part - 6	IS - 5182, Part - 10	Gas analyzer	IS – 5182, Part – 11

Nikunj D. Patel (Chemist)



Jaivik S. Tandel (Manager - Operations)



MoEF&CC (GOI) Recognized Environmental Laboratory under the EPA-1986 (12.01.2020 to17.03.2023) QCI-NABET Accredited EIA Consultant Organization GPCB Recognized Environmental Auditor (Schedule-II) ISO 9001:2015 Certified Company

ISO 45001:2018 Certified Company

	Results of Ambient Air Quality Monitoring											
Name	e of Location	ADANI PORT – T	UG Berth 600 KL I	Pupm House								
	Date of			Pai	rameter with Resu	ults						
Sr. No.	Monitoring	ΡΜ <sub>10</sub> μg/m <sup>3</sup>	ΡΜ <sub>2.5</sub> μg/m <sup>3</sup>	SO₂ µg/m³	NO₂ µg/m³	CO mg/m <sup>3</sup>	HC µg/m³	Benzene µg/m³				
1.	03-10-2022	83.26	32.68	21.38	34.27	1.00	NOT DETECTED	NOT DETECTED				
2.	06-10-2022	79.54	36.82	26.32	34.86	1.12	NOT DETECTED	NOT DETECTED				
3.	10-10-2022	88.31	33.96	28.64	34.72	1.00	NOT DETECTED	NOT DETECTED				
4.	13-10-2022	78.47	29.81	29.94	41.65	0.95	NOT DETECTED	NOT DETECTED				
5.	17-10-2022	83.27	27.38	32.16	39.89	1.00	NOT DETECTED	NOT DETECTED				
6.	20-10-2022	82.86	36.32	24.28	27.13	1.15	NOT DETECTED	NOT DETECTED				
7.	27-10-2022	69.89	38.24	31.46	39.03	1.00	NOT DETECTED	NOT DETECTED				
8.	28-10-2022	79.84	27.38	19.24	26.86	0.95	NOT DETECTED	NOT DETECTED				
9.	31-10-2022	81.29	29.17	32.23	37.2	1.00	NOT DETECTED	NOT DETECTED				
10.	03-11-2022	86.78	37.65	22.43	28.25	1.00	2.97	NOT DETECTED				
11.	07-11-2022	83.45	43.45	24.14	30.25	1.09	4.28	NOT DETECTED				
12.	10-11-2022	88.76	44.12	21.34	27.12	1.15	3.16	NOT DETECTED				
13.	14-11-2022	83.45	45.67	25.67	32.45	1.00	6.79	NOT DETECTED				
14.	17-11-2022	80.68	37.83	26.74	33.89	1.12	3.57	NOT DETECTED				
15.	21-11-2022	84.21	36.46	22.35	28.95	0.95	2.86	NOT DETECTED				



MoEF&CC (GOI) Recognized Environmental Laboratory under the EPA-1986 (12.01.2020 to17.03.2023) QCI-NABET Accredited EIA Consultant Organization GPCB Recognized Environmental Auditor (Schedule-II) ISO 9001:2015 Certified Company

ISO 45001:2018 Certified Company

Name of Location		ADANI PORT – TUG Berth 600 KL Pupm House									
	Date of	Parameter with Results									
Sr. No.	Monitoring	ΡΜ <sub>10</sub> μg/m <sup>3</sup>	ΡΜ <sub>2.5</sub> μg/m <sup>3</sup>	SO₂ µg/m³	NO₂ μg/m³	CO mg/m <sup>3</sup>	ΗC μg/m <sup>3</sup>	Benzene µg/m <sup>3</sup>			
16.	24-11-2022	86.53	43.15	27.69	35.15	1.00	3.29	NOT DETECTED			
17.	28-11-2022	83.24	40.15	22.45	27.86	0.94	4.69	NOT DETECTED			
18.	01-12-2022	72.18	31.63	28.46	35.27	1.15	3.14	NOT DETECTED			
19.	05-12-2022	85.42	37.89	21.75	32.84	1.00	3.28	NOT DETECTED			
20.	08-12-2022	83.81	41.52	26.34	38.91	1.00	2.68	NOT DETECTED			
21.	12-12-2022	88.57	37.6	29.49	31.06	1.17	4.52	NOT DETECTED			
22.	15-12-2022	86.77	34.28	19.96	26.43	0.94	2.16	NOT DETECTED			
23.	19-12-2022	76.23	46.16	27.28	37.67	1.13	4.66	NOT DETECTED			
24.	22-12-2022	82.94	38.58	32.13	39.64	1.00	2.79	NOT DETECTED			
25.	26-12-2022	86.41	34.24	28.44	34.59	1.15	3.83	NOT DETECTED			
26.	29-12-2022	79.67	36.79	23.46	31.37	1.00	2.65	NOT DETECTED			
27.	02-01-2023	66.17	36.24	21.45	32.19	1.12	2.37	NOT DETECTED			
28.	05-01-2023	79.46	27.52	16.38	28.74	1.00	2.96	NOT DETECTED			
29.	09-01-2023	74.61	36.74	29.64	36.78	1.15	3.17	NOT DETECTED			
30.	12-01-2023	76.24	32.82	24.79	39.83	1.00	2.68	NOT DETECTED			
31.	16-01-2023	82.47	27.17	27.54	19.99	1.00	4.27	NOT DETECTED			



MoEF&CC (GOI) Recognized Environmental Laboratory under the EPA-1986 (12.01.2020 to17.03.2023) QCI-NABET Accredited EIA Consultant Organization GPCB Recognized Environmental Auditor (Schedule-II) ISO 9001:2015 Certified Company

ISO 45001:2018 Certified Company

Name	e of Location	ADANI PORT – TUG Berth 600 KL Pupm House									
	Date of	Parameter with Results									
Sr. No.	Monitoring	ΡΜ <sub>10</sub> μg/m <sup>3</sup>	ΡΜ <sub>2.5</sub> μg/m <sup>3</sup>	SO₂ µg/m³	NO₂ μg/m³	CO mg/m <sup>3</sup>	ΗC µg/m <sup>3</sup>	Benzene µg/m <sup>3</sup>			
32.	19-01-2023	78.52	39.36	26.17	28.14	1.15	3.95	NOT DETECTED			
33.	23-01-2023	85.35	31.24	24.39	31.57	1.12	4.68	NOT DETECTED			
34.	26-01-2023	78.31	38.57	26.73	33.87	1.00	2.52	NOT DETECTED			
35.	30-01-2023	87.49	29.63	25.44	36.26	1.17	3.47	NOT DETECTED			
36.	02-02-2023	83.26	31.59	16.72	24.14	1.15	3.62	NOT DETECTED			
37.	06-02-2023	86.72	37.52	28.68	36.89	0.95	3.79	NOT DETECTED			
38.	09-02-2023	67.38	44.74	34.54	41.38	1.00	4.62	NOT DETECTED			
39.	13-02-2023	75.18	38.57	29.84	37.49	1.14	3.96	NOT DETECTED			
40.	16-02-2023	81.38	36.62	26.81	29.75	1.00	2.85	NOT DETECTED			
41.	20-02-2023	80.32	31.28	33.49	38.16	1.13	2.59	NOT DETECTED			
42.	23-02-2023	74.91	37.26	28.81	36.57	0.97	3.66	NOT DETECTED			
43.	27-02-2023	87.74	35.96	31.63	38.27	1.00	3.74	NOT DETECTED			
44.	02-03-2023	70.69	42.58	23.34	29.75	1.00	3.88	NOT DETECTED			
45.	06-03-2023	87.43	44.51	32.74	39.46	1.14	4.15	NOT DETECTED			
46.	09-03-2023	76.57	37.59	28.17	34.15	1.12	4.86	NOT DETECTED			
47.	13-03-2023	72.45	34.21	31.42	38.76	1.00	2.98	NOT DETECTED			



MoEF&CC (GOI) Recognized Environmental Laboratory under the EPA-1986 (12.01.2020 to17.03.2023) QCI-NABET Accredited EIA Consultant Organization GPCB Recognized Environmental Auditor (Schedule-II) ISO 9001:2015 Certified Company

Nam	e of Location	ADANI PORT – TUG Berth 600 KL Pupm House									
	Date of	Parameter with Results									
Sr. No.	Monitoring	PM <sub>10</sub> μg/m <sup>3</sup>	ΡΜ <sub>2.5</sub> μg/m <sup>3</sup>	SO₂ μg/m³	NO₂ µg/m³	CO mg/m <sup>3</sup>	ΗC μg/m³	Benzene µg/m³			
48.	16-03-2023	78.82	39.76	29.57	32.56	1.12	3.12	NOT DETECTED			
49.	20-03-2023	87.05	42.95	32.47	41.2	1.15	3.26	NOT DETECTED			
50.	23-03-2023	85.26	34.18	30.88	38.65	1.00	4.62	NOT DETECTED			
51.	27-03-2023	74.24	38.65	29.74	34.71	1.13	4.42	NOT DETECTED			
52.	30-03-2023	83.28	32.41	24.25	29.48	1.15	3.78	NOT DETECTED			
	ble Value as per NAAQMS	100.0	60.0	80.0	80.0	2.0		5.0			
Те	st Method	IS - 5182, Part- 23	UERL/AIR/ SOP/11	IS - 5182, Part - 2	IS - 5182, Part - 6	IS - 5182, Part - 10	Gas analyzer	IS – 5182, Part – 11			

Nikunj D. Patel (Chemist)



Jaivik S. Tandel (Manager - Operations)



MoEF&CC (GOI) Recognized Environmental Laboratory under the EPA-1986 (12.01.2020 to17.03.2023) QCI-NABET Accredited EIA Consultant Organization GPCB Recognized Environmental Auditor (Schedule-II)

ISO 9001:2015 Certified Company

ISO 45001:2018 Certified Company

	Results of Ambient Air Quality Monitoring										
Name	e of Location	PUB / Adani Hou	ise								
	Date of	Parameter with Results									
Sr. No.	Monitoring	PM <sub>10</sub> μg/m <sup>3</sup>	ΡΜ <sub>2.5</sub> μg/m <sup>3</sup>	SO₂ µg/m³	NO₂ µg/m³	CO mg/m <sup>3</sup>	HC µg/m³	Benzene µg/m³			
1.	03-10-2022	79.37	28.34	17.38	26.86	0.92	NOT DETECTED	NOT DETECTED			
2.	06-10-2022	83.47	36.86	19.63	23.26	1.15	NOT DETECTED	NOT DETECTED			
3.	10-10-2022	82.38	32.12	17.88	29.10	1.00	NOT DETECTED	NOT DETECTED			
4.	13-10-2022	73.48	29.73	18.39	26.24	1.12	NOT DETECTED	NOT DETECTED			
5.	17-10-2022	84.32	26.46	24.96	31.82	1.00	NOT DETECTED	NOT DETECTED			
6.	20-10-2022	88.74	37.94	23.58	29.39	1.10	NOT DETECTED	NOT DETECTED			
7.	27-10-2022	75.93	23.63	29.34	37.43	0.96	NOT DETECTED	NOT DETECTED			
8.	28-10-2022	81.29	32.45	22.25	31.98	1.13	NOT DETECTED	NOT DETECTED			
9.	31-10-2022	78.64	39.41	31.48	38.71	1.00	NOT DETECTED	NOT DETECTED			
10.	03-11-2022	83.21	27.43	11.24	16.78	1.00	4.72	NOT DETECTED			
11.	07-11-2022	78.23	21.25	14.78	20.15	1.15	3.29	NOT DETECTED			
12.	10-11-2022	65.78	31.16	17.89	24.56	0.94	5.63	NOT DETECTED			
13.	14-11-2022	77.58	22.47	23.45	31.36	1.00	5.09	NOT DETECTED			
14.	17-11-2022	81.24	26.28	26.78	30.15	1.00	4.37	NOT DETECTED			
15.	21-11-2022	83.45	34.56	23.10	28.15	1.15	4.86	NOT DETECTED			



MoEF&CC (GOI) Recognized Environmental Laboratory under the EPA-1986 (12.01.2020 to17.03.2023) QCI-NABET Accredited EIA Consultant Organization GPCB Recognized Environmental Auditor (Schedule-II) ISO 9001:2015 Certified Company

ISO 45001:2018 Certified Company

Name of Location		PUB / Adani House									
	Date of	Parameter with Results									
Sr. No.	Monitoring	ΡΜ <sub>10</sub> μg/m <sup>3</sup>	ΡΜ <sub>2.5</sub> μg/m <sup>3</sup>	SO₂ µg/m³	NO <sub>2</sub> μg/m <sup>3</sup>	CO mg/m <sup>3</sup>	ΗC µg/m <sup>3</sup>	Benzene μg/m <sup>3</sup>			
16.	24-11-2022	73.45	28.51	22.45	27.14	0.95	2.98	NOT DETECTED			
17.	28-11-2022	80.12	23.83	19.25	22.53	1.00	4.12	NOT DETECTED			
18.	01-12-2022	84.42	23.57	16.38	26.47	1.16	3.72	NOT DETECTED			
19.	05-12-2022	68.54	21.75	19.43	25.79	1.00	4.76	NOT DETECTED			
20.	08-12-2022	82.71	24.17	26.19	34.27	1.10	4.88	NOT DETECTED			
21.	12-12-2022	76.83	29.96	28.77	37.36	1.13	4.26	NOT DETECTED			
22.	15-12-2022	86.53	32.78	21.91	27.52	1.00	3.57	NOT DETECTED			
23.	19-12-2022	83.36	31.26	27.62	33.13	1.16	3.72	NOT DETECTED			
24.	22-12-2022	79.16	34.04	25.12	31.98	1.00	3.14	NOT DETECTED			
25.	26-12-2022	73.58	29.36	22.65	29.07	1.00	3.64	NOT DETECTED			
26.	29-12-2022	85.63	36.42	26.83	36.17	1.15	4.12	NOT DETECTED			
27.	02-01-2023	72.36	29.62	13.28	31.34	1.00	2.96	NOT DETECTED			
28.	05-01-2023	84.27	24.38	26.73	34.86	1.12	3.59	NOT DETECTED			
29.	09-01-2023	81.63	27.47	17.38	26.47	1.00	3.26	NOT DETECTED			
30.	12-01-2023	75.38	37.24	26.77	32.14	1.00	4.83	NOT DETECTED			
31.	16-01-2023	87.31	26.48	16.64	27.92	1.15	4.89	NOT DETECTED			



MoEF&CC (GOI) Recognized Environmental Laboratory under the EPA-1986 (12.01.2020 to17.03.2023) QCI-NABET Accredited EIA Consultant Organization GPCB Recognized Environmental Auditor (Schedule-II)

ISO 9001:2015 Certified Company

ISO 45001:2018 Certified Company

Name of Location		PUB / Adani Ho	use								
	Date of	Parameter with Results									
Sr. No.	Monitoring	ΡΜ <sub>10</sub> μg/m <sup>3</sup>	ΡΜ <sub>2.5</sub> μg/m <sup>3</sup>	SO₂ μg/m³	NO₂ μg/m³	CO mg/m <sup>3</sup>	ΗC μg/m <sup>3</sup>	Benzene µg/m <sup>3</sup>			
32.	19-01-2023	64.38	39.63	21.94	31.23	1.13	3.26	NOT DETECTED			
33.	23-01-2023	73.29	32.47	29.58	38.96	1.17	2.13	NOT DETECTED			
34.	26-01-2023	69.04	36.72	26.16	37.53	1.13	2.79	NOT DETECTED			
35.	30-01-2023	84.27	27.84	18.24	26.48	1.12	3.74	NOT DETECTED			
36.	02-02-2023	89.28	34.79	23.85	27.13	1.17	4.83	NOT DETECTED			
37.	06-02-2023	73.59	29.82	21.29	29.75	1.00	2.37	NOT DETECTED			
38.	09-02-2023	86.27	39.84	32.06	43.27	1.17	4.72	NOT DETECTED			
39.	13-02-2023	77.33	32.61	31.29	37.55	0.95	2.79	NOT DETECTED			
40.	16-02-2023	76.52	31.28	24.66	31.74	1.00	3.16	NOT DETECTED			
41.	20-02-2023	63.38	34.39	28.17	37.93	1.00	4.33	NOT DETECTED			
42.	23-02-2023	88.56	41.39	23.72	33.84	1.15	3.69	NOT DETECTED			
43.	27-02-2023	73.41	38.69	31.43	36.16	1.00	3.48	NOT DETECTED			
44.	02-03-2023	75.41	40.62	27.17	34.29	0.95	4.03	NOT DETECTED			
45.	06-03-2023	86.36	36.17	25.74	31.58	0.98	3.12	NOT DETECTED			
46.	09-03-2023	78.72	32.96	24.68	28.49	1.14	4.18	NOT DETECTED			
47.	13-03-2023	74.17	41.22	28.54	35.25	1.12	2.96	NOT DETECTED			



MoEF&CC (GOI) Recognized Environmental Laboratory under the EPA-1986 (12.01.2020 to17.03.2023) QCI-NABET Accredited EIA Consultant Organization GPCB Recognized Environmental Auditor (Schedule-II)

ISO 9001:2015 Certified Company

ISO 45001:2018 Certified Company

Nam	e of Location	PUB / Adani Hou	B / Adani House								
	Date of	Parameter with Results									
Sr. No.	Monitoring	ΡΜ <sub>10</sub> μg/m <sup>3</sup>	ΡΜ <sub>2.5</sub> μg/m <sup>3</sup>	SO₂ μg/m³	NO₂ µg/m³	CO mg/m <sup>3</sup>	ΗC μg/m <sup>3</sup>	Benzene µg/m³			
48.	16-03-2023	84.23	36.71	28.16	34.86	1.00	3.55	NOT DETECTED			
49.	20-03-2023	88.98	42.58	31.32	39.13	1.12	3.75	NOT DETECTED			
50.	23-03-2023	76.63	35.93	29.65	36.29	1.00	4.25	NOT DETECTED			
51.	27-03-2023	86.24	31.47	26.96	31.83	1.14	3.38	NOT DETECTED			
52.	30-03-2023	89.58	38.25	19.63	25.58	1.11	3.15	NOT DETECTED			
	ble Value as per NAAQMS	100.0	60.0	80.0	80.0	2.0		5.0			
Те	st Method	IS - 5182, Part- 23	UERL/AIR/ SOP/11	IS - 5182, Part - 2	IS - 5182, Part - 6	IS - 5182, Part - 10	Gas analyzer	IS – 5182, Part – 11			

Nikunj D. Patel (Chemist)



Jaivik S. Tandel (Manager - Operations)



MoEF&CC (GOI) Recognized Environmental Laboratory under the EPA-1986 (12.01.2020 to17.03.2023) QCI-NABET Accredited EIA Consultant Organization GPCB Recognized Environmental Auditor (Schedule-II)

ISO 9001:2015 Certified Company

ISO 45001:2018 Certified Company

	Results of Noise Level Monitoring								
L	ocation Name	CT3 RMU-2							
Sr. No.	Sampling Date and			Noise Level Leq. d		1	1		
	Time	13-10-2022	14-11-2022	12-12-2022	12-01-2023	13-02-2023	13-03-2023		
1	06:00 to 07:00	63.4	62.8	61.2	59.9	61.9	64.6		
2	07:00 to 08:00	66.9	68.5	63.8	61.4	68.5	68.2		
3	08:00 to 09:00	63.2	67.4	62.8	68.6	64.7	66.7		
4	09:00 to 10:00	69.6	64.7	64.3	65.5	62.1	64.9		
5	10:00 to 11:00	61.2	64.1	68.5	66.1	67.5	63.6		
6	11:00 to 12:00	67.4	68.9	69.1	69.1	65.7	64.2		
7	12:00 to 13:00	68.8	67.1	64.2	64.2	62.4	64.9		
8	13:00 to 14:00	67.5	68.3	66.9	68.3	69.0	68.7		
9	14:00 to 15:00	65.2	64.2	63.6	63.6	64.2	63.6		
10	15:00 to 16:00	69.5	62.3	64.2	62.6	62.3	61.9		
11	16:00 to 17:00	65.5	69.4	63.9	63.9	68.6	68.4		
12	17:00 to 18:00	68.2	61.2	66.8	62.9	61.2	67.4		
13	18:00 to 19:00	68.7	68.4	64.4	63.7	67.2	63.4		
14	19:00 to 20:00	65.5	65.5	63.6	62.2	65.5	62.7		
15	20:00 to 21:00	60.7	65.4	65.4	65.4	63.4	60.5		
16	21:00 to 22:00	62.9	64.8	63.1	62.7	64.7	63.8		
Day Time <75 dB (A)									



MOEF&CC	(GOI)	Recogn	ized	Environmental
Laboratory u	nder the	EPA-1986	(12.01	.2020 to17.03.2023)

QCI-NABET Accredited EIA Consultant Organization GPCB Recognized Environmental Auditor (Schedule-II)

ISO 9001:2015 Certified Company

ISO 45001:2018 Certified Company

L	ocation Name	CT3 RMU-2								
Sr. No.	Sampling Date and		Noise Level Leq. dB(A) – Night Time							
Sr. NO.	Time	13-10-2022	14-11-2022	12-12-2022	12-01-2023	13-02-2023	13-03-2023			
1	22:00 to 23:00	62.4	59.2	59.6	59.0	60.3	62.4			
2	23:00 to 24:00	63.1	62.5	60.3	60.8	61.3	60.5			
3	24:00 to 01:00	57.5	61.2	63.2	62.2	61.2	58.5			
4	01:00 to 02:00	61.1	57.9	61.7	60.8	57.4	59.3			
5	02:00 to 03:00	62.7	57.4	62.1	62.1	58.3	56.8			
6	03:00 to 04:00	60.9	60.2	60.4	60.4	61.9	60.9			
7	04:00 to 05:00	58.4	61.8	64.5	63.1	61.8	62.6			
8	05:00 to 06:00	59.9	63.9	62.5	61.9	58.6	60.7			
	Night Time		<70 dB (A)							

**Test Method** 

IS: 9989 : 1981

Nikunj D. Patel (Chemist)



Jaivik S. Tandel (Manager - Operations)



MoEF&CC (GOI) Recognized Environmental Laboratory under the EPA-1986 (12.01.2020 to17.03.2023) QCI-NABET Accredited EIA Consultant Organization GPCB Recognized Environmental Auditor (Schedule-II)

ISO 9001:2015 Certified Company

ISO 45001:2018 Certified Company

	Results of Noise Level Monitoring								
L	ocation Name	Near Fire Station							
Sr. No.	Sampling Date and			Noise Level Leq. d		1	1		
	Time	06-10-2022	07-11-2022	05-12-2022	05-01-2023	06-02-2023	06-03-2023		
1	06:00 to 07:00	63.5	63.4	62.3	61.4	64.8	61.9		
2	07:00 to 08:00	64.3	67.8	63.6	66.8	61.6	63.6		
3	08:00 to 09:00	66.7	69.3	67.2	65.3	68.4	67.3		
4	09:00 to 10:00	62.8	61.3	63.0	67.5	65.3	66.8		
5	10:00 to 11:00	68.1	65.1	64.4	61.3	68.1	63.2		
6	11:00 to 12:00	63.2	68.3	66.8	62.8	67.2	65.1		
7	12:00 to 13:00	64.2	68.9	65.9	62.9	64.7	67.3		
8	13:00 to 14:00	66.9	66.7	63.5	61.4	68.3	68.1		
9	14:00 to 15:00	61.2	58.7	68.2	66.3	59.7	60.2		
10	15:00 to 16:00	64.8	67.5	62.6	65.7	68.4	65.3		
11	16:00 to 17:00	63.1	66.3	67.9	67.9	67.7	68.3		
12	17:00 to 18:00	60.8	67.1	61.4	64.7	61.0	63.2		
13	18:00 to 19:00	66.9	65.9	66.8	62.4	66.3	67.5		
14	19:00 to 20:00	61.3	64.2	64.2	64.2	65.1	63.9		
15	20:00 to 21:00	63.3	63.2	62.1	64.1	64.8	63.2		
16	21:00 to 22:00	58.7	61.3	61.3	63.6	62.6	64.8		
Day Time <75 dB (A)									



MoEF&CC	(GOI)	Recogn	ized	Environmental
Laboratory u	nder the	EPA-1986	(12.01	.2020 to17.03.2023)

QCI-NABET Accredited EIA Consultant Organization GPCB Recognized Environmental Auditor (Schedule-II)

ISO 9001:2015 Certified Company

ISO 45001:2018 Certified Company

L	ocation Name	Near Fire Station								
Sr. No.	Sampling Date and	Noise Level Leq. dB(A) - Night Time								
51.110.	Time	06-10-2022	07-11-2022	05-12-2022	05-01-2023	06-02-2023	06-03-2023			
1	22:00 to 23:00	59.2	58.6	60.9	58.4	56.8	54.8			
2	23:00 to 24:00	62.5	57.8	61.3	61.3	58.4	56.6			
3	24:00 to 01:00	62.3	61.2	59.6	59.3	60.2	58.5			
4	01:00 to 02:00	57.9	59.8	61.3	60.2	56.4	57.4			
5	02:00 to 03:00	60.3	60.4	59.8	59.8	57.3	58.4			
6	03:00 to 04:00	62.4	58.6	60.3	61.3	61.3	60.4			
7	04:00 to 05:00	61.5	61.3	59.5	59.5	60.2	58.7			
8	05:00 to 06:00	61.7	59.8	58.6	58.1	59.8	55.2			
	Night Time			<70 dI	В (А)					

**Test Method** 

IS: 9989 : 1981

Nikunj D. Patel (Chemist)



Jaivik S. Tandel (Manager - Operations)



MoEF&CC (GOI) Recognized Environmental Laboratory under the EPA-1986 (12.01.2020 to17.03.2023) QCI-NABET Accredited EIA Consultant Organization GPCB Recognized Environmental Auditor (Schedule-II)

ISO 9001:2015 Certified Company

ISO 45001:2018 Certified Company

	Results of Noise Level Monitoring										
L	ocation Name	ADANI PORT – TUG	Berth 600 KL Pump Ho								
Sr. No.	Sampling Date and	Noise Level Leq. dB(A) - Day Time									
	Time	10-10-2022	10-11-2022	08-12-2022	09-01-2023	09-02-2023	09-03-2023				
1	06:00 to 07:00	63.8	61.3	59.7	62.3	63.1	62.7				
2	07:00 to 08:00	65.4	65.4	62.7	64.8	64.4	61.3				
3	08:00 to 09:00	61.2	67.3	63.9	61.8	66.3	64.8				
4	09:00 to 10:00	67.4	64.3	63.2	62.3	67.5	68.3				
5	10:00 to 11:00	63.3	68.9	68.6	65.9	67.9	64.7				
6	11:00 to 12:00	68.8	67.3	63.6	68.1	68.4	67.5				
7	12:00 to 13:00	67.2	64.3	68.1	67.4	62.1	64.8				
8	13:00 to 14:00	61.5	67.1	65.4	68.2	68.3	67.2				
9	14:00 to 15:00	67.1	66.2	61.3	65.8	65.3	67.9				
10	15:00 to 16:00	60.4	69.8	64.9	64.9	68.1	66.5				
11	16:00 to 17:00	62.6	68.2	67.4	67.4	67.4	68.3				
12	17:00 to 18:00	68.2	65.3	67.3	64.2	61.7	62.5				
13	18:00 to 19:00	68.1	66.4	66.2	66.2	64.3	66.8				
14	19:00 to 20:00	65.2	61.3	69.7	69.7	63.2	64.1				
15	20:00 to 21:00	64.1	64.3	64.8	64.8	65.8	63.8				
16	21:00 to 22:00	62.3	63.9	63.4	58.4	62.8	60.9				
	Day Time			<75 d	В (А)						



MoEF&CC (GOI) Recognized Environmental Laboratory under the EPA-1986 (12.01.2020 to17.03.2023) QCI-NABET Accredited EIA Consultant Organization GPCB Recognized Environmental Auditor (Schedule-II) ISO 9001:2015 Certified Company

ISO 45001:2018 Certified Company

L	ocation Name	ADANI PORT – TUG	Berth 600 KL Pump He	ouse							
Sr. No.	Sampling Date and	Noise Level Leq. dB(A) - Night Time									
51. NO.	Time	10-10-2022	10-11-2022	08-12-2022	09-01-2023	09-02-2023	09-03-2023				
1	22:00 to 23:00	60.8	61.4	61.2	61.2	58.5	56.7				
2	23:00 to 24:00	63.5	62.3	61.8	61.8	61.8	60.4				
3	24:00 to 01:00	63.8	56.8	62.3	62.8	56.8	57.2				
4	01:00 to 02:00	62.7	59.5	60.9	60.7	58.5	57.7				
5	02:00 to 03:00	60.6	56.5	60.3	61.4	56.5	58.5				
6	03:00 to 04:00	61.4	58.8	61.5	61.5	57.3	58.5				
7	04:00 to 05:00	58.7	60.7	63.8	64.5	60.7	58.4				
8	05:00 to 06:00	54.7	61.4	62.4	62.7	62.4	59.9				
	Day Time			<70 d	В (А)						

**Test Method** 

IS: 9989 : 1981

Nikunj D. Patel (Chemist)



Jaivik S. Tandel (Manager - Operations)



MoEF&CC (GOI) Recognized Environmental Laboratory under the EPA-1986 (12.01.2020 to17.03.2023) QCI-NABET Accredited EIA Consultant Organization GPCB Recognized Environmental Auditor (Schedule-II)

ISO 9001:2015 Certified Company

ISO 45001:2018 Certified Company

	Results of Noise Level Monitoring									
L	ocation Name	PUB/Adani House								
Sr. No.	Sampling Date and	Noise Level Leq. dB(A) - Day Time								
	Time	03-10-2022	03-11-2022	01-12-2022	02-01-2023	02-02-2023	02-03-2023			
1	06:00 to 07:00	62.5	63.8	62.7	61.8	60.6	62.4			
2	07:00 to 08:00	66.1	61.4	64.2	63.5	62.5	61.8			
3	08:00 to 09:00	68.2	58.7	63.1	62.8	60.9	63.7			
4	09:00 to 10:00	62.4	62.6	65.6	62.4	63.2	63.2			
5	10:00 to 11:00	67.8	68.7	64.2	63.4	67.4	64.2			
6	11:00 to 12:00	64.0	63.4	67.9	69.6	65.2	61.8			
7	12:00 to 13:00	61.3	69.7	64.3	65.7	68.9	65.9			
8	13:00 to 14:00	65.9	62.1	63.2	64.2	64.8	63.1			
9	14:00 to 15:00	64.2	62.5	66.5	67.5	63.6	66.3			
10	15:00 to 16:00	63.7	61.8	65.2	67.1	61.8	62.9			
11	16:00 to 17:00	67.0	65.5	64.5	63.8	66.4	64.7			
12	17:00 to 18:00	65.3	64.1	65.1	64.9	67.9	64.3			
13	18:00 to 19:00	69.1	59.2	62.7	63.8	58.2	60.1			
14	19:00 to 20:00	66.7	68.3	61.3	65.4	67.0	63.4			
15	20:00 to 21:00	61.8	63.3	60.2	63.9	61.9	62.7			
16	21:00 to 22:00	60.4	66.3	60.8	62.5	65.3	61.2			
	Day Time			<75 (	1B (A)					



MoEF&CC (GOI) Recognized Environmental Laboratory under the EPA-1986 (12.01.2020 to17.03.2023) QCI-NABET Accredited EIA Consultant Organization GPCB Recognized Environmental Auditor (Schedule-II)

ISO 9001:2015 Certified Company

ISO 45001:2018 Certified Company

L	ocation Name	PUB/Adani House									
Sr. No.	Sampling Date and	Noise Level Leq. dB(A) - Night Time									
51. NO.	Time	03-10-2022	03-11-2022	01-12-2022	02-01-2023	02-02-2023	02-03-2023				
1	22:00 to 23:00	63.6	56.3	58.7	60.3	57.3	58.4				
2	23:00 to 24:00	64.2	57.8	61.6	62.3	56.2	54.2				
3	24:00 to 01:00	63.4	54.3	60.7	59.8	54.3	55.7				
4	01:00 to 02:00	64.1	58.6	60.6	60.6	57.4	58.3				
5	02:00 to 03:00	58.6	59.3	59.3	58.1	60.1	59.2				
6	03:00 to 04:00	58.2	55.8	60.5	59.2	56.3	57.9				
7	04:00 to 05:00	64.2	59.2	61.3	60.5	59.2	55.4				
8	05:00 to 06:00	61.3	57.4	62.7	61.3	58.3	57.8				
	Day Time			<70 (	јв (А)						

**Test Method** 

IS: 9989 : 1981



Nikunj D. Patel (Chemist)



Jaivik S. Tandel (Manager - Operations)



MoEF&CC (GOI) Recognized Environmental Laboratory under the EPA-1986 (12.01.2020 to17.03.2023) QCI-NABET Accredited EIA Consultant Organization GPCB Recognized Environmental Auditor (Schedule-II)

ISO 9001:2015 Certified Company

ISO 45001:2018 Certified Company

	Results of Stack Monitoring									
Sr. No.	Parameter	Unit	Hot Water System-1 (Liquid Terminal)	Hot Water System-2 (Liquid Terminal)	Thermic Fluid Heater (Bitumin-1)	Thermic Fluid Heater (Bitumin-2)	GPCB LIMIT	Method of Test		
		• •	• •	Oct-22						
1	Particulate Matter	mg/Nm <sup>3</sup>	21.19	23.64	23.72	22.96	150	IS 11255 (Part - 1)		
2	Sulphur Dioxide as SO <sub>2</sub>	ppm	6.63	7.24	9.03	9.84	100	IS 11255 (Part - 2)		
3	Oxides of Nitrogen as NO <sub>X</sub>	ppm	18.47	23.36	22.38	21.29	50	IS 11255 (Part - 7)		
			·	Nov-22						
1	Particulate Matter	mg/Nm <sup>3</sup>	22.79	21.44	22.37	21.47	150	IS 11255 (Part - 1)		
2	Sulphur Dioxide as SO2	ppm	7.26	6.63	8.69	8.32	100	IS 11255 (Part - 2)		
3	Oxides of Nitrogen as NOX	ppm	20.19	21.79	21.52	22.16	50	IS 11255 (Part - 7)		
				Dec-22						
1	Particulate Matter	mg/Nm <sup>3</sup>	22.48	22.92	22.89	22.36	150	IS 11255 (Part - 1)		
2	Sulphur Dioxide as SO <sub>2</sub>	ppm	6.84	6.89	9.08	9.16	100	IS 11255 (Part - 2)		
3	Oxides of Nitrogen as NO <sub>x</sub>	ppm	19.72	22.31	22.14	22.68	50	IS 11255 (Part - 7)		
				Jan-23						
1	Particulate Matter	mg/Nm <sup>3</sup>	22.83	23.18	23.48	22.79	150	IS 11255 (Part - 1)		
2	Sulphur Dioxide as SO <sub>2</sub>	ppm	7.12	7.13	9.83	9.58	100	IS 11255 (Part - 2)		
3	Oxides of Nitrogen as NO <sub>x</sub>	ppm	21.26	22.58	22.94	23.13	50	IS 11255 (Part - 7)		
								Continue		



	MoEF&CC (GOI) Recognized Environmental Laboratory under the EPA-1986 (12.01.2020 to17.03.2023)QCI-NABET Accredited EIA Consultant OrganizationGPCB Recognized Environmental A u ditor (Schedule-II)ISO 9001:2015 Certified CompanyISO 45001:2018 Certified Company									
Sr. No.	Parameter	Unit	Hot Water System-1 (Liquid Terminal)	Hot Water System-2 (Liquid Terminal)	Thermic Fluid Heater (Bitumin-1)	Thermic Fluid Heater (Bitumin-2)	GPCB LIMIT	Method of Test		
	Feb-23									
1	Particulate Matter	mg/Nm <sup>3</sup>	21.36	22.39	21.72	19.79	150	IS 11255 (Part - 1)		
2	Sulphur Dioxide as SO <sub>2</sub>	ppm	6.27	7.58	8.36	8.68	100	IS 11255 (Part - 2)		
3	Oxides of Nitrogen as NO <sub>x</sub>	ppm	19.89	22.94	20.52	21.56	50	IS 11255 (Part - 7)		
	• •		•	Mar-23						
1	Particulate Matter	mg/Nm <sup>3</sup>	21.14	21.85	19.38	18.78	150	IS 11255 (Part - 1)		
2	Sulphur Dioxide as SO <sub>2</sub>	ppm	6.58	7.32	8.14	7.46	100	IS 11255 (Part - 2)		
3	Oxides of Nitrogen as NO <sub>x</sub>	ppm	20.36	22.58	19.69	20.83	50	IS 11255 (Part - 7)		



Nikunj D. Patel (Chemist)



Jaivik S. Tandel (Manager - Operations)



MoEF&CC (GOI) Recognized Environmental Laboratory under the EPA-1986 (12.01.2020 to17.03.2023) QCI-NABET Accredited EIA Consultant Organization GPCB Recognized Environmental Auditor (Schedule-II) ISO 9001:2015 Certified Company

ISO 45001:2018 Certified Company

	Results of Stack Monitoring								
Sr.	Parameter	Unit	D.G. Set-6, 7 & 8 (1250 KVA - CT2) Common Stack	D.G. Set-9 (1500 KVA - CT3)	D.G. Set-10 (1500 KVA - CT3)	D.G. Set-11 (1500 KVA - CT3)	GPCB	Method of Test	
No.			Mar-23		Feb-23	·	LIMIT		
			17-03-2023	03-02-2023	03-02-2023	03-02-2023			
1	Particulate Matter	mg/Nm <sup>3</sup>	22.48	13.49	17.28	14.96	150	IS 11255 (Part - 1)	
2	Sulphur Dioxide as SO <sub>2</sub>	ppm	8.26	9.84	13.63	13.37	100	IS 11255 (Part - 2)	
3	Oxides of Nitrogen as NOx	ppm	17.85	21.69	24.71	17.81	50	IS 11255 (Part - 7)	
4	Carbon Monoxide	mg/Nm3	3.27	4.6	4.8	4.2		UERL/AIR/SOP/18	
5	Non Methyl Hydro Carbon	ppm	Not Detected	Not Detected	Not Detected	Not Detected		UERL/AIR/SOP/27	
Sr. No.	Parameter Unit		D.G. Set-12 (1500 KVA) - CT4	D.G. Set-13 (1500 KVA) - CT4	D.G. Set-14 (1500 KVA) - CT4	D.G. Set-1 (500 KVA) - DG House - MPT	GPCB LIMIT	Method of Test	
NO.				Feb-23					
			01-02-2023	01-02-2023	01-02-2023	18-12-2022			
1	Particulate Matter	mg/Nm <sup>3</sup>	19.27	22.39	19.36	18.73	150	IS 11255 (Part - 1)	
2	Sulphur Dioxide as SO <sub>2</sub>	ppm	7.84	8.68	7.73	7.42	100	IS 11255 (Part - 2)	
3	Oxides of Nitrogen as NOx	ppm	15.96	19.52	15.24	24.38	50	IS 11255 (Part - 7)	
4	Carbon Monoxide	mg/Nm3	4.13	4.46	3.92	2.69		UERL/AIR/SOP/18	
5	Non Methyl Hydro Carbon	ppm	Not Detected	Not Detected	Not Detected	Not Detected		UERL/AIR/SOP/27	



	&CC (GOI) Recognize tory under the EPA-1986 (12				Recognized Environmentc tor (Schedule-II		/ ISC / Cer	0 45001:2018 tified Company
Sr. No.	Parameter	Unit	D.G. Set-2 (500 KVA) - DG House - MPT	D.G. Set-3 (500 KVA) - DG House - MPT	D.G. Set-4 (500 KVA) - DG House - MPT	D.G. Set-5 (500 KVA) - DG House - MPT	GPCB LIMIT	Method of Test
NO.			Dec-22           18-12-2022         18-12-2022         18-12-2022					
1	Particulate Matter	mg/Nm <sup>3</sup>	23.74	21.47	26.68	23.74	150	IS 11255 (Part - 1)
2	Sulphur Dioxide as SO <sub>2</sub>	ppm	6.84	9.39	8.36	9.37	100	IS 11255 (Part - 2)
3	Oxides of Nitrogen as NOx	ppm	26.72	27.51	26.64	28.58	50	IS 11255 (Part - 7)
4	Carbon Monoxide	mg/Nm3	3.26	4.17	4.79	4.15		UERL/AIR/SOP/18
5	Non Methyl Hydro Carbon	ppm	Not Detected	Not Detected	Not Detected	Not Detected		UERL/AIR/SOP/27



Nikunj D. Patel (Chemist)



Jaivik S. Tandel (Manager - Operations)



MoEF&CC (GOI) Recognized Environmental Laboratory under the EPA-1986 (12.01.2020 to17.03.2023) QCI-NABET Accredited EIA Consultant Organization GPCB Recognized Environmental Auditor (Schedule-II) ISO 9001:2015 Certified Company

ISO 45001:2018 Certified Company

## **RESULTS OF BORE HOLE WATER**

SR.NO.	TEST PARAMETERS	UNIT	Pump House- 1	Pump House- 2	Pump House- 3	Near Unloading bays	Near ETP	TEST METHOD
			14-02-2023	14-02-2023	14-02-2023	14-02-2023	14-02-2023	
1.	pH @ 25 ° C		8.11	7.78	7.89	7.98	8.01	IS 3025(Part 11)1983
2.	Salinity	ppt	3.37	1.06	1.81	1.02	7.17	APHA 23 <sup>rd</sup> Ed.,2017,2520 B
3.	Oil & Grease	mg/L	BDL(MDL:2.0)	BDL(MDL:2.0)	BDL(MDL:2.0)	BDL(MDL:2.0)	BDL(MDL:2.0)	IS 3025(Part39)1991, Amd. 2
4.	Hydrocarbon	mg/L	Not Detected	Not Detected	Not Detected	Not Detected	Not Detected	GC/GCMS
5.	Lead as Pb	mg/L	BDL(MDL:0.01)	BDL(MDL:0.01)	BDL(MDL:0.01)	BDL(MDL:0.01)	BDL(MDL:0.01)	IS 3025 (PART 47) 1994
6.	Arsenic as As	mg/L	BDL(MDL:0.01)	BDL(MDL:0.01)	BDL(MDL:0.01)	BDL(MDL:0.01)	BDL(MDL:0.01)	APHA 23 <sup>rd</sup> Ed.,2017,3114-C
7.	Nickel as Ni	mg/L	0.076	0.022	0.033	0.015	0.127	IS 3025 (PART 54) 2003
8.	Total Chromium as Cr	mg/L	BDL(MDL:0.05)	BDL(MDL:0.05)	BDL(MDL:0.05)	BDL(MDL:0.05)	BDL(MDL:0.05)	IS 3025 (PART 52) 2003
9.	Cadmium as Cd	mg/L	0.042	BDL(MDL:0.003)	BDL(MDL:0.003)	BDL(MDL:0.003)	0.094	IS 3025(PART 41) 1992
10.	Mercury as Hg	mg/L	BDL(MDL:0.001)	BDL(MDL:0.001)	BDL(MDL:0.001)	BDL(MDL:0.001)	BDL(MDL:0.001)	APHA 23 <sup>rd</sup> Ed.,2017, 3112-B
11.	Zinc as Zn	mg/L	0.102	0.061	BDL(MDL:0.05)	BDL(MDL:0.05)	0.054	IS 3025(PART 49) 1994
12.	Copper as Cu	mg/L	BDL(MDL:0.05)	BDL(MDL:0.05)	BDL(MDL:0.05)	BDL(MDL:0.05)	BDL(MDL:0.05)	IS 3025 (PART 42) 1992
13.	Iron as Fe	mg/L	0.835	0.516	BDL(MDL:0.1)	BDL(MDL:0.1)	0.342	IS 3025(PART 53) 2003
14.	Insecticides/Pesticides	μg/L	Absent	Absent	Absent	Absent	Absent	USEPA 8081 B
15.	Depth of Water Level from Ground Level	meter	1.9	2.1	1.95	2.15	2	

Perel

Mr. Nilesh Patel

Sr. Chemist



Mr. Nitin Tandel Technical Manager



MoEF&CC (GOI) Recognized Environmental Laboratory under the EPA-1986 (12.01.2020 to17.03.2023) QCI-NABET Accredited EIA Consultant Organization GPCB Recognized Environmental Auditor (Schedule-II) ISO 9001:2015 Certified Company

ISO 45001:2018 Certified Company

## **RESULTS OF BORE HOLE WATER**

			Pump House-1	Pump House-2	Pump House-3	Near Unloading bays	Near ETP	
SR.NO.	TEST PARAMETERS	UNIT	04-08-2022	04-08-2022	04-08-2022	04-08-2022	04-08-2022	TEST METHOD
1.	pH @ 25 ° C		8.44	8.02	8.06	7.79	7.6	IS 3025(Part 11)1983
2.	Salinity	ppt	3.4	0.79	0.81	1.12	11.64	APHA 23 <sup>rd</sup> Ed.,2017,2520 B
3.	Oil & Grease	mg/L	BDL	BDL	BDL	BDL	BDL	IS 3025(Part39)1991, Amd. 2
4.	Hydrocarbon	mg/L	Not Detected	Not Detected	Not Detected	Not Detected	Not Detected	GC/GCMS
5.	Lead as Pb	mg/L	0.064	0.072	0.044	0.034	0.042	IS 3025 (PART 47) 1994
6.	Arsenic as As	mg/L	BDL(MDL:0.01)	BDL(MDL:0.01)	BDL(MDL:0.01)	BDL(MDL:0.01)	BDL(MDL:0.01)	APHA 23 <sup>rd</sup> Ed.,2017,3114-C
7.	Nickel as Ni	mg/L	0.114	0.101	0.09	0.069	0.105	IS 3025 (PART 54) 2003
8.	Total Chromium as Cr	mg/L	BDL(MDL:0.05)	BDL(MDL:0.05)	BDL(MDL:0.05)	BDL(MDL:0.05)	BDL(MDL:0.05)	IS 3025 (PART 52) 2003
9.	Cadmium as Cd	mg/L	BDL(MDL:0.003)	BDL(MDL:0.003)	BDL(MDL:0.003)	BDL(MDL:0.003)	BDL(MDL:0.003)	IS 3025(PART 41) 1992
10.	Mercury as Hg	mg/L	BDL(MDL:0.001)	BDL(MDL:0.001)	BDL(MDL:0.001)	BDL(MDL:0.001)	BDL(MDL:0.001)	APHA 23 <sup>rd</sup> Ed.,2017, 3112-B
11.	Zinc as Zn	mg/L	0.132	0.246	0.129	0.122	0.197	IS 3025(PART 49) 1994
12.	Copper as Cu	mg/L	BDL(MDL:0.05)	BDL(MDL:0.05)	BDL(MDL:0.05)	BDL(MDL:0.05)	BDL(MDL:0.05)	IS 3025 (PART 42) 1992
13.	Iron as Fe	mg/L	0.12	0.85	0.79	1.12	0.94	IS 3025(PART 53) 2003
14.	Insecticides/Pesticides	μg/L	Absent	Absent	Absent	Absent	Absent	USEPA 8081 B
15.	Depth of Water Level from Ground Level	meter	1.9	2.1	1.95	2.15	2	

Perel

Mr. Nilesh Patel Sr. Chemist



Mr. Nitin Tandel Technical Manager



MoEF&CC (GOI) Recognized Environmental Laboratory under the EPA-1986 (12.01.2020 to17.03.2023) QCI-NABET Accredited EIA Consultant Organization GPCB Recognized Environmental Auditor (Schedule-II) ISO 9001:2015 Certified Company

	Minimum Detection Limit									
	Ambient Air Quality Monitoring									
Sr. No.	Test Parameter	Unit	MDL							
1	Particulate Matter (PM10)	μg/m3	5 μg/m3							
2	Particulate Matter (PM2.5)	μg/m3	5 μg/m3							
3	Sulphur Dioxide (SO2)	μg/m3	4 μg/m3							
4	Nitrogen Dioxide (NO2)	μg/m3	5 µg/m3							
5	Carbon Monoxide (CO)	mg/m3	0.01 mg/m3							
6	Ammonia (NH3)	μg/m3	5 μg/m3							
7	Ozone (O3)	μg/m3	5 μg/m3							
8	Lead (Pb)	μg/m3	0.5 μg/m3							
9	Nickle (Ni)	ng/m3	1 ng/m3							
10	Arsenic (As)	ng/m3	1 ng/m3							
11	Benzene	μg/m3	1μg/m3							
12	Benzo(o)Pyrene	ng/m3	0.1 ng/m3							
14	Hydro Carbon	μg/m3	1 μg/m3							
	Stack Emission Monitoring									
Sr. No.	Test Parameter	Unit	MDL							
1	Suspended particulate matter	mg/Nm3	2 mg/Nm3							
2	Sulphur Dioxide SOX	mg/Nm3	4 mg/Nm3							
3	Oxides of Nitrogen NOX	mg/Nm3	5 mg/Nm3							



MoEF&CC (GOI) Recognized Environmental Laboratory under the EPA-1986 (12.01.2020 to17.03.2023) QCI-NABET Accredited EIA Consultant Organization GPCB Recognized Environmental Auditor (Schedule-II)

ISO 9001:2015 Certified Company

	ETP Water				
Sr. No.	Test Parameter	Unit	MDL		
1	Colour	Pt. Co. Scale	5		
2	pH @ 27 ° C		2		
3	Temperature	0C	5		
4	Total Suspended Solids	mg/L	4		
5	Total Dissolved Solids	mg/L	4		
6	COD	mg/L	2		
7	BOD (3 days at 27 0C)	mg/L	1		
8	Chloride (as Cl) -	mg/L	1		
9	Oil & Grease	mg/L	2		
10	Sulphate (as SO4)	mg/L	1		
11	Ammonical Nitrogen	mg/L	2		
12	Phenolic Compound	mg/L	0.1		
13	Copper as Cu	mg/L	0.05		
14	Lead as Pb	mg/L	0.01		
15	Sulphide as S	mg/L	0.05		
16	Cadmium as Cd	mg/L	0.003		
17	Fluoride as F	mg/L	0.2		
18	Residual Chlorine	mg/L	0.1		
19	Percent Sodium	%			
20	Sodium Absorption ratio				



MoEF&CC (GOI) Recognized Environmental Laboratory under the EPA-1986 (12.01.2020 to17.03.2023) QCI-NABET Accredited EIA Consultant Organization GPCB Recognized Environmental Auditor (Schedule-II)

ISO 9001:2015 Certified Company

	MARINE WATER				
Sr. No.	Test Parameter	Unit	MDL		
1	рН		5		
2	Temperature	oC	5		
3	Total Suspended Solids	mg/L	4		
4	BOD (3 Days @ 27oC)	mg/L	1		
5	Dissolved Oxygen	mg/L	0.2		
6	Salinity	ppt	0.01		
7	Oil & Grease	mg/L	2		
8	Nitrate as NO <sub>3</sub>	μmol/L	0.4		
9	Nitrite as NO <sub>2</sub>	μmol/L	0.04		
10	Ammonical Nitrogen as NH <sub>3</sub>	μmol/L	0.8		
11	Phosphates as PO <sub>4</sub>	µmol/L	0.4		
12	Total Nitrogen	μmol/L	2.2		
13	Petroleum Hydrocarbon	μg/L	0.1		
14	Total Dissolved Solids	mg/L	4		
15	COD	mg/L	2		



White House, Near G.I.D.C. Office, Char Rasta, Vapi-396 195, Gujarat, India. Phone : +91 260 2433966 / 2425610 Email : response@uerl.in Website : www.uerl.in

MoEF&CC (GOI) Recognized Environmental Laboratory under the EPA-1986 (12.01.2020 to17.03.2023) QCI-NABET Accredited EIA Consultant Organization GPCB Recognized Environmental Auditor (Schedule-II)

ISO 9001:2015 Certified Company

ISO 45001:2018 Certified Company

	Sea SEDIMENT		
Sr. No.	Test Parameter	Unit	MDL
1	Organic Matter	%	0.5
2	Phosphorus as P	μg/g	1
3	Texture		
4	Petroleum Hydrocarbon	μg/g	0.1
5	Aluminum as Al	%	0.1
6	Total Chromium as Cr+3	μg/g	2
7	Manganese as Mn	μg/g	1
8	Iron as Fe	%	0.1
9	Nickel as Ni	μg/g	1
10	Copper as Cu	μg/g	1
11	Zinc as Zn	μg/g	1
12	Lead as Pb	μg/g	1
13	Mercury as Hg	µg/g	0.05



White House, Near G.I.D.C. Office, Char Rasta, Vapi-396 195, Gujarat, India. Phone : +91 260 2433966 / 2425610 Email : response@uerl.in Website : www.uerl.in

MoEF&CC (GOI) Recognized Environmental Laboratory under the EPA-1986 (12.01.2020 to17.03.2023) QCI-NABET Accredited EIA Consultant Organization GPCB Recognized Environmental Auditor (Schedule-II)

ISO 9001:2015 Certified Company

ISO 45001:2018 Certified Company

	BORE HOLE WATER		
Sr. No.	Test Parameter	Unit	MDL
1	pH @ 25 ° C		5
2	Salinity	ppt	
3	Oil & Grease	mg/L	2
4	Hydrocarbon	mg/L	0.1
5	Lead as Pb	mg/L	0.01
6	Arsenic as As	mg/L	0.01
7	Nickel as Ni	mg/L	0.02
8	Total Chromium as Cr	mg/L	0.05
9	Cadmium as Cd	mg/L	0.003
10	Mercury as Hg	mg/L	0.001
11	Zinc as Zn	mg/L	0.05
12	Copper as Cu	mg/L	0.05
13	Iron as Fe	mg/L	0.1
14	Insecticides/Pesticides	μg/L	0.1
15	Depth of Water Level from Ground Level	meter	

# Annexure – 5



Sr.	Activity	Cost i	in Lacs)	Budgeted Cost (INR in Lacs)	
No.		2020 – 21	2021 – 22	2022 - 23	2022 - 23
1.	Environmental Study / Audit and Consultancy	6.2	6.82	7.32	11.05
2.	Legal & Statutory Expenses	10.58	10.52	12.32	12
3.	Environmental Monitoring Services	19.17	14.31	15.32	33
4.	Hazardous / Non-Hazardous Waste Management & Disposal	83.55	107.09	104.035	127.72
5.	Environment Days Celebration and Advertisement / Business development	5.3	4.04	2.53	8.00
6.	Treatment and Disposal of Bio- Medical Waste	2.09	2.14	2.29	2.04
7.	Mangrove Plantation, Monitoring & Conservation	32.59	53.6	35.0	35.0
8.	Other Horticulture Expenses	689	921	956	979
9.	O&M of Sewage Treatment Plant and Effluent Treatment Plant (including STP, ETP of Port & SEZ & Common Effluent Treatment Plant)	148.49	252.27	141.33	164.46
10.	Expenditure of Environment Dept. (Apart from above head)	89.11	149.8	90.136	75.79
	Total	1086.08	1371.79	1366.28	1448.06

### Cost of Environmental Protection Measures

# Annexure – 6



### Compliance Report of CIA Study Environment Management Plan

S. No.	Identified environmenta I and social impacts for the fully developed scenario (year 2030)	Type of Impact & Magnitud e1	Environment management plans adopted or being adopted by APSEZ as per permits, clearances, applicable regulations and guidelines etc.	Additional Risk Mitigation Measures/ESMP	Responsible agency	Timeframe for implementation	Compliance
1.1	Land Use Change It is predicted that the built up land in the rural areas would increase by an order 50% from the baseline 2015. New settlements near the SEZ area might create slums. Unorganized urban development leading to poor sanitation and proliferation		APSEZ has developed two townships (Shantivan and Samudra) presently accommodati ng 1668 households. Necessary permissions from concerned authorities were already obtained for the development of townships and Associated infrastructure facilities.	The existing townships will be expanded to accommodate about 4 lakh people when the APSEZ is fully developed.	APSEZ	As and when Required	<ul> <li>APSEZ has developed two townships (Shantivan and Samudra) accommodating 2045 households and associated infrastructure facilities. Accommodation is made available for all interested employees working within Adani group &amp; SEZ industries. Out of which 96.87% Occupancies are accommodated within the townships and rest are available for employees working within APSEZ.</li> <li>At present 71 nos. of industries (processing &amp; non-processing) are present within the SEZ (54 nos. are in operation). Township facilities are also made by some of SEZ industries within Mundra town for their employees with basic infrastructure facilities and requirements.</li> <li>Most of the employees working in SEZ industries are residing in Mundra township having all basic requirements and associated facilities.</li> <li>The existing social infrastructure facilities are adequate for present development at APSEZ. The existing townships with associated facilities will be</li> </ul>

S. No.	Identified environmenta I and social impacts for the fully developed scenario (year 2030)	Type of Impact & Magnitud e1	Environment management plans adopted or being adopted by APSEZ as per permits, clearances, applicable regulations and guidelines etc.	Additional Risk Mitigation Measures/ESMP	Responsible agency	Timeframe for implementation	Compliance
	of vectors and disease.						expanded as per requirement. APSEZ has also been granted permission for receiving domestic sewage @ 2.5 MLD from Mundra village (which was earlier discharged into open area within Mundra region) into wastewater treatment plant for treatment and disposal. APSEZ has already started receiving of domestic sewage from Mundra, which abates the poor sanitation and unhygienic condition within Mundra region. Total project cost for laying domestic sewage underground pipeline with other associated facilities from Mundra to APSEZ is 362 Lacs.
1.2	Once the project is fully developed, due to increase in built up land in the APSEZ area, there will be an increase in the storm water runoff from the facility.	Level-1	The study area experiences scanty rainfall less than 400 mm/year. Considering the natural gradient, ASPEZ have designed and implemented storm water	Technical feasibility study can be carried out to explore the possibility of developing storm water collection ponds to utilize maximum possible storm water runoff for dust suppression in the coal yard areas during non-rainy days.	APSEZ	Technical Study - one time, Implementation - Continual process	Presently, ~ 51.7 % of the total SEZ is developed. Based on technical studies, At present all existing coal yards are designed with drain, for collection of water during water sprinkling and rainfall, which is carried away to dump pond. Supernatant water from dump pond is being collected and used for dust suppression activities or after sedimentation, discharged to sea. Details of drain and dump pond has been submitted in along with EC compliance report (Oct 19 to March 20). Analysis of said water discharging into sea during monsoon season is being carried out (twice in a year during monsoon) through NABL / MoEF&CC accredited laboratory. Analysis report of the same shows there is

S. No.	Identified environmenta I and social impacts for the fully developed scenario (year 2030)	Type of Impact & Magnitud e1	Environment management plans adopted or being adopted by APSEZ as per permits, clearances, applicable regulations and guidelines etc.	Additional Risk Mitigation Measures/ESMP	Responsible agency	Timeframe for implementation	Compliance
			drains in the existing facility to meet the peak daily rainfall of 440 mm/hr. Hence flooding of water in the neighboring areas is not envisaged.				no any contamination. The report was submitted in the last compliance period Apr'22 to Sep'22. During compliance period FY 2022-23, total recorded rain fall was <b>1025 mm</b> observed, which was much less than the design capacity of existing storm water drainage system. So our existing storm water management facility is adequate to handle the storm water runoff from the area. Hence flooding of water in the neighboring areas is not envisaged.
			As per the directions given in the environment al clearance issued for the proposed Multi- Product SEZ and CRZ clearance for Desalination, sea water intake, outfall	The channel depth in all the natural streams shall be maintained to accommodate peak flood flow during the monsoon and periodical de- silting activities in the natural steams passing through the APSEZ area	APSEZ, District Administratio n* and Irrigation department	As and When Required	Presently there is no Desalination plant, sea water intake and outfall facility developed as part of EC & CRZ clearance of Multiproduct SEZ. The project will be designed and implemented as per requirement without disturbing the natural flow of rainwater in all the seasonal streams.

S. No.	Identified environmenta I and social impacts for the fully developed scenario (year 2030)	Type of Impact & Magnitud e1	Environment management plans adopted or being adopted by APSEZ as per permits, clearances, applicable regulations and guidelines etc.	Additional Risk Mitigation Measures/ESMP	Responsible agency	Timeframe for implementation	Compliance
			facility and pipeline project, the master plan of the project was designed and being implemented without disturbing the natural flow of rainwater in all the seasonal streams.				
1. 3	Due to conservatio n and protection of mangroves in the designated conservatio n area, it has been predicted	Positive Impact with ecologi cal benefits	In addition to conservation of the identified 1254 ha mangrove areas around Mundra port and SEZ, APSEZ has taken up large scale	APSEZ will continue mangrove afforestation as per the commitment made with concerned regulatory authority	APSEZ	Short Term	<ul> <li>APSEZ has carried out mangrove afforestation in 3890 ha. area across the coast of Gujarat till date. Total expenditure for the same till date is INR 1070.8 lakh.</li> <li>No further mangrove afforestation is pending w.r.t. commitment made with concerned regulatory authority for APSEZ, Mundra project.</li> <li>As per study conducted by NCSCM, Chennai in 2017, mangrove cover in and around APSEZ, Mundra has increased from 2094 Ha to 2340 ha (as compared between 2011 to 2017). The analysis has shown an</li> </ul>

S. No.	Identified environmenta I and social impacts for the fully developed scenario (year 2030)	Type of Impact & Magnitud e1	Environment management plans adopted or being adopted by APSEZ as per permits, clearances, applicable regulations and guidelines etc.	Additional Risk Mitigation Measures/ESMP	Responsible agency	Timeframe for implementation	Compliance
	that the current mangrove footprint area would marginally increase in next 15 years due to natural growth. This will enhance the overall biodiversity in the local coastal eco- system.		mangrove afforestation activities in an area of more than 2800 ha at various locations across the coast of Gujarat state in consultation with various organizations				overall growth of 246 ha. The cost for said study was INR 3.15 Cr.Recently study was carried out in the year 2019 and based on that there is an increase of mangrove cover between March 2017 (Total 2340) and September 2019 with an extent of 256 Ha (Total 2596 Ha Area) which is about 10.94% rise in growth rate, also It reveals that the mangrove and the tidal system in the creeks remained undisturbed over this period.Hence, there is an overall growth of mangroves in creeks in and around APSEZ, Mundra is 502 Ha between 2011 and 2019.Analysis of data between categories indicated that there was an increase in dense mangroves along with the conversion of scattered into sparse, that shows the growth of mangroves in a progressive direction.As a part of GCZMA recommendations and NCSCM mangrove conservation action plan, APSEZ has undertaken following activities.SRecommen dationsICompliance

S. No.	Identified environmenta I and social impacts for the fully developed scenario (year 2030)	Type of Impact & Magnitud e1	Environment management plans adopted or being adopted by APSEZ as per permits, clearances, applicable regulations and guidelines etc.	Additional Risk Mitigation Measures/ESMP	Responsible agency	Timeframe for implementation	Con	npliance		
							• • 1	Mangrove mapping and monitoring in and around APSEZ	•	APSEZ entrusted NCSCM, Chennai to carry out Monitoring of mangrove distribution in creeks in and around APSEZ and shoreline changes in Bocha island. As a part of this study, overall growth of mangroves in the creeks in and around APSEZ was assessed comparing Google earth images of 2017 & 2019 and it is observed that there was increase in mangrove cover between March 2017 and September 2019 to the extent of 256 Ha, which is about 10.7%. This suggests that the mangroves and the tidal system in the creeks remain undisturbed over this period. Analysis of data between categories indicated that

S. No.	Identified environmenta I and social impacts for the fully developed scenario (year 2030)	Type of Impact & Magnitud e1	Environment management plans adopted or being adopted by APSEZ as per permits, clearances, applicable regulations and guidelines etc.	Additional Risk Mitigation Measures/ESMP	Responsible agency	Timeframe for implementation	Com	ipliance		
							2.	Tidal observation in creeks in and around APSEZ	•	there was an increase in dense mangroves and also conversion of scattered to sparse which also shows that the growth of mangroves in a progressive direction. Hence, there is an overall growth of mangroves in creeks in and around APSEZ, Mundra is 502 Ha between 2011 and 2019. The cost of the said study was INR 23.56 Lacs incurred by APSEZ. APSEZ carried out the tidal observations at locations similar to 2017 in Kotdi, Baradimata, Navinal, Bocha and Khari creeks under the guidance of NCSCM. The observed tidal ranges indicate that the creeks experience normal tidal ranges, adequate for the growth of mangroves.

S. No.	Identified environmenta I and social impacts for the fully developed scenario (year 2030)	Type of Impact & Magnitud e1	Environment management plans adopted or being adopted by APSEZ as per permits, clearances, applicable regulations and guidelines etc.	Additional Risk Mitigation Measures/ESMP	Responsible agency	Timeframe for implementation	Compli	iance		
							. A P g f	Removal of Algal and Prosopis growth rom nangrove preas	•	The cost of the said activity was INR 1.0 Lacs. Algal and Prosopis growth monitoring was done in and around mangrove area and algal encrustation was found in some of the mangrove areas, which has been removed manually. The cost of the said activity was INR 2.35 Lacs during the FY 2022-23. The details of Removal of Algal and Prosopis growth from mangrove areas is attached as <b>Annexure –3</b> .
							. o n ir ir g	surroundin ) communitie	•	Adani Foundation – CSR Arm of Adani group has done awareness camps/activities created in the community regarding importance of mangroves. Adani Foundation provides good Quality dry and green fodder to 24 Villages. Project is covering total 14116

S. No.	Identified environmenta I and social impacts for the fully developed scenario (year 2030)	Type of Impact & Magnitud e1	Environment management plans adopted or being adopted by APSEZ as per permits, clearances, applicable regulations and guidelines etc.	Additional Risk Mitigation Measures/ESMP	Responsible agency	Timeframe for implementation	Compliance
							Cattels / 3008 farmers and hence enhancing cattle productivity during last FY 2022-23. • Awareness of mangroves importance in surrounding communities & Fodder support - The expenditure for fodder supporting activities was approx. 200.89 Lacs during FY 2022-23 which was incurred by APSEZ.
							Individual Fodder <u>Cultivation:</u> Farmers were     Aware, Convince and trained     to cultivate super Napier     Grass as on farm projects to     reduce their Fodder     Dependency and expense.     With that effort 192 farmers     have Adopted and Cultivated     Super NAPIER Grass in 190-     acre area and produce 3800     Fodder Tons Yield annually,

S. No.	Identified environmenta I and social impacts for the fully developed scenario (year 2030)	Type of Impact & Magnitud e1	Environment management plans adopted or being adopted by APSEZ as per permits, clearances, applicable regulations and guidelines etc.	Additional Risk Mitigation Measures/ESMP	Responsible agency	Timeframe for implementation	Compliance	
							•	lead to save Approx Rs 52 Lacs of farmers. Grass Land development: AF converted 205 acres of denuded village common pastureland gauchar into fertile and productive grassland in Zarpara and siracha village to transform into Fodder Sustain village with Community participation and responsibility for maintain and Monitoring. Among that 18 Acre of Guchar land is fenced and sowed with Multispecies Green Fodder with Having Good nutritive value More than 2250 Cattle will sustain with Improving quality and Quantity of Milk.
							•	Other than this dedicated security guard with gate system deployed by APSEZ

S. No.	Identified environmenta I and social impacts for the fully developed scenario (year 2030)	Type of Impact & Magnitud e1	Environment management plans adopted or being adopted by APSEZ as per permits, clearances, applicable regulations and guidelines etc.	Additional Risk Mitigation Measures/ESMP	Responsible agency	Timeframe for implementation	Compliance
							across the coastal area and no unauthorized persons allowed within coastal as well as mangrove areas.         • APSEZ has celebrated the International Day for the Conservation of the Mangrove Ecosystem on July 26 <sup>th</sup> to raise awareness of the importance of mangrove ecosystems as "a unique, special and vulnerable ecosystem". The photographs of celebration were submitted in previous compliance period Apr'22 to Sep'22.         • Refer CSR report attached as Annexure – 2.         To comply with the GCZMA recommendations regarding mangrove monitoring at every 2 years, APSEZ earlier awarded work order to NCSCM, Chennai vide order no. 4802018994, dated 29/07/2022 with cost 23.77 Lacs for mangrove mapping in and around APSEZ, but due to some financial disputes and no

S. No.	Identified environmenta I and social impacts for the fully developed scenario (year 2030)	Type of Impact & Magnitud e1	Environment management plans adopted or being adopted by APSEZ as per permits, clearances, applicable regulations and guidelines etc.	Additional Risk Mitigation Measures/ESMP	Responsible agency	Timeframe for implementation	Compliance
							proper response from NCSCM side regarding resolution, the work order has been revoked. After that as suggested by Joint Review Committee in its report that mangrove related studies may be undertaken by different agencies on a rotation basis for a better review of the mangroves, APSEZ issued work order to the Gujarat Institute of Desert Ecology (GUIDE), Bhuj vide order no. 4802027981, dated 10/04/2023 for mangrove mapping in and around APSEZ, Mundra. The cost of said work is 23.60 Lacs (Including Taxes), which will be paid by APSEZ Other than this Adani Foundation – CSR Arm of Adani Group at Mundra-Kutch has initiated multi-species plantation of mangroves in Luni village in association with GUIDE, Gujarat. During 2018-2019 (Phase-I) multi- species mangrove plantation was carried out in 10 ha, during Phase-II (2019-2020) it was 02 ha and during Phase III (2020-2021) it is 01 ha. During FY 2021-22, 03 ha area coastal stretches have been planted with species. During current FY 2022-23, 04 Hector plantation has been planted with various species. Total 20 Ha. multi-species mangrove plantation has been carried out till March-23 association with M/s. GUIDE,
1. 4	Developmen t activities along the coast might cause		Detailed hydro- dynamic modelling and	It is recommended to map the coastal morphology (Shoreline) at	APSEZ	Continual Process	Shore line change study was carried out by M/s. Chola MS, Chennai (NABET accredited consultant) as a part of Waterfront Development Project – Expansion EIA study. The summary of the said study is as below.

S. No.	Identified environmenta I and social impacts for the fully developed scenario (year 2030)	Type of Impact & Magnitud e1	Environment management plans adopted or being adopted by APSEZ as per permits, clearances, applicable regulations and guidelines etc.	Additional Risk Mitigation Measures/ESMP	Responsible agency	Timeframe for implementation	Compliance
	certain changes in hydro- dynamic characterist ics along the shoreline. Shoreline of any area also can be influenced by storm surges and other natural processes.		shoreline change prediction for a fully developed APSEZ facility has been studied. The study reveals that the erosion and accretion in the study area at the end of 15th year will be within the designated criteria of ± 0.5 m/year. which reconfirms that the waterfront development activities of APSEZ would	least once in three years			To estimate the shoreline change due to the earlier approved waterfront development plan, a historical shoreline change assessment has been undertaken using the satellite imagery for a period of 2008 to 2018. In order to avoid any major errors in estimating the shoreline, the satellite data for similar tidal condition was considered for 2008, 2013 and 2018. AMBUR Methodology was used to study the historical analysis 10km radius stretch of shoreline on either side of the APSEZ project boundary has been considered for assessing the historical shoreline change scenario. The baseline shoreline change assessment depicts the influence of both natural causes and also possible changes in the shore due to various development activities in the study area during the designated period. For the purpose of this study, shoreline on left side of APSEZ is termed as West Side Shoreline and that of the right side as East Side Shoreline for ease of recognition. The maximum accretion and erosion rate of the west side shoreline over a period of 10 years during the year 2008 – 2018 are observed to be 4.78 m/yr and 1.93 m/yr respectively. The maximum accretion and erosion rate of the east side shoreline over a period of 10 years during the year 2008 – 2018 are observed to be 05 m/yr and 0.82 m/yr respectively.

S. No.	Identified environmenta I and social impacts for the fully developed scenario (year 2030)	Type of Impact & Magnitud e1	Environment management plans adopted or being adopted by APSEZ as per permits, clearances, applicable regulations and guidelines etc.	Additional Risk Mitigation Measures/ESMP	Responsible agency	Timeframe for implementation	Compliance
			pose insignificant impact on the Mundra shoreline.				APSEZ had also awarded work to the agency namely M/s. Gujarat Institute of Desert Ecology, Bhuj for carrying out Shoreline Change Assessment Study for Mundra region vide P.O. No. 4802013270 dated 30.03.2022. The cost of said study is INR 17.39 Lacs. Shore line change study was carried out by M/s. Gujarat Institute of Desert Ecology, Bhuj as a part of the Environmental Management Plan (EMP) compliance with the CIA study. In the present study, the rate of shoreline changes statistics on a time series of multiple shoreline positions of a totally 43 km coastline stretches (16 km on the west side and 27 km on the east side of Adani main port) on either side of Adani Ports and Special Economic Zone Ltd (APSEZL) has been taken into account for the calculation by using satellite images. As a part of the NGT direction, the shoreline change analysis has been carried out out for the years 2015- 2022 to study the immediate changes after the commissioning of the port and initiation of the activities (September 2015) for short-term variation for the year 2015-2022 using EPR method has been carried out. The details of the rate of shoreline changes (Short interval time) recorded from 2015 to 2022 are

S. No.	Identified environmenta I and social impacts for the fully developed scenario (year 2030)	Type of Impact & Magnitud e1	Environment management plans adopted or being adopted by APSEZ as per permits, clearances, applicable regulations and guidelines etc.	Additional Risk Mitigation Measures/ESMP	Responsible agency	Timeframe for implementation	Compliand	ce			
							summariz	ed in below	table.		
							Period	Name of the block	Average Shoreline Change(M /Year)	Shoreline	Change(M)
										Maximum Accretion	Maximum Erosion
							2015-	West Port	-11.43	39.86	-78.68
							2022	Eastern side	-26.60	191.32	-165.19
2	Regional Traffi	ic Manageme	ent Plan					eline Chang attached as			report of
2.	The	Level-1	As per the	Additional road	APSEZ	As and Whe	n Presently,	~ 51.7 % of	the total SE	Z is develo	ped. Based
1	projected		master plan	as per master		Required	on technio	cal studies,			
	traffic data as per the EIA Report of Multi- Product Special Economic Zone, the peak vehicular traffic from the port and SEZ		of APSEZ, eight artillery roads will be connected to either state highway or national highway for evacuating the goods from APSEZ. None of these roads	plan will be built in future based on the overall progress of the project. Currently about 25% of cargo from APSEZ is transported by Rail and the same will be enhanced to 40% when the facility			adequate APSEZ's of pipeline h the usage Additional considerin The facilit road will b	l road facilit ng future de ties for trar e enhanced I reduce the	te the exi bation thro d to ~34.2 ies will be b velopment. nsportation considerin	sting carg ugh rail / 8%, thereb wilt as per r of cargo g future de	o. Further, conveyer / y reducing master plan other than velopment,

S. Identifie S. environr No. I and soc impacts the fully develope scenario (year 20	nenta Impact & cial Magnitud for e1 ed	Environment management plans adopted or being adopted by APSEZ as per permits, clearances, applicable regulations and guidelines etc.	Additional Risk Mitigation Measures/ESMP	Responsible agency	Timeframe for implementation	Compliance
operation (includi support facilitie and co could to the ord 18,300 10,400 vehicles day respect	ng s lony) be in er of and s per ively could a e e in tions lage- y ction road	are passing through settlements, thereby avoiding traffic Congestions in the respective villages. The carrying capacity of the eight artillery roads connecting APSEZ is estimated to be about 16,000 PCU/hr as against the envisaged peak traffic volume of 4,500 PCU/hr.	is fully developed in future. This will further reduce the traffic volumes on the regional road network.			

S. No.	Identified environmenta I and social impacts for the fully developed scenario (year 2030)	Type of Impact & Magnitud e1	Environment management plans adopted or being adopted by APSEZ as per permits, clearances, applicable regulations and guidelines etc.	Additional Risk Mitigation Measures/ESMP	Responsible agency	Timeframe for implementation	Compliance
			Out of eight artillery roads considered in APSEZ master plan, seven roads were already developed and functional. APSEZ has been imparting Driver Training Programs to all their contractors to enhance awareness on road safety.	APSEZ can undertake technical feasibility of implementing Intelligent Transport System (ITS) for the freight carriers associated with their development activities.	APSEZ 8 GSRDC*	Long Term	APSEZ is being imparting the regular in-house training awareness program in different mode i.e., classroom, on-job training, virtual platform & Assessment by internal & external trainer to all drivers and employees on below topics: Basic induction Training for drivers ITV Driver Training ITV Driver Induction for Supervisor Defensive Driving for LMV & HMV Defensive Driving & BBS Driver Assessment Road accident & rescue Traffic Management & Road Signage Driving safety training RORO Driver training Road Safety

S. No.	Identified environmenta I and social impacts for the fully developed scenario (year 2030)	Type of Impact & Magnitud e1	Environment management plans adopted or being adopted by APSEZ as per permits, clearances, applicable regulations and guidelines etc.	Additional Risk Mitigation Measures/ESMP	Responsible agency	Timeframe for implementation	Compliance
							<ul> <li>Defensive Driving &amp; Emergency Action Plan</li> <li>Drivers Responsibilities &amp; Safe driving</li> <li>Emergency Rescue (Vehicle) Training</li> <li>Approx. 9307 Participants (On roll and contractual manpower) were benefitted from above trainings in compliance period Oct'22 to Mar'22. The same will be continued in future also.</li> <li>APSEZ has also implemented the Remote traffic management system (RTMS) to manage the traffic movements and capturing the violations to further improve the system.</li> <li>Following steps were taken by APSEZ to reduce the accidents.</li> <li>Handling and escorting of the ODC for ensuring the smooth movement on the roads.</li> <li>Traffic Awareness programs for the drivers and regular briefing of the drivers in the parking areas.</li> <li>Incident handling and root cause analysis for taking necessary action in order to avoid such incidents.</li> <li>BAC checks for the drivers in order to identify the intoxicated drivers and necessary action is being taken against them.</li> <li>Water spray drive at gates are being conducted on regular basis during night hours to avoid doziness by the driver while driving.</li> </ul>

S. No.	Identified environmenta I and social impacts for the fully developed scenario (year 2030)	Type of Impact & Magnitud e1	Environment management plans adopted or being adopted by APSEZ as per permits, clearances, applicable regulations and guidelines etc.	Additional Risk Mitigation Measures/ESMP	Responsible agency	Timeframe for implementation	Compliance
							<ul> <li>RTMS devices are being installed at 08 critical locations in order to capture speed violations and enforcing road safety regulations.</li> <li>Display of traffic signages and lane markings on road in coordination with the Civil team for ensuring road safety rules are being followed by the road users.</li> <li>We have approx. 100+ cameras which are being utilized for monitoring of traffic movement through CCTV and timely response in order to avoid any congestion and during traffic incidents.</li> <li>Regular traffic checks by Traffic Marshalls in order to ensure road safety rules (Wearing seat belt/Wearing helmet/Carrying driving license/Speed checks/Documents) is being followed by the drivers.</li> </ul>
							barriers/Cats eye/Spring Posts/Jersey Barriers) for lane segregation, Channelizing the traffic, at Junctions and indicating Caution for the road users.
3				eatment & disposal F			barriers/Cats eye/Spring Posts/Jersey Barriers) for lane segregation, Channelizing the traffic, at Junctions and indicating Caution for the road users.
3.	For a fully	No-	APSEZ is	As per the master	APSE	As and When	barriers/Cats eye/Spring Posts/Jersey Barriers) for lane segregation, Channelizing the traffic, at Junctions and indicating Caution for the road users. Presently there are two fresh water sources available
	For a fully developed		APSEZ is meeting the	As per the master plan and		As and When Required	barriers/Cats eye/Spring Posts/Jersey Barriers) for lane segregation, Channelizing the traffic, at Junctions and indicating Caution for the road users. Presently there are two fresh water sources available with APSEZ.
3.	For a fully developed APSEZ	No-	APSEZ is meeting the current	As per the master plan and permissions	APSE		barriers/Cats eye/Spring Posts/Jersey Barriers) for lane segregation, Channelizing the traffic, at Junctions and indicating Caution for the road users. Presently there are two fresh water sources available with APSEZ. Desalination Plant – 47 MLD
3.	For a fully developed APSEZ facility,	No-	APSEZ is meeting the current water	As per the master plan and permissions granted under	APSE		barriers/Cats eye/Spring Posts/Jersey Barriers) for lane segregation, Channelizing the traffic, at Junctions and indicating Caution for the road users. Presently there are two fresh water sources available with APSEZ. Desalination Plant – 47 MLD Gujarat Water Infrastructure Limited (GWIL) – 9 MLD
3.	For a fully developed APSEZ	No-	APSEZ is meeting the current	As per the master plan and permissions	APSE		barriers/Cats eye/Spring Posts/Jersey Barriers) for lane segregation, Channelizing the traffic, at Junctions and indicating Caution for the road users. Presently there are two fresh water sources available with APSEZ. Desalination Plant – 47 MLD

S. No.	Identified environmenta I and social impacts for the fully developed scenario (year 2030)	Type of Impact & Magnitud e1	Environment management plans adopted or being adopted by APSEZ as per permits, clearances, applicable regulations and guidelines etc.	Additional Risk Mitigation Measures/ESMP	Responsible agency	Timeframe for implementation	Compliance
	order of 4,30,000 m3/day (430 MLD). APSEZ will be sourcing majority of the water from the captive desalination plants, which will be developed in progressive manner.		water supply scheme and 47 MLD captive desalination plant at site. Necessary water allocation from concerned authorities was obtained and the same will be renewed from time to time as per the directions of state government.	4,50,000 m3/day (450 MLD) of desalination plants to meet the future demand. Hence stress on regional water resources due to these developmental projects will be less significant.			<ul> <li>industries including Adani Power Plant is an avg. of 23.86MLD.</li> <li>So presently, these sources are adequate to fulfill the current freshwater requirement of entire APSEZ including member units.</li> <li>The desalination plant of additional capacities will be installed on modular basis considering future requirement of APSEZ.</li> </ul>
3.2	Existing water demand in the Mundra taluk is estimated	Level-2	Adani Foundation has been contributing to various watershed	Adani Foundation is planning to implement the various water resource	APSEZ and CGWB*	Long Term	Water needs of APSEZ is being met through existing Desalination Plant of APSEZ and GWIL which may be further enhanced on modular basis. At present Ground water is not utilized for any activities within APSEZ. However various works are being carried out by Adani

S. No.	Identified environmenta I and social impacts for the fully developed scenario (year 2030)	Type of Impact & Magnitud e1	Environment management plans adopted or being adopted by APSEZ as per permits, clearances, applicable regulations and guidelines etc.	Additional Risk Mitigation Measures/ESMP	Responsible agency	Timeframe for implementation	Compliance
	as 8500 m3/day (@55 lpcd) and the potable and sanitation water needs would increase to 37,000 m3/day (@125 lpcd) in future when the area is fully grown into larger municipality due to induced economic growth. Water demand of the local communitie s is met through		development projects in the Mundra region to enhance ground water resources in the area. Adani Foundation has contributed about Rs. 300 Lakhs so far for the development of 18 check dams.	conservation programs in next ten years under various schemes.			<ul> <li>Foundation continuously under Water Conservation Work to achieve water security in Mundra region by Adani Foundation. Following works are carried out as a part of water conservation work since April – 2018.</li> <li>Water conservation Projects i.e. Roof Top Rain Water Harvesting, Desilting of Check dams, Bore Well Recharge and Pond deepening were taken up in past years, review and monitoring of all water harvesting structures had been taken up.</li> <li>To make connections between human actions and the level of biological diversity found within a habitat and/or ecosystem, this year Adani Foundation launch project "Sanrakshan" in coordination with GUIDE and Sahjeevan.</li> <li>Since, 10 years considerable Water Conservation Work carried out in Mundra Taluka. Due to satisfactory rain in current year 1.11 mtr ground water table increased as per increased in coastal belt of Mundra as per Government Figures.</li> <li>Our water conservation work is as below.</li> <li>Large number of water harvesting structure (18 Nos. of check dams in coordination with salinity department) and Augmentation of 3 check dams</li> <li>Ground recharge activities (pond deepening work for 61 ponds) individually and 26 ponds under</li> </ul>

S. No.	Identified environmenta I and social impacts for the fully developed scenario (year 2030)	Type of Impact & Magnitud e1	Environment management plans adopted or being adopted by APSEZ as per permits, clearances, applicable regulations and guidelines etc.	Additional Risk Mitigation Measures/ESMP	Responsible agency	Timeframe for implementation	Compliance
	Narmada water supply system to some extent, but largely depending on the ground water in the study area. Mundra block is reported to be a safe ground block as on date. Due to influx of people and rapid urbanizatio n due to the economic developmen t, there could be						<ul> <li>Sujlam Suflam Jal Abhiyan were built leading to a significant increase in water table and higher returns to the farmers</li> <li>New Pond Deepening Under Ajadi ka Amrut Mahotsav done in Goyarsama village Approx Deepening Capacity is 12000 Cum.</li> <li>Roof Top Rain Water Harvesting 145 Nos. (40 Nos current year) which is having 10,000 litre storage which is sufficient for one year drinking water purpose for 5 people family.</li> <li>Recharge Bore well 208 Nos which is best ever option to direct recharge the soil.</li> <li>Drip Irrigation approx. 1506 Farmers benefitted in coordination with Gujrat Green Revolution Company till date</li> <li>Bund construction on way of Nagmati River could save more than 575 MCFT water quantity which recharged in ground due to which bore well depth decreased by 50-100 Ft in Zarpara, Bhujpur and Navinal Vadi Vistar.</li> <li>Check dam gate valve construction at Bhujpur which controlled more than 350 MCFT water to go into sea and get recharged current year.</li> <li>Pond Pipeline work at Prasla Vistar Zarpara which increase recharge capacity more than 25% in 100 hector area.</li> </ul>

S. No.	Identified environmenta I and social impacts for the fully developed scenario (year 2030)	Type of Impact & Magnitud e1	Environment management plans adopted or being adopted by APSEZ as per permits, clearances, applicable regulations and guidelines etc.	Additional Risk Mitigation Measures/ESMP	Responsible agency	Timeframe for implementation	Compliance
	some stress on the ground water resources in future.						water (the main source of water) to facilitate the Agricultural activities as well as for drinking water. Adani foundation has spent approx. INR 7574.54 lakhs from April – 2018 to Mar– 2023 for CSR activities which also includes water conservation projects as mentioned above.
3.3	It is estimated that about 60,000 m3/day (60 MLD) of sewage will be generated from the APSEZ facility when the project is fully developed.	No Impact	Seven sewage treatment plants with an aggregate capacity of 3.1 MLD have already built at APSEZ. Treated sewage is utilized for greenbelt development and sewage is not discharged into either seasonal natural streams or	APSEZ is permitted to develop decentralized sewage treatment plants of total 62 MLD capacities. Existing sewage treatment facilities will be augmented progressively based on the development at APSEZ in future. Similar to existing practices, treated sewage will be utilized	APSEZ	As and When Required	Current installed capacity of wastewater treatment plants is 6.255 MLD (ETP, STPs & CETP) for treatment of effluent & sewage generated at various locations of APSEZ excluding wastewater treatment plants installed within induvial member units. Out of 54, only 4 operational industries within the SEZ are sending their partially treated industrial as well as domestic effluent to the CETP confirming to CETP inlet norms for further treatment and final disposal. Other SEZ industries have their own STPs / ETPs for treatment of wastewater generated from their industrial operation and discharging the treated water on land for horticulture purpose within their premises as per specific permission granted by SPCB. APSEZ also granted permission to treat 2.5 MLD of sewage generated from Mundra village through CETP and STP. Presently avg. 2.13 MLD of wastewater (in to ETP, STPs & CETP) is treated and being utilized on land for

S. No.	Identified environmenta I and social impacts for the fully developed scenario (year 2030)	Type of Impact & Magnitud e1	Environment management plans adopted or being adopted by APSEZ as per permits, clearances, applicable regulations and guidelines etc.	Additional Risk Mitigation Measures/ESMP	Responsible agency	Timeframe for implementation	Compliance
			marine environment.	for greenbelt development.			horticulture purpose within APSEZ premises during Oct'22 to Mar'23. Existing wastewater treatment plants are adequate to treat and handle the total effluent / sewage load considering current development. Existing wastewater treatment facilities will be augmented, or new plants will be developed on modular basis considering future requirement.
4	Air quality man	agement Pla	in .	I	1	l	
4.	Although all the regulated activities in the study area will be adopting promulgate d emission norms, total air emission mass discharge from the study area would increase.	Level-2	APSEZ and other thermal power plants have obtained valid consent to operate and have been operating the facilities as per the emission norms stipulated in respective consent	All existing and new industrial establishments will obtain requisite consents from GPCB and adhere to the stipulated emission norms regulations and guidelines issued by authorities from time to time.	APSEZ And Other Industries	Continual Process	<ul> <li>APSEZ has been granted requisite permissions from the concerned authorities with stipulated norms for air emission (flue gas as well as ambient air).</li> <li>Ambient Air Quality monitoring is being carried out by NABL accredited and MoEF&amp;CC authorized agency namely M/s. Unistar Environment and Research Labs Pvt. Ltd., Vapi for APL as per NAAQ standards, 2009. Stack emission monitoring is also being carried out on regular basis. Reports of the same are being submitted to the concerned authorities on regular basis.</li> <li>Adani power plant has installed continuous emission and air quality monitoring instruments as per CPCB Directive and submitting the reports also. Another power plant of CGPL is outside APSEZ area.</li> <li>The AAQM summary for last six months (Oct'22 to</li> </ul>

S. No.	Identified environmenta I and social impacts for the fully developed scenario (year 2030)	Type of Impact & Magnitud e1	Environment management plans adopted or being adopted by APSEZ as per permits, clearances, applicable regulations and guidelines etc.	Additional Risk Mitigation Measures/ESMP	Responsible agency	Timeframe for implementation	Compliance					
			orders.				Mar'23) are a	as below.				
			APSEZ and other two power plants are				Locations: 16 villages) Frequency: T			13 + API	_ – 3 incl	luding 4
			monitoring the ambient				Paramete	Unit	Min	Max	Averag e	Perm. Limit <sup>\$</sup>
			air quality on				PM <sub>10</sub>	µg/m <sup>3</sup>	41.79	89.86	75.53	100
			regular				PM <sub>2.5</sub>	$\mu g/m^3$	14.19	49.12	33.05	60
			intervals as per									
			GPCB/CPCB				SO <sub>2</sub>	µg/m³	8.80	36.63	22.40	80
			guidelines				NO <sub>2</sub>	µg/m³	11.30	43.65	29.48	80
			and the data is analyzed and				Values	recorded			Q standar pulated sl	
			presented to GPCB on monthly basis. Both the thermal				Approx. INR environment 2022-23, wh monitoring f	al monit nich also	oring a includ	ctivities les amb	during ient air	the FY
			power plants				Other indust	ries locat	ed with	in the SI	Z have c	btained
			located				requisite per			•		
			within the				for their res	•	•	•		
			study area				environment					
			have				comply with been ensure					
1			installed					sits. A				ng theil

S. No.	Identified environmenta I and social impacts for the fully developed scenario (year 2030)	Type of Impact & Magnitud e1	Environment management plans adopted or being adopted by APSEZ as per permits, clearances, applicable regulations and guidelines etc.	Additional Risk Mitigation Measures/ESMP	Responsible agency	Timeframe for implementation	Compliance
			emission and air quality monitoring instruments as per CPCB directive.				visits/inspections of member industries within SEZ and last visit was conducted during February to March, 20223 for EMS & compliance verification. During compliance verification, it was verified that monitoring of air emission was well within the permissible standards based on analysis reports. Same will be continued in future also. The monitoring reports of industries within SEZ are also being submitted to the regulatory authorities as a part of half yearly Compliance report of EC for Multi- Product SEZ.
				A common air quality management committee may be framed under the guidance of the State Pollution Control Board and district administration to manage regional level emission inventory data that can help to manage regional	APSEZ and Other Industries, Stakeholders, District Administratio n and GPCB*	Long Term And Continual	<ul> <li>APSEZ will co-operate and comply with the directions from concerned regulatory authorities for air quality management within APSEZ area. However, at present, APSEZ has formed Internal Environment Monitoring Committee, involving officials from APSEZ, Adani Power Limited and other SEZ member units with following role and responsibilities:</li> <li>Identification of sources of air &amp; noise emission and its dispersion in surrounding villages</li> <li>Remedial measures to eliminate, control, reduce or capture air &amp; noise emission</li> <li>Identify available resource to abate the air and noise emission</li> <li>Required additional resources for control of air and noise emission</li> </ul>

S. No.	Identified environmenta I and social impacts for the fully developed scenario (year 2030)	Type of Impact & Magnitud e1	Environment management plans adopted or being adopted by APSEZ as per permits, clearances, applicable regulations and guidelines etc.	Additional Risk Mitigation Measures/ESMP	Responsible agency	Timeframe for implementation	Compliance
				level air quality management goals.			<ul> <li>Drinking water and its testing of all the available fresh water sources in surrounding villages</li> <li>Identify any surrounding villages affected by organization's improper waste disposal mechanism.</li> <li>Last committee meeting was conducted on dated 11/04/2023 and below was the point of discussion for way forward.</li> <li>Brief introduction about the Environment Management Plan (EMP)</li> <li>All members conveyed his environment management practices, issue &amp; suggestions</li> <li>Discussed about the various ways to improve existing practice to control the emission in terms of Air, Water and Noise.</li> <li>Discussed about the cleaning of outside of the SEZ units.</li> <li>Discussed about the cleaning of outside of the sex units.</li> <li>Discussed about the management of rain water &amp; proper cleaning of the common storm water drainage system.</li> <li>Discussed about to increase more green belt area inside plant premises of SEZ units</li> </ul>

S. No.	Identified environmenta I and social impacts for the fully developed scenario (year 2030)	Type of Impact & Magnitud e1	Environment management plans adopted or being adopted by APSEZ as per permits, clearances, applicable regulations and guidelines etc.	Additional Risk Mitigation Measures/ESMP	Responsible agency	Timeframe for implementation	Compliance
	Release of		APSEZ has				APSEZ and all the industries within SEZ are complying to NAAQS and same is being ensured by APSEZ. The monitoring reports of industries within SEZ are being submitted to the regulatory authorities as part of half yearly Compliance report of EC for Multi-Product SEZ. Following safeguard measures are taken by APSEZ for
4. 2	particulate emissions from handling and storage of coal at the port and power plants would influence PM10 and PM2.5 concentrati on in the background air. This could pose some health impacts such as asthma and	Health Impact	been implementin g the following management plan to control emissions as per the applicable regulations and similar practices will be adopted in future: Entire bulk material handling facilities are mechanized. Regular water	All industries located in the APSEZ shall adhere to the emissions norms and minimum stack height guidelines issued by CPCB and consent to operate issued by Gujarat Pollution Control Board from time to time.	APSEZ and Other Industries	Continual Process	<ul> <li>abatement of dust emissions.</li> <li>Adequate stack heights to the Boilers, D.G. Sets, TFHs &amp; HWGs for proper dispersion of pollutants within APSEZ</li> <li>Using of liquid &amp; Gaseous fuels instead of solid fuels in Boilers, Thermic fluid heaters and hot water generators.</li> <li>Regular sprinkling on road and other open area</li> <li>Regular cleaning of roads</li> <li>Dry fog Dust Suppression System (DSS) in hopper, transfer towers and conveyor belts</li> <li>Use of water mist canon</li> <li>Closed type conveyor belts</li> <li>Regular sprinkling on coal heaps</li> <li>Covering other types of dry bulk cargo heaps</li> <li>Installation of wind breaking wall</li> <li>Development of greenbelt along the periphery of the storage yards/back up area</li> <li>Mechanized handling system for coal and other dry bulk cargo</li> <li>Wagon loading and truck loading through closed</li> </ul>

S. environmer No. I and social impacts for the fully developed scenario (year 2030	Magnitud e1	Environment management plans adopted or being adopted by APSEZ as per permits, clearances, applicable regulations and guidelines etc.	Additional Risk Mitigation Measures/ESMP	Responsible agency	Timeframe for implementation	Compliance					
	C.	sprinkling on				silo					
among t local communit s.	e	road and other open areas, regular cleaning of roads, dry fog dust suppression systems (DSS) in hoppers, transfer towers and conveyor belts, use of water mist canon, covered conveyor belts, regular sprinkling on coal heaps,				Adequate a FGDs, Bag provisions a plant. The stack of (Oct'22 to N Total Nos. o Frequency: Parameter PM SO <sub>2</sub> NO <sub>x</sub> Values Approx. INF environment 2022-23, w monitoring f All other inc provide ade measures for	Filters, re impli monitor Aar'23) a f Stack Monthl' Unit Unit Unit Mg/ Nm <sup>3</sup> Ppm ppm s recorde R 15.32 tal mon hich a for over dustries quate s	etc. and emented ring sum are as be s: 23 No: y / Half N GPCB Limit 150 100 50 ed confirm 2 Lakhs nitoring Iso inclu all APSE s located stack he	d adequ within t mary fo low. ćearly <u>6.18</u> 13.49 6.18 15.24 ns to the s is sper activitie udes am Z, Mundi within t	Max Part and a stace r last si 26.68 17.36 28.58 stipulated at by A so during abient a ra. SEZ are a pollution	k heights nal power x months 21.35 8.52 21.93 standards. PSEZ for p the FY ir quality adhere to on control

be of Environment management plans adopted or being adopted by APSEZ as per permits, clearances, applicable regulations and guidelines etc.	Additional Risk Mitigation Measures/ESMP	Responsible agency	Timeframe for implementation	Compliance
covering of other types of dry bulk cargo heaps by protective materials, installation of wind breaking wall, development of greenbelt along the periphery of the storage yards/back up area and mechanized handling system for coal and other dry	An internal Coal Dust Management Working Group shall be formed by APSEZ to effectively co- ordinate the approach to coal dust management and monitoring	APSEZ and Other Industries, Concerned Stake holders, District Administratio n*	Long Term	<ul> <li>is being inspected and ensured by APSEZ as well as SPCB officials on regular basis.</li> <li>As mentioned above, presently, APSEZ has formed Internal Environment Monitoring Committee, involving Officials of APSEZ, Adani Power Limited &amp; other member units, with specific role and responsibilities as defined above.</li> <li>The dry cargo is being handled by mechanized system and transported by covered conveyer system, trucks and rail wagons.</li> <li>Wind breaking wall is provided around the coal storage yards of APSEZ as well as Adani Power Plant.</li> <li>Adequate air pollution control measures like ESPs, FGDs, Bag Filters, etc. and adequate stack heights provisions within the thermal power plant for proper dispersion of pollutants.</li> <li>Green belt / plantation is provided around the periphery of dry cargo storage area and regular water sprinkling is also being done to abate the dust emission from coal hips.</li> <li>Last committee meeting was conducted on dated 11/04/2023 and below were the point of discussion for</li> </ul>
	act & management plans adopted or being adopted by APSEZ as per permits, clearances, applicable regulations and guidelines etc.	act & ynitudmanagement plans adopted or being adopted by APSEZ as per permits, clearances, applicable regulations and guidelines etc.Mitigation Measures/ESMPclearances, applicable regulations and guidelines etc.covering of other types of dry bulk cargo heaps by protective materials, installation of wind breaking wall, development of greenbelt along the periphery of the storage yards/back up area and mechanized handling system for coal and other dry bulk cargoAn internal Coal Dust Management Working Group shall be formed by APSEZ to effectively co- ordinate the approach to coal dust management and monitoring	act & pinitudmanagement plans adopted by APSEZ as per permits, clearances, applicable regulations and guidelines etc.Mitigation Measures/ESMPagencyAPSEZ as per permits, clearances, applicable regulations and guidelines etc. <td>act 8 pritud pritud or being adopted by APSEZ as per permits, clearances, applicable regulations and guidelines etc.Mitigation Measures/ESMPagencyimplementationAPSEZ as per permits, clearances, applicable regulations and guidelines etc.<!--</td--></td>	act 8 pritud pritud or being adopted by APSEZ as per permits, clearances, applicable regulations and guidelines etc.Mitigation Measures/ESMPagencyimplementationAPSEZ as per permits, clearances, applicable regulations and guidelines etc. </td

S. No.	Identified environmenta I and social impacts for the fully developed scenario (year 2030)	Type of Impact & Magnitud e1	Environment management plans adopted or being adopted by APSEZ as per permits, clearances, applicable regulations and guidelines etc.	Additional Risk Mitigation Measures/ESMP	Responsible agency	Timeframe for implementation	Compliance
			truck loading through closed silo. Both thermal power plants in the study area have installed electrostatic precipitators on the boilers and are meeting the emission norms as per the respective ECs granted. Due to installation of tall stacks as per CPCB guidelines and EC conditions, the relative air pollution impacts due				<ul> <li>Brief introduction about the Environment Management Plan (EMP)</li> <li>All members conveyed his environment management practices, issue &amp; suggestions</li> <li>Discussed about the various ways to improve existing practice to control the emission in terms of Air, Water and Noise.</li> <li>Discussed about the proper management of the canteen waste.</li> <li>Discussed about the cleaning of outside of the SEZ units.</li> <li>Discussed about the management of rain water &amp; proper cleaning of the common storm water drainage system.</li> <li>Discussed about proper segregation &amp; disposal of solid waste material.</li> <li>Discussed about to increase more green belt area inside plant premises of SEZ units</li> </ul>

S. No.	Identified environmenta I and social impacts for the fully developed scenario (year 2030)	Type of Impact & Magnitud e1	Environment management plans adopted or being adopted by APSEZ as per permits, clearances, applicable regulations and guidelines etc.	Additional Risk Mitigation Measures/ESMP	Responsible agency	Timeframe for implementation	Compliance
			to release of emissions from two power plants is insignificant.				
4. 3	Ships are one of the significant sources of SO2 and NOX emissions in the study area. Marine diesel engines on the ships often utilize fuel oils that might contain higher sulphur content. As per the internationa l best	Level-2	A Standard Operating Procedure (SOP) has be developed to be included as a part of APSEZ environment management plan to verify that all ships anchored at the port are adopting the MARPOL4 regulations.	The current global limit for Sulphur content of ships fuel oil is 3.5 % m/m (mass by mass). According to MARPOL, the new global cap on sulphur in the marine vessel fuels will be 0.50% m/m by the 1st January 2025. APSEZ should explore the possibility of providing shore power to the ships at the port	APSEZ and Ship Owners	Long Term	The ships coming to the APSEZ is complying with MARPOL and other shipping rules and regulations. APSEZ has already started providing shore power supply to the tugs (11 Nos.), dredgers (2 Nos.) and barges (1 No.). The feasibility of shore power will be explored and implemented on large scale for the visiting vessels to reduce idling stage ship emissions.

S. No.	Identified environmenta I and social impacts for the fully developed scenario (year 2030)	Type of Impact & Magnitud e1	Environment management plans adopted or being adopted by APSEZ as per permits, clearances, applicable regulations and guidelines etc.	Additional Risk Mitigation Measures/ESMP	Responsible agency	Timeframe for implementation	Compliance
<u> </u>	practices,			to reduce idling			
	these			stage ship			
	marine			emissions.			
	diesel						
	engines are						
	designed to						
	meet						
	MARPOL regulations						
	with NOX						
	emissions						
	less than						
	14.4						
	gram/Kwhr						
	of engine.						
	Due to						
	lower stack						
	heights of						
	the marine						
	diesel						
	engine, ship emissions						
	often gets						
	dispersed in						
	the local						
	environmen						
	t and might						
	pose risk of						

S. No.	Identified environmenta I and social impacts for the fully developed scenario (year 2030)	Type of Impact & Magnitud e1	Environment management plans adopted or being adopted by APSEZ as per permits, clearances, applicable regulations and guidelines etc.	Additional Risk Mitigation Measures/ESMP	Responsible agency	Timeframe for implementation	Compliance
	fumigation during the early morning and evening hours due to atmospheric inversion break-up periods.						
4. 4	Road vehicle emissions will be other major contributors to the air pollution in the region when the facility is fully developed.	Level-2	Not Applicable	Due to implementation of Bharat VI fuels (MoEF&CC)6 in near future the vehicular and diesel engine emissions will be reduced by about 50% from the current national levels. APSEZ should develop a robust contractor environmental policy to ensure that Bharat	APSEZ and All Industries	Short Term	<ul> <li>Presently, cargo evacuation through rail / conveyer / pipeline has increased to ~34.28 %, thereby reducing the usage of road.</li> <li>Vehicles having valid PUC certificate are only being allowed to enter within APSEZ area.</li> <li>In future, APSEZ will also explore the feasibility of using Electric Vehicles for internal cargo movement.</li> <li>APSEZ, has procured 183 nos. of Electrical Vehicle for internal cargo movement and will increase more nos. of E-ITVs in phase wise as per business requirement.</li> <li>As well as procured 05 nos. LMV E-Vehicles for manpower movement and proceed for 10 nos. of more E-Vehicle procurement.</li> </ul>

S. No.	Identified environmenta I and social impacts for the fully developed scenario (year 2030)	Type of Impact & Magnitud e1	Environment management plans adopted or being adopted by APSEZ as per permits, clearances, applicable regulations and guidelines etc.	Additional Risk Mitigation Measures/ESMP	Responsible agency	Timeframe for implementation	Compliance
				Stage VI emission norms are adopted by all their contractors and sub-contractors.			Electrification of Rail Corridor from Dhrub Railway Station to Adipur Railway Station is going on and approx. 85% work has completed & balance work will be completed at earliest. Electric Locomotive will help to reduce the gaseous emission and increase efficiency of transportation by rail.
5	Noise emissions						
5. 1	Noise emissions are envisaged from port operations, industrial operations and power plants in the study area. Any increase in noise levels beyond three	Level-1	Due to adoption of various mechanized operations at the waterfront development , the noise emissions from the port cargo handling will be minimal. An adequate greenbelt is being developed by	APSEZ, all the tenant industries and facilities within APSEZ are required to undertake noise monitoring at their facilities to demonstrate the compliance with the Noise level standards. Continuous noise recording units can be installed by APSEZ at facility boundary to address the	APSEZ	Continual Process	<ul> <li>Below Safeguard measures are already taken for abatement of noise emissions.</li> <li>Development of greenbelt along the periphery of the operational area.</li> <li>D.G. Sets having Acoustic enclosures.</li> <li>Maintenance of plant machineries and equipment's on regular frequency.</li> <li>Noise monitoring is being carried out by NABL accredited and MoEF&amp;CC authorized agency namely M/s. Unistar Environment and Research Labs Pvt. Ltd., Vapi as per permission granted and reports are being submitted to the concerned authorities on regular basis.</li> <li>The noise monitoring summary for last six months (Oct'22 to Mar'23) are as below.</li> </ul>

S. No.	Identified environmenta I and social impacts for the fully developed scenario (year 2030)	Type of Impact & Magnitud e1	Environment management plans adopted or being adopted by APSEZ as per permits, clearances, applicable regulations and guidelines etc.	Additional Risk Mitigation Measures/ESMP	Responsible agency	Timeframe for implementation	Complianc	e				
	decibels from the		APSEZ to further	community grievances, when			Locations: Frequency		a month	(24 hours	<u></u>	
	background levels would be		reduce any residual impacts due	ever required. To assess the overall site wide			Noise	Unit	Leq Max	Leq Min		Leq Perm. Limit <sup>\$</sup>
	perceived as noise		to noise emissions	compliance and also to address			Day Time	dB(A)	69.9	57.9	64.59	75
	nuisance (USEPA)7.		from the facility. Periodic	any community grievances related to noise			Night Time	dB(A)	64.8	52.6	59.43	70
			noise level monitoring programs were adopted by APSEZ. Predicted noise levels were found to be well within the designated noise standards for Industrial facilities.	issues due to operation of APSEZ facilities.			Approx. If environme 2022-23, monitoring All the res it can be surroundir All other ir monitor a permission confirmed Further, t grievances stakeholde	ntal mor which al g for overs ults are w inferred ng commu ndustries nd contro by APSE2 till date s/notice f	hitoring a so inclu all APSEZ yell within that th unity. located in ol the an d by SP Z as well a APSEZ	is spent activities des amb , Mundra. In the stan here no In the APS hbient no CB and as SPCB o has not	by AF during ient ai idards. F impacts EZ are a sise leve same on regul t recei	the FY r quality From this on the adhere to el as per is being ar basis. ved any

S. No.	Identified environmenta I and social impacts for the fully developed scenario (year 2030)	Type of Impact & Magnitud e1	Environment management plans adopted or being adopted by APSEZ as per permits, clearances, applicable regulations and guidelines etc.	Additional Risk Mitigation Measures/ESMP	Responsible agency	Timeframe for implementation	Compliance
				In order to address the public grievances related to noise from the facility, an internal Noise Management Committee can be formed by APSEZ to investigate the root cause and to develop and implement noise mitigation plans in the specific zones.	APSEZ	Continual Process	<ul> <li>As mentioned above, presently, APSEZ has formed Internal Environment Monitoring Committee, involving Officials of APSEZ, Adani Power Limited &amp; other member units, having role and responsibilities as defined above.</li> <li>Last committee meeting was conducted on dated 11/04/2023 and below were the point of discussion for way forward.</li> <li>Brief introduction about the Environment Management Plan (EMP)</li> <li>All members conveyed his environment management practices, issue &amp; suggestions</li> <li>Discussed about the various ways to improve existing practice to control the emission in terms of Air, Water and Noise.</li> <li>Discussed about the proper management of the canteen waste.</li> <li>Discussed about the cleaning of outside of the SEZ units.</li> <li>Discussed about the management of rain water &amp; proper cleaning of the common storm water drainage system.</li> <li>Discussed about proper segregation &amp; disposal of solid waste material.</li> <li>Discussed about to increase more green belt area inside plant premises of SEZ units</li> </ul>

S. No.	Identified environmenta I and social impacts for the fully developed scenario (year 2030)	Type of Impact & Magnitud e1	Environment management plans adopted or being adopted by APSEZ as per permits, clearances, applicable regulations and guidelines etc.	Additional Risk Mitigation Measures/ESMP	Responsible agency	Timeframe for implementation	Compliance
							No grievance received for noise related issues, and it is observed that ambient noise level are well within the permissible standards.
6	Surface water	quality (Terr	estrial and Marine	•			
6.	In general, release of untreated wastewater from industrial facilities would pose threat to water quality of streams, estuaries and marine water bodies.	Level -1	As per the master plan of APSEZ, 67 MLD of wastewater is expected to be generated from the fully developed project scenario, for which necessary permissions to set up decentralize d CETPs of various capacities are already obtained. Presently a CETP	As per the master plan of APSEZ, the existing CETP shall be augmented to 67 MLD in progressive manner based on the future demand. The facility should limit the marine discharge of treated industrial wastewater to 16 MLD as per the permits. Remaining treated wastewater shall be utilized for horticulture purpose.	APSEZ	As and When Required	<ul> <li>APSEZ has installed Common Effluent Treatment Plant (CETP) having 2.5 MLD capacities for treatment of partially treated effluent and sewage generated from industries within SEZ.</li> <li>Currently, CETP receives 914.24KLD (Avg.) hydraulic load and considering the current development scenario, existing CETP is adequate to treat and handle the total effluent load coming from industries within SEZ.</li> <li>Out of 54 only 4 industries within SEZ are sending their partially treated industrial as well as domestic effluent to the CETP confirming CETP inlet norms for further treatment and final disposal. Other industries within SEZ have their own STPs / ETPs for treatment of wastewater generated from their industrial operation and discharging the treated water on land for horticulture purpose within their premises as per permission granted by SPCB.</li> <li>The capacities of CETP will be enhanced on modular basis as per future requirement.</li> </ul>

S. No.	Identified environmenta I and social impacts for the fully developed scenario (year 2030)	Type of Impact & Magnitud e1	Environment management plans adopted or being adopted by APSEZ as per permits, clearances, applicable regulations and guidelines etc.	Additional Risk Mitigation Measures/ESMP	Responsible agency	Timeframe for implementation	Compliance
			capacity of 2.5 MLD is in place. Presently member units treat their effluents to meet the CETP inlet norms and then send it to CETP. Treated wastewater from CETP meets the stipulated discharge norms for utilization for greenbelt development within the APSEZ areas.				Presently avg. 2.13 MLD (from CETP, ETP & STPs) of treated water is being utilized on land for horticulture purpose within APSEZ premises during period Oct'22 to Mar'23 and no discharge is made to any other source.
			Online wastewater quality	Efforts shall be made to recycle complete treated	APSEZ	Based on outcome Techno- feasibility Study	Online continuous effluent monitoring system (CEQMS) installed at the discharge point of CETP to track any deviation from discharge norms. CEQMS is

S. No.	Identified environmenta I and social impacts for the fully developed scenario (year 2030)	Type of Impact & Magnitud e1	Environment management plans adopted or being adopted by APSEZ as per permits, clearances, applicable regulations and guidelines etc.	Additional Risk Mitigation Measures/ESMP	Responsible agency	Timeframe for implementation	Compliance
			monitoring systems are installed at CETP to ensure quality of treated effluent meets the requisite discharge norms. No wastewater from CETP is discharged into natural bodies as on date	wastewater for port operations and industrial operations of APSEZ in future based on a detailed techno- economic feasibility study.			connected with CPCB/GPCB server & data is continuous transferring in both servers. Presently entire quantity of treated water from CETP is used for gardening / horticulture purpose within APSEZ premises.
			Runoff during monsoon from coal storage yards is collected in sedimentatio n ponds (dump pond)	Storm water runoff from the facility during the first rain shall be sampled and analyzed for the presence of heavy metals or other criteria pollutants to	APSEZ	Continual	There are provision of drains around coal stack yard to carry to runoff water to dump ponds. This water is either used for dust suppression or after sedimentation (to remove residual dust), is allowed disposal to sea. Presently Marine monitoring is being carried out once in a month by NABL and MoEF&CC accredited agency namely M/s. Unistar Environment and Research Labs Pvt. Ltd., Vapi for APSEZ & APL both. The analysis reports of the same are being submitted to the

S. No.	Identified environmenta I and social impacts for the fully developed scenario (year 2030)	Type of Impact & Magnitud e1	Environment management plans adopted or being adopted by APSEZ as per permits, clearances, applicable regulations and guidelines etc.	Additional Risk Mitigation Measures/ESMP	Responsible agency	Timeframe for implementation	Complian	Ce						
			to remove any residual dust	adopt corrective and preventive actions to			concerne The marin	ne wat	er quali	ty mo	nitorin	g sum		for last
			particulates for further disposal into sea	protect the marine water quality. All red and			six month Locations Frequenc	s: 14 N	os. (APS	EZ – 9	ə + API	_ – 5)	ow.	
				hazard category industry within			TEST PARAM ETERS	UNIT		ative Su			Ilative B	ottom
				APSEZ shall adopt spill					Min	Ma x	Aver age	Min	Ma x	Aver age
				prevention and			рН		7.68	8.1 4	7.99	7.92	8.2 8	8.12
				control program and no effluents shall be			BOD	mg/L	BDL(M DL:1.0)	4.2	3.66	2.4	3.9	3.21
				discharged into storm water- drains.			TSS	mg/L	62	148	98.4 4	54	162	101.0 7
							DO	mg/L	4.1	6.2 2	5.31	4.6	6.3 2	5.52
							Salinity	ppt	35.56	37. 9	36.8 8	35. 02	37. 6	36.2 8
							TDS	mg/L	35108	372 1	359 14	356 14	378 4	3643 7
							Temper ature	oC	28	30. 2	29.0 4	28.2	30. 3	29.3
								1			BDL		Detecti	ion Limit ion Limit
							Арргох.	INR 1	5.32 La	ikhs i	is spe	nt by	APS	EZ for

S. No.	Identified environmenta I and social impacts for the fully developed scenario (year 2030)	Type of Impact & Magnitud e1	Environment management plans adopted or being adopted by APSEZ as per permits, clearances, applicable regulations and guidelines etc.	Additional Risk Mitigation Measures/ESMP	Responsible agency	Timeframe for implementation	Compliance
							environmental monitoring activities during the FY 2022-23, which also includes ambient air quality monitoring for overall APSEZ, Mundra.
			Detailed marine hydrodynami c modelling studies revealed that the current and proposed dredged soil disposal practices, sea water intake and outfall facilities and desalination plant outfall etc have shown insignificant impact on the marine eco-system. As part of	Good dredging practices shall be adopted by APSEZ: (i).Improving the dredging accuracy (ii).Improving onboard automation and monitoring, (iii). Reduce spill and loss, (iv). evaluating the need for installing silt screens near mangrove areas during the dredging phase operations, (v). Environment friendly dredging activities can be undertaken in such a way that	APSEZ	Long Term	<ul> <li>No capital dredging has been done, since Apr 2015. Dredged material generated during maintenance dredging is being disposed at designated locations within deep sea as identified by NIO.</li> <li>Dredging Management plan is adopted for carrying out dredging and management of dredge material. Presently there are 3 nos. (2 Nos. Cutter suction + 1 No. Trailer suction) of dredgers are in operation for dredging.</li> <li>Marine monitoring is being carried out once in a month by NABL and MoEF&amp;CC accredited agency namely M/s. Unistar Environment and Research Labs Pvt. Ltd., Vapi. The analysis reports of the same are being submitted to the concerned authorities on regular basis. Summary of marine water for the last six months is as mentioned above.</li> <li>The same practice will be continued in future also as per direction by MoEF&amp;CC as well as GPCB.</li> <li>Monitoring will be focused near ecological sensitive area in case of need to carryout capital dragging near such areas.</li> </ul>

S. No.	Identified environmenta I and social impacts for the fully developed scenario (year 2030)	Type of Impact & Magnitud e1	Environment management plans adopted or being adopted by APSEZ as per permits, clearances, applicable regulations and guidelines etc.	Additional Risk Mitigation Measures/ESMP	Responsible agency	Timeframe for implementation	Compliance
			the comprehensi ve environment al monitoring program, APSEZ has been adopting marine water and sediment quality monitoring on monthly basis.	the overall turbidity levels near the mangrove and ecologically sensitive zones shall not exceed 100 NTU or 200 mg/l of TSS (10% lethal level of fish) Existing marine monitoring program shall be continued as per the directions of MoEF&CC and GPCB.			
7	Groundwater q	uality and sa	linity ingress		1		
7. 1	While Mundra block is enjoying safe ground water status as on date	Level-2	APSEZ is not utilizing ground water for any type of use. APSEZ is meeting the	A dedicated desalination plant of capacity 4,50,000 m3/day (450 MLD) will be developed in progressive	APSEZ	As and When Required	Present source of water for various project activities is desalination plant of APSEZ and/or through Gujarat Water Infrastructure Limited (GWIL) and same is sufficient to meet the present water demand. APSEZ does not draw any ground water.
	(based on the data		current water	manner to meet the APSEZ			The desalination plant of additional capacities will be installed on modular basis considering future

S. No.	Identified environmenta I and social impacts for the fully developed scenario (year 2030)	Type of Impact & Magnitud e1	Environment management plans adopted or being adopted by APSEZ as per permits, clearances, applicable regulations and guidelines etc.	Additional Risk Mitigation Measures/ESMP	Responsible agency	Timeframe for implementation	Compliance
	published by CGWB), due to induced economic and population growth, use of ground water resources by the local people might increase in Mundra region. This might increase the TDS and chloride levels in the ground water in future.		demand through Narmada water supply scheme and 47 MLD captive desalination plant at site.	requirements.			development and requirement.
7. 2	Due to induced growth in	Level-2	Ground water is not drawn by	The Govt. of Gujarat, Narmada, Water	District Administratio	Long Term	APSEZ will co-operate and comply with the directions from concerned regulatory authorities.

S. No.	Identified environmenta I and social impacts for the fully developed scenario (year 2030)	Type of Impact & Magnitud e1	Environment management plans adopted or being adopted by APSEZ as per permits, clearances, applicable regulations and guidelines etc.	Additional Risk Mitigation Measures/ESMP	Responsible agency	Timeframe for implementation	Compliance
	the region, pressure on the available ground water source would increase and this could pose some threat to salinity ingress.		APSEZ for its operations. Natural streams (seasonal rivers) passing through the APSEZ area will not be disturbed, the micro- watershed in the area will not be disturbed. Due to the above reasons, the possibility of salinity ingress due to APSEZ development is not envisaged. Mundra and Anjar blocks	Resources, Water Supply & Kalpsar Dept.,(WRD)12 has been implementing various salinity ingress prevention projects	n*		<ul> <li>APSEZ does not draw any ground water for the fresh water requirement.</li> <li>However, Adani Foundation – CSR arm of Adani Group has carried out rainwater harvesting activities in the nearby villages for benefit of the locals.</li> <li>Water conservation Projects i.e. Roof Top Rain Water Harvesting, Desilting of Check dams, Bore Well Recharge and Pond deepening were taken up in past years, review and monitoring of all water harvesting structures had been taken up.</li> <li>To make connections between human actions and the level of biological diversity found within a habitat and/or ecosystem, this year Adani Foundation launch project "Sanrakshan" in coordination with GUIDE and Sahjeevan.</li> <li>Since, 10 years considerable Water Conservation Work carried out in Mundra Taluka. Due to satisfactory rain in current year 1.11 mtr ground water table increased as per increased in coastal belt of Mundra as per Government Figures.</li> <li>Our water conservation work is as below.</li> <li>Large number of water harvesting structure (18 Nos. of check dams in coordination with salinity department) and Augmentation of 3 check dams</li> </ul>

S. No.	Identified environmenta I and social impacts for the fully developed scenario (year 2030)	Type of Impact & Magnitud e1	Environment management plans adopted or being adopted by APSEZ as per permits, clearances, applicable regulations and guidelines etc.	Additional Risk Mitigation Measures/ESMP	Responsible agency	Timeframe for implementation	Compliance
			fall under fresh water to medium salinity zones. It can be observed that little variation was observed in the ground water salinity levels from year 2013 to 2016 across the Mundra and Anjar blocks. This aspect confirms that the overall salinity ingress from the shore into the land due to existing APSEZ				<ul> <li>Ground recharge activities (pond deepening work for 61 ponds) individually and 26 ponds under Sujlam Suflam Jal Abhiyan were built leading to a significant increase in water table and higher returns to the farmers</li> <li>New Pond Deepening Under Ajadi ka Amrut Mahotsav done in Goyarsama village Approx Deepening Capacity is 12000 Cum.</li> <li>Roof Top Rain Water Harvesting 145 Nos. (40 Nos current year) which is having 10,000 litre storage which is sufficient for one year drinking water purpose for 5 people family.</li> <li>Recharge Bore well 208 Nos which is best ever option to direct recharge the soil.</li> <li>Drip Irrigation approx. 1506 Farmers benefitted in coordination with Gujrat Green Revolution Company till date</li> <li>Bund construction on way of Nagmati River could save more than 575 MCFT water quantity which recharged in ground due to which bore well depth decreased by 50-100 Ft in Zarpara, Bhujpur and Navinal Vadi Vistar.</li> <li>Check dam gate valve construction at Bhujpur which controlled more than 350 MCFT water to go into sea and get recharged current year.Pond Pipeline work at Prasla Vistar Zarpara which increase recharge capacity more than 25% in 100 hector area.</li> </ul>

S. No.	Identified environmenta I and social impacts for the fully developed scenario (year 2030)	Type of Impact & Magnitud e1	Environment management plans adopted or being adopted by APSEZ as per permits, clearances, applicable regulations and guidelines etc.	Additional Risk Mitigation Measures/ESMP	Responsible agency	Timeframe for implementation	Compliance
			facilities and power plant outfalls are less significant.				With the objective of to preserve the rainwater to reduce the impact of salinity and recharge the ground water (the main source of water) to facilitate the Agricultural activities as well as for drinking water. Narmada Water Resources, Water Supply & Kalpsar Dept., (WRD)1 has been implementing various salinity ingress prevention projects. Under Sardar Sarovar canal project, Govt. of Gujarat has proposed to implement about 8200 Km stretch of water canal and the project is at various stages of implementation. Under this project about 112,000 ha of land in about 180 villages will be benefitted with irrigation needs. This will significantly reduce the pressure on the ground water resources in the region.
				While the individual industries in the study area will continue to undertake ground water quality	All Concerned Stakeholders, District Administratio n and CGWB*	Continual Process	<ul> <li>APSEZ (9 Locations – half yearly) &amp; Adani Power Ltd.</li> <li>(5 Locations – quarterly) is carrying out ground water sampling and reports of the same are being submitted to the regulatory authorities on regular basis.</li> <li>The summary of APSEZ ground water quality monitoring for last six months (Oct'22 to Mar'23) are as below.</li> </ul>

S. No.	Identified environmenta I and social impacts for the fully developed scenario (year 2030)	Type of Impact & Magnitud e1	Environment management plans adopted or being adopted by APSEZ as per permits, clearances, applicable regulations and guidelines etc.	Additional Risk Mitigation Measures/ESMP	Responsible agency	Timeframe for implementation	Compliance				
				monitoring as per			Nos. of Location	: 09			
				the environmental			Parameters	Unit	Min	Max	Averag e
				clearances			рН @ 25 ° С		7.06	8.44	7.78
				issued for the respective			Salinity	ppt	0.79	21.38	6.12
				projects, a			Oil & Grease	mg/L	BDL(MDL: 2.0)	BDL(M DL:2.0)	BDL(M DL:2.0)
				regional level ground water conservation			Hydrocarbon	mg/L	Not Detected	Not Detect ed	Not Detect ed
				action			Lead as Pb	mg/L	0.03	0.07	0.05
				committee can be formed under			Arsenic as As	mg/L	BDL(MDL: 0.01)	BDL(M DL:0.01 )	BDL(M DL:0.01 )
				the guidance of			Nickel as Ni	mg/L	0.04	0.37	0.13
				state ground water board and district			Total Chromium as Cr	mg/L	0.01	0.06	0.04
				Administration.			Cadmium as Cd	mg/L	0.05	0.19	0.11
							Mercury as Hg	mg/L	BDL(MDL: 0.001)	BDL(M DL:0.0 01)	BDL(M DL:0.0 01)
							Zinc as Zn	mg/L	0.12	0.27	0.18
							Copper as Cu	mg/L	0.07	0.07	0.07
							Iron as Fe	mg/L	0.12	1.12	0.64
							Insecticides/Pe sticides	µg/L	Absent	Absent	Absent
							Depth of Water Level from Ground Level	mete r	1.90	2.30	2.11
							Level from		BDL	– Below Det Ninimum Det	

S. No.	Identified environmenta I and social impacts for the fully developed scenario (year 2030)	Type of Impact & Magnitud e1	Environment management plans adopted or being adopted by APSEZ as per permits, clearances, applicable regulations and guidelines etc.	Additional Risk Mitigation Measures/ESMP	Responsible agency	Timeframe for implementation	Compliance
							<ul> <li>Approx. INR 15.32 Lakhs is spent by APSEZ for environmental monitoring activities during the FY 2022-23, which also includes ambient air quality monitoring for overall APSEZ, Mundra.</li> <li>The freshwater requirement of all the industries within SEZ is being satisfied through APSEZ. All the industries are encouraged to monitor ground water quality as per the permissions granted by competent authorities.</li> <li>As mentioned above, presently, APSEZ has formed Internal Environment Monitoring Committee, involving Officials of APSEZ, Adani Power Limited and other member units, having role and responsibilities as defined above.</li> <li>APSEZ will co-operate and comply with the directions from concerned regulatory authorities for ground</li> </ul>
							water management.
8	Waste Manage	ment				1	Descently ADCE7 has implemented Zasa waste
	Solid waste will be generated from		APSEZ has been adopting Zero waste	APSEZ will continue to adopt Zero Waste Initiative			Presently APSEZ has implemented Zero waste Initiatives as per 5R (Reduce, Reuse, Recycle, Recover & Reprocess) principles of waste management. At present, APSEZ has developed material recovery
8. 1	industrial activities of APSEZ and other	Level-2	Initiatives and the entire waste generated	and wastes will be segregated at source and disposed to	APSEZ	Continual Process	facility for 6.0 TPD capacities. A well-established system for segregation of dry & wet waste is in place. All wet waste (Organic waste) is being segregated & utilized for compost manufacturing and/or biogas

S. environr No. I and soc impacts the fully develop scenario (year 20	nenta Impact & xial Magnitud for e1	Environment management plans adopted or being adopted by APSEZ as per permits, clearances, applicable regulations and guidelines etc.	Additional Risk Mitigation Measures/ESMP	Responsible agency	Timeframe for implementation	Compliance
area includir Mundra town. T wastes would contain recycla materia constru	s in study ng rhese ble l, ctio ebris, inert l and etc. the e of ed ution ns terial	from existing operations is segregated and disposed to recycling vendors, thereby APSEZ has achieved zero landfill status as on date.	various recycling vendors, co- processing in cement plants. This initiative helps not only to reduce the waste to landfill significantly, but also to recycle the materials there by avoiding ecological impacts.			<ul> <li>generation for cooking purpose. The compost is further used by in house horticulture team for greenbelt development. Whereas dry recyclable waste is being sorted in various categories. Presently manual sorting is being done for sorting of different types of solid waste. Segregated recyclable materials such as Paper, Plastic, Cardboard, PET Bottles, Glass etc. are then sent to respective recycling units, whereas remaining non-recyclable waste is bailed and sent to cement plants for Co-processing as RDF (Refused Derived Fuel). The same practice will be continued in future also. APSEZ has also been recognized for Zero Waste to Landfill certification from reputed organization.</li> <li>APSEZ, Mundra is certified for Zero Waste to Landfill management system (ZWTL MS 2020) by TUVRheinland India Pvt. Ltd. (valid up to 31.05.2024). Details of the same were submitted as part of compliance report submission for the duration of Apr'21 to Sep'21.</li> <li>APSEZ is being done proper solid waste management in his operational area with 5R principale as per Waste Management Plan.</li> </ul>

S. No.	Identified environmenta I and social impacts for the fully developed scenario (year 2030)	Type of Impact & Magnitud e1	Environment management plans adopted or being adopted by APSEZ as per permits, clearances, applicable regulations and guidelines etc.	Additional Risk Mitigation Measures/ESMP	Responsible agency	Timeframe for implementation	Compliance
	and infrastructu re facilities, these wastes will enter into environmen t and would pose long term health impacts.						
8.2	Considering an average solid waste generation of 0.25 Kg/person/d ay, the estimated solid waste from facilities within APSEZ will be in the order of 100	Level-2	APSEZ has made a provision for central waste management facilities within the existing site based on the future needs. As part of the Zero Waste Initiatives, no landfill facilities will	The existing waste segregation and material recycling facilities will be augmented to dispose safely the wastes generated from APSEZ areas. Solid Waste Management Program shall be adopted and implemented as per Municipal	APSEZ	Continual Process	Industries located within the SEZ area are also complying with the waste management rules stipulated by statutory authorities and same is also being confirmed by APSEZ as well SPCB on regular basis.

S. No.	Identified environmenta I and social impacts for the fully developed scenario (year 2030)	Type of Impact & Magnitud e1	Environment management plans adopted or being adopted by APSEZ as per permits, clearances, applicable regulations and guidelines etc.	Additional Risk Mitigation Measures/ESMP	Responsible agency	Timeframe for implementation	Compliance
	TPD (36,500 TPA).		be installed at APSEZ.	Solid Waste Management Rules 2016 and Construction Waste Management Rules 2016			
8.3	About 35 TPD (13,000 TPA) of solid waste would be generated from the proposed industrial areas located outside the APSEZ area.	Level-2	As per the MSW Rules 2016 all the industrial facilities and SEZs are required to adopt waste segregation facilities at the respective properties and non- recyclable waste shall be disposed to landfill sites.	Solid Waste Management Program shall be adopted and implemented as per Municipal Solid Waste Management Rules 2016 and Construction Waste Management Rules 2016	All Industries	Continual Process	

S. No.	Identified environmenta I and social impacts for the fully developed scenario (year 2030)	Type of Impact & Magnitud e1	Environment management plans adopted or being adopted by APSEZ as per permits, clearances, applicable regulations and guidelines etc.	Additional Risk Mitigation Measures/ESMP	Responsible agency	Timeframe for implementation	Compliance
9	Ecological aspe	ects (terresti		1	1	1	
9.	About 1576 ha of shrub forest land contiguous to APSEZ area is applied for land diversion for various developmen tal activities. This might have certain level of changes in the biodiversity in the study area.	Level -1	It is noted that the designated forest land is free from any native vegetation and comprises of Prosopis juliflora. It is also noted that no endangered species are present at the shrub forests that are applied for land diversion. It is also noted that	APSEZ has approached concerned authorities for diversion of designated forest land. Suitable compensatory afforestation plan shall be adopted based on the recommendation s and directions of the concerned authorities. Due to adoption of compensatory afforestation program through a scientific manner, the overall ecological footprint in the district will be increased.	APSEZ/State Forest Department*	Long Term	ToR accorded by MoEF&CC on 30.11.2021 Additional studies as a part of ToR compliance completed by GUIDE and final report received. Draft EIA is being prepared by NABET Accredited consultant L&T Infrastructure PVT LTD. Draft CRZ maps received from NCESS, Kerala and the same is under review.

S. No.	Identified environmenta I and social impacts for the fully developed scenario (year 2030)	Type of Impact & Magnitud e1	Environment management plans adopted or being adopted by APSEZ as per permits, clearances, applicable regulations and guidelines etc.	Additional Risk Mitigation Measures/ESMP	Responsible agency	Timeframe for implementation	Compliance
			no forest produce is reported from this designated forest land parcel due to lack of economic importance of plant species reported in the shrub forest. It is also noted that no tribal lands are located in the designated forest land parcel. Hence there will not be any change in	Due to plantation of native tree species as part of greenbelt development, the overall biodiversity of the region will increase considerably when the project is fully developed.			

S. No.	Identified environmenta I and social impacts for the fully developed scenario (year 2030)	Type of Impact & Magnitud e1	Environment management plans adopted or being adopted by APSEZ as per permits, clearances, applicable regulations and guidelines etc.	Additional Risk Mitigation Measures/ESMP	Responsible agency	Timeframe for implementation	Compliance
			biodiversity due to the proposed diversion.				
9. 2	Mangrove conservatio n areas are located adjacent to the APSEZ area. Accidental discharges of industrial effluents into the marine environmen t would pose certain ecological risk.	Level -1	No development activities will be undertaken within mangrove conservation areas. APSEZ has taken up large scale mangrove afforestation activities in an area of more than 2800 ha at various locations across the coast of Gujarat state in	Mangrove footprint and health status shall be monitored annually	APSEZ	Continual Process	As per study conducted by NCSCM in 2017, mangrove cover in and around APSEZ, Mundra has increased from 2094 Ha to 2340 ha (as compared between 2011 to 2017). The analysis has shown an overall growth of 246 ha. The cost for said study was INR 3.15 Cr. Recently study was carried out in the year 2019 and based on that there is an increase of mangrove cover between March 2017 (Total 2340) and September 2019 with an extent of 256 Ha (Total 2596 Ha Area) which is about 10.94% rise in growth rate, also It reveals that the mangrove and the tidal system in the creeks remained undisturbed over this period. Hence, there is an overall growth of mangroves in creeks in and around APSEZ, Mundra is 502 Ha between 2011 and 2019. Analysis of data between categories indicated that there was an increase in dense mangroves along with the conversion of scattered into sparse, that shows the growth of mangroves in a progressive direction.

S. No.	Identified environmenta I and social impacts for the fully developed scenario (year 2030)	Type of Impact & Magnitud e1	Environment management plans adopted or being adopted by APSEZ as per permits, clearances, applicable regulations and guidelines etc.	Additional Risk Mitigation Measures/ESMP	Responsible agency	Timeframe for implementation		pliance		
			consultation with various organization s				man		tion	commendations and NCSCM action plan, APSEZ has ivities.
			The Adani Foundation introduced 'Mangrove Nursery Developmen t and Plantation' scheme in the area as an alternative income				Sr N o. 1.	Recommenda tions Mangrove mapping and monitoring in and around APSEZ	•	APSEZ entrusted NCSCM, Chennai to carry out Monitoring of mangrove distribution in creeks in and around APSEZ and shoreline changes in Bocha island. As a part of this study,
			generating activity for the people of the region.							overall growth of mangroves in the creeks in and around APSEZ was assessed comparing Google earth images of 2017 & 2019 and it is observed that there was increase in mangrove cover between March 2017 and September

S. No.	Identified environmenta I and social impacts for the fully developed scenario (year 2030)	Type of Impact & Magnitud e1	Environment management plans adopted or being adopted by APSEZ as per permits, clearances, applicable regulations and guidelines etc.	Additional Risk Mitigation Measures/ESMP	Responsible agency	Timeframe for implementation	Compliance		
		1						•	2019 to the extent of 256 Ha, which is about 10.7%. This suggests that the mangroves and the tidal system in the creeks remain undisturbed over this period. Analysis of data between categories indicated that there was an increase in dense mangroves and also conversion of scattered to sparse which also shows that the growth of mangroves in a progressive direction. Hence, there is an overall growth of mangroves in creeks in and around APSEZ, Mundra is 502 Ha
								•	The cost of the said study was INR 23.56 Lacs incurred by APSEZ.

S. No.	Identified environmenta I and social impacts for the fully developed scenario (year 2030)	Type of Impact & Magnitud e1	Environment management plans adopted or being adopted by APSEZ as per permits, clearances, applicable regulations and guidelines etc.	Additional Risk Mitigation Measures/ESMP	Responsible agency	Timeframe for implementation	Com	oliance		
							2.	Tidal observation in creeks in and around APSEZ	•	APSEZ carried out the tidal observations at locations similar to 2017 in Kotdi, Baradimata, Navinal, Bocha and Khari creeks under the guidance of NCSCM. The observed tidal ranges indicate that the creeks experience normal tidal ranges, adequate for the growth of mangroves. The cost of the said
							3.	Removal of Algal and Prosopis growth from mangrove areas	•	activity was INR 1.0 Lacs. Algal and Prosopis growth monitoring was done in and around mangrove area and algal encrustation was found in some of the mangrove areas, which has been removed manually. The cost of the said activity was INR 2.35 Lacs during the FY 2022-23. The details of algal &

S. No.	Identified environmenta I and social impacts for the fully developed scenario (year 2030)	Type of Impact & Magnitud e1	Environment management plans adopted or being adopted by APSEZ as per permits, clearances, applicable regulations and guidelines etc.	Additional Risk Mitigation Measures/ESMP	Responsible agency	Timeframe for implementation	Com	pliance		
										prosopis removal is attached as <b>Annexure –</b> <b>3</b> .
							4.	Awareness of mangroves importance in surrounding communities	•	Adani Foundation – CSR Arm of Adani group has done awareness camps/activities created in the community regarding importance of mangroves. Adani Foundation provides good Quality dry and green fodder to 24 Villages. Project is covering total 14116 Cattels / 3008 farmers and hence enhancing cattle productivity during last FY 2022-23.
									•	Awareness of mangroves importance in surrounding communities & Fodder support - The
										expenditure for fodder supporting activities was approx. 200.89 Lacs

S. No.	Identified environmenta I and social impacts for the fully developed scenario (year 2030)	Type of Impact & Magnitud e1	Environment management plans adopted or being adopted by APSEZ as per permits, clearances, applicable regulations and guidelines etc.	Additional Risk Mitigation Measures/ESMP	Responsible agency	Timeframe for implementation	Compliance		
								•	during FY 2022-23 which was incurred by APSEZ. <u>Individual Fodder</u> <u>Cultivation:</u> Farmers were Aware, Convince and trained to cultivate super Napier Grass as on farm projects to reduce their Fodder Dependency and expense. With that effort 192 farmers have Adopted and Cultivated Super NAPIER Grass in 190-acre area and produce 3800 Fodder Tons Yield annually, lead to save Approx Rs 52 Lacs of farmers.
								•	Grass Land development: AF converted 205 acres of denuded village common pastureland gauchar into fertile and productive grassland in Zarpara and siracha village to transform into

S. No.	Identified environmenta I and social impacts for the fully developed scenario (year 2030)	Type of Impact & Magnitud e1	Environment management plans adopted or being adopted by APSEZ as per permits, clearances, applicable regulations and guidelines etc.	Additional Risk Mitigation Measures/ESMP	Responsible agency	Timeframe for implementation	Compliance	
							<ul> <li>responsibility maintain and Monitor</li> <li>Among that 18 Acres Guchar land is fenced sowed with Multispe Green Fodder W Having Good nutri value More than 2 Cattle will sustain W Improving quality Quantity Of Milk</li> <li>Other than this dedicat security guard with g system deployed APSEZ across the coat area and no unauthorized pers allowed within coastat well as mangrove area</li> <li>APSEZ has celebrated International Day for</li> </ul>	nity and for ing. e of and cies with itive 250 with and gate by astal any sons al as as. I the

S. Identified S. environmenta No. I and social impacts for the fully developed scenario (year 2030)	Type of Impact & Magnitud e1	Environment management plans adopted or being adopted by APSEZ as per permits, clearances, applicable regulations and guidelines etc.	Additional Risk Mitigation Measures/ESMP	Responsible agency	Timeframe for implementation	Compliance
						Mangrove Ecosystem on July 26th to raise awareness of the importance of mangrove ecosystems as "a unique, special and vulnerable ecosystem". The photographs of celebration were submitted in previous compliance period Apr'22 to Sep'22.• Refer CSR report attached as Annexure - 2.To comply with the GCZMA recommendations regarding mangrove monitoring at every 2 years, APSEZ earlier awarded work order to NCSCM, Chennai vide order no. 4802018994, dated 29/07/2022 with cost 23.77 Lacs for mangrove mapping in and around APSEZ, but due to some financial disputes and no proper response from NCSCM side regarding resolution, the work order has been revoked.After that as suggested by Joint Review Committee in its report that mangrove related studies may be

S. No.	Identified environmenta I and social impacts for the fully developed scenario (year 2030)	Type of Impact & Magnitud e1	Environment management plans adopted or being adopted by APSEZ as per permits, clearances, applicable regulations and guidelines etc.	Additional Risk Mitigation Measures/ESMP	Responsible agency	Timeframe for implementation	Compliance
							for a better review of the mangroves, APSEZ issued work order to the Gujarat Institute of Desert Ecology (GUIDE), Bhuj vide order no. 4802027981, dated 10/04/2023 for mangrove mapping in and around APSEZ, Mundra. The cost of said work is 23.60 Lacs (Including Taxes), which will be paid by APSEZ. Other than this Adani Foundation – CSR Arm of Adani Group at Mundra-Kutch has initiated multi-species plantation of mangroves in Luni village in association with GUIDE, Gujarat. During 2018-2019 (Phase-I) multi- species mangrove plantation was carried out in 10 ha, during Phase-II (2019-2020) it was 02 ha and during Phase III (2020-2021) it is 01 ha. During FY 2021-22, 03 ha area coastal stretches have been planted with species. During current FY 2022-23, 04 Hector plantation has been planted with various species. Total 20 Ha. multi-species mangrove plantation done at Luni sea coast with fisher folk community during World Environment Day Celebration. Web talk show was organized on the occasion of "World Mangrove days On Multi species Mangrove bio diversity with Joint effort of GUIDE and Adani Foundation, Mundra. 8th June is celebrated as world ocean day. Adani foundation had celebrated the world ocean day by coastal cleaning activity at Juna Bandar, Luni Bandar and Bavadi Bandar.

No.	Identified environmenta I and social impacts for the fully developed scenario (year 2030)	Type of Impact & Magnitud e1	Environment management plans adopted or being adopted by APSEZ as per permits, clearances, applicable regulations and guidelines etc.	Additional Risk Mitigation Measures/ESMP	Responsible agency	Timeframe for implementation	Compliance					
							Mangroves behind IOCL planted in cr	_ & 1250	000 N	los. of ne		
9.3	Outfall from the thermal power plants desalination and CETP would pose certain level of impact on the marine environmen t.	Level-1	A detailed marine hydro- dynamic and dispersion modelling of the study area indicates that the background temperature and salinity at mangrove conservation area will not increase from the prevailing background levels as the outfalls are located far away. APSEZ and	All approved marine outfalls shall be monitored for salinity, temperature and other designated parameters as per consent to establish issued by GPCB. Existing marine enviro nmental monitoring program shall be continued.	APSEZ and Concerne d Industry	Continual Process	Presently ma Adani power reports are authorities of APSEZ is ca month at 9 MoEF&CC a Environment analysis repo concerned a Adani power 5 locations ( by NABL and Unistar Envi analysis repo concerned a of marine wa The compari and current Parameter Temp. Salinity	arine mor r plant al being on regula arrying o de locatio ccredite t and Re orts of th outhoritie d MoEF& ironment orts of th authoritie ater qual ison of n	nitorin t the n subm ar basis but Ma ons in d ager esearch also do cc acc t & Re es on r cC acc t & Re es on r lity is s marine ing dat	g is being narine out nitted to s. arine mon deep se ncy name h Labs Pv e are being egular bas oing marir outfall loc credited ag esearch L e are being regular bas hown abc water res	tfall loca the of itoring ea by f ely M/s. vt. Ltd., g submil sis. ne water abs Pvt g submil psis. The pve. sults be relow.	once in a NABL and Unistar Vapi. The tted to the quality at n deep sea amely M/s. Ltd. The tted to the summary

S. No.	Identified environmenta I and social impacts for the fully developed scenario (year 2030)	Type of Impact & Magnitud e1	Environment management plans adopted or being adopted by APSEZ as per permits, clearances, applicable regulations and guidelines etc.	Additional Risk Mitigation Measures/ESMP	Responsible agency	Timeframe for implementation	Compliance
			respective power plants in the study area have been monitoring the marine water quality status on monthly basis for the stipulated environment al and ecological parameters.				As per above results, it can be seen that there is no major deviation in the concentration of parameters and thus indicates that impacts are insignificant.
9. 4	Terrestrial Ecology: Study area doesn't have any notified national parks or ecological sanctuaries. Since the	Level-1	APSEZ has developed greenbelt in an area of 550ha as against the committed area of 430ha. A dedicatenurs ery is set up to promote	The compensatory afforestation area to be monitored annually to check the survival rate of the plantation.	APSEZ	Continual Process	APSEZ has developed its own "Dept. of Horticulture" which is taking measures/ steps for terrestrial plantation/greenbelt development. APSEZ, Individual SEZ Industries and Adani Power Plant has developed approx. 700 Ha. area as greenbelt within the APSEZ area including SEZ industries & Adani Power Plant. Dedicated horticulture department is maintaining and monitoring the terrestrial green belt development on regular basis to check the survival rate of plantation. Total expenditures of the horticulture dept. of APSEZ

S. No.	Identified environmenta I and social impacts for the fully developed scenario (year 2030)	Type of Impact & Magnitud e1	Environment management plans adopted or being adopted by APSEZ as per permits, clearances, applicable regulations and guidelines etc.	Additional Risk Mitigation Measures/ESMP	Responsible agency	Timeframe for implementation	Compliance
	area falls under dry deciduous shrubs. Due to scanty rains in the area, the overall natural green- cover/vegetat ion in the area is very small.		plantation. APSEZ have undertaken a plantation with about 9.6 Lakh fully grown trees.				during the FY 2022-23 within APSEZ is INR 956 lakhs.
10	Socio- economic aspects						
10.1	Population growth in the Mundra region was reported to be in the order of 85% during the past decade (2001-2011). Further expansion of the urban	Level-1	Dedicated townships are developed within APSEZ area with necessary community infrastructure s such as hospital, school, recreational facilities,	The existing townships will be expanded to accommodate about 4lakh people when the project activity is fully developed.	APSEZ	As and When Required	APSEZ has developed two townships (Shantivan and Samudra) accommodating 2045 households and associated infrastructure facilities. Accommodation is made available for all interested employees working within Adani group & SEZ industries. Out of which 96.87% Occupancies are accommodated within the townships and rest are available for employees working within APSEZ. At present 54 nos. of industries (processing & non- processing) are operating within the SEZ. Township facilities are also made by SEZ industries within

S. No.	Identified environmenta I and social impacts for the fully developed scenario (year 2030)	Type of Impact & Magnitud e1	Environment management plans adopted or being adopted by APSEZ as per permits, clearances, applicable regulations and guidelines etc.	Additional Risk Mitigation Measures/ESMP	Responsible agency	Timeframe for implementation	Compliance
	area could be possible due to induced economic growth in the region. Increase in population will have a additional need for public infrastructure in the region.		sewage treatment and waste collection facilities. Adani Foundation has been undertaking various CSR programs under the principal themes such as education, community health, sustainable livelihood and rural infrastructure. About Rs. 97 Cr has been spent on various CSR activities in the Mundra region since 2010. Similar community				<ul> <li>Mundra town for their employees having basic infrastructure facilities and requirements. Most of the employees working in SEZ industries are residing in Mundra township having all basic requirements and associated facilities.</li> <li>The existing social infrastructure facilities are adequate to accommodate the people considering present APSEZ development. The existing townships with associated facilities will be expanded as per requirement. Other infrastructure facilities have been developed for people are as follows.</li> <li>Multi-Specialty Hospital</li> <li>School</li> <li>Commercial complex</li> <li>Religious place</li> </ul> APSEZ is actively working with local community (including fishermen community) around the project area and provides required support for their livelihood and other concerns through the CSR arm – Adani Foundation in the main five persuasions is mentioned below. <ul> <li>Community Health</li> <li>Sustainability Livelihood – Fisher Folk</li> <li>Education</li> <li>Rural Infrastructures</li> </ul>

S. No.	Identified environmenta I and social impacts for the fully developed scenario (year 2030)	Type of Impact & Magnitud e1	Environment management plans adopted or being adopted by APSEZ as per permits, clearances, applicable regulations and guidelines etc.	Additional Risk Mitigation Measures/ESMP	Responsible agency	Timeframe for implementation	Compliance
			development programs (based on need based assessment) will be continued in future as well with allocation of appropriate budget.				<ul> <li>Adani foundation has spent approx. INR 7574.54 lakhs from April – 2018 to March – 2023 for CSR activities which also includes cost of rural infrastructure projects.</li> <li>Major works carried out since April 2018 as a part of CSR activities are as below.</li> <li>Current FY 2022-23 infrastructure development activities: <ul> <li>40 RRWHS structure have been completed</li> <li>208 Bore-well recharging activity is completed.</li> <li>Percolation well Recharging work at Bhadiya &amp; Mota Kandgra village.</li> <li>Sluice gate Construction to Control Flood during Flooding at Khoydivadi Vistar Bhujpur.</li> <li>Pond Beatification and Bund Strengthening at Bhujpur village.</li> <li>Check dam gate valve construction at Bhujpur which controlled more than 350 MCFT water to go into sea and get recharged current year.</li> <li>commissioning of Community Training Centre at Shekhadiya.</li> <li>Two Pond Deepening at Zarpara under Amrut Sarovar Yojna.</li> <li>Ground recharge activities (pond deepening work for 61 ponds) individually and 26 ponds under Sujlam Suflam Jal Abhiyan.</li> </ul> </li> </ul>

S. No.	Identified environmenta I and social impacts for the fully developed scenario (year 2030)	Type of Impact & Magnitud e1	Environment management plans adopted or being adopted by APSEZ as per permits, clearances, applicable regulations and guidelines etc.	Additional Risk Mitigation Measures/ESMP	Responsible agency	Timeframe for implementation	Compliance
							<ul> <li>Pond Pipeline work at Prasla Vistar Zarpara which increase recharge capacity more than 25% in 100 hector area.</li> <li>JCB &amp; Hitachi Machine Support for Pre-Moonson activities. Repairing and Maintenance work of Approach at Luni, Bavdi and Navinal Fishermen Bandar.</li> <li>3 Re-strengthening of Approach Road.</li> <li>Renovate Blood storage Lab CHC Mundra Renovation Blood storage Lab CHC Mundra.</li> <li>Constructed 2 nos. of CC Road of 700 mtr.</li> <li>Constructed 2 nos. Disable Widow Toilet Block</li> <li>Installed R.O. Plant at Mokha with capacity 1000ltr /HR.</li> <li>Constructed 03 nos. of Water Tank at Luni Bandar.</li> <li>Developed of Cricket Ground at Hatdi Village</li> <li>Pond Deepening work at Vadala &amp; Mota Bhadiya</li> <li>Artificial recharge borewell in Borana, Mangara &amp; Dhrub village.</li> <li>Under Dignity of Drivers Project, Adani Foundation has constructed Resting Shed for Drivers entering in SEZ Premises. Total 50 beds are constructed, drinking water and sanitation plus recreational – TV Facilities.</li> </ul>

S. en No. Ia im the de sc	lentified nvironmenta	Type of Impact & Magnitud e1	Environment management plans adopted or being adopted by APSEZ as per permits, clearances, applicable regulations and guidelines etc.	Additional Risk Mitigation Measures/ESMP	Responsible agency	Timeframe for implementation	Compliance
							<ul> <li>Construction of 45 Toilet block and proper bathing place for labours.</li> <li>RO Plant – Samaghogha, Siracha village &amp; Vallabh Vidyalaya at Mundra</li> <li>Basic sanitation facility (18 Nos) at Balvadi, medical centre and retiring places at labour settlements</li> <li>Ground recharge activities (pond deepening work for more than 56 ponds) individually and 26 ponds under Sujlam Suflam Jal Abhiyan were built leading to a significant increase in water table and higher returns to the farmers.</li> <li>Roof Top Rainwater Harvesting 145 Nos which is having 10,000 litre storage which is sufficient for one year drinking water purpose for 5 people family.</li> <li>Recharge Borewell 201 Nos which is best option to</li> <li>Drip Irrigation 1158 Farmers (180 formers are supported with 15% of amount of total cost for maximum 4.0 lac. during FY 2021-22)</li> <li>Participatory Ground Water Management in ten villages with holistic approach for Kankavati Sandstone Aquifer Programme.</li> <li>Bund construction on way of Nagmati River could save more than 575 MCFT water quantity which recharged in ground due to which bore well depth</li> </ul>

S. No.	Identified environmenta I and social impacts for the fully developed scenario (year 2030)	Type of Impact & Magnitud e1	Environment management plans adopted or being adopted by APSEZ as per permits, clearances, applicable regulations and guidelines etc.	Additional Risk Mitigation Measures/ESMP	Responsible agency	Timeframe for implementation	Compliance
							<ul> <li>decreased by 50-100 Ft in Zarpara, Bhujpur and Navinal Vadi Vistar.</li> <li>Development of Prisha Park at Mundra.</li> <li>Pond Bund strengthening at Zarpara Village</li> <li>Approach Road Restoration at all Fisher folk vasahat.</li> <li>Garden Development at Primary School Rampar village</li> <li>Shed Development at Shukhpurvah Mundra</li> <li>Under Gram Utthan Project, Adani Foundation is supporting home biogas to farmers to Uthhan Villages phase wise. till the date supported 225 home biogas in Dhrub, Zarpara and Navinal Villages.</li> <li>Adani Foundation at Mundra-Kachchh has initiated multi-species plantation of mangroves in Kachchh in association with GUIDE. During 2018- 2019 (Phase-I) multi-species mangrove plantation was carried out in 10 ha, during Phase-II (2019- 2020) it was 02 ha and during Phase III (2020- 2021) it is 01 ha. During FY 2021-22, 03 ha with M/s. GUIDE, Gujarat. Current year 4 Hector plantation is in progress which will be resulted in 20 Hector.</li> <li>Sea Weed Culture - A pilot cultivation facility (5 KL tanks in 6 nos) for the farming of different economically important seaweeds in the tanks on the onshore has been established and commenced the cultivation trials with red sea weeds</li> </ul>

S. No.	Identified environmenta I and social impacts for the fully developed scenario (year 2030)	Type of Impact & Magnitud e1	Environment management plans adopted or being adopted by APSEZ as per permits, clearances, applicable regulations and guidelines etc.	Additional Risk Mitigation Measures/ESMP	Responsible agency	Timeframe for implementation	Compliance
							<ul> <li>Kappaphycus alvarezii, Gracilaria dura and green sea weed Ulva. The initial trials have given very promising results and harvested 6-7 times the seeded material in a 40-45 days cultivation period.</li> <li>Development Approach Road Prasala vadi vistar Gogan Pachim at Zarpara.</li> <li>Earthen bund Repairing work at Pond, Luni.</li> <li>Pre-monsoon activity Approach repairing, Village Pond Lake strengthen, and river cleaning (babul cutting) work is ongoing in Various Villages</li> <li>Approach Road repairing at Various Fishermen Vasahat (ARC).</li> <li>Similar community development programs (based on need based assessment) will be continued in future as well with allocation of appropriate budget.</li> </ul>
10. 2	The overall sex ratio was found to reduce by 28% in the Mundra taluk (study area) during the period 2001 - 2011. This could be attributed to increase in	Level-2	Adani foundation is taking up several girl child education programs as part of CSR activities to create awareness	Suitable regional level awareness programs on the girl child protection and encouragement programs in line with state and national policies shall be adopted under Corporate Social Responsibility	APSEZ, Other development projects and District Administration*	Long Term	<ul> <li>Major works carried out since April 2018 as a part of CSR activities to create awareness about girl child protection are as below.</li> <li>The Adani Foundation provided scholarship support to motivation and encouragement of fishermen boys and girls for higher education under this program. APSEZ provide 100% fees support to girls as a scholarship.</li> <li>Under Projects Uthhan More than 9106 Students are Getting benefit Of Education through 51 Government school Of Mundra Block.</li> </ul>

S. No.	Identified environmenta I and social impacts for the fully developed scenario (year 2030)	Type of Impact & Magnitud e1	Environment management plans adopted or being adopted by APSEZ as per permits, clearances, applicable regulations and guidelines etc.	Additional Risk Mitigation Measures/ESMP	Responsible agency	Timeframe for implementation	Compliance
	influx of working men in the region due to rapid economic development. Similar trend might continue in future due to induced economic growth in the region.		about girl child protection.	programs in association with district authorities.			<ul> <li>Uthhan Project promotes girl child education, creating awareness through various Govt schemes i.e. Vahali Dikri Yojana, Sukanya Samriddhi Yojana etc. till date covered more than 1200 girl child to get benefit out of it.</li> <li>AVMB School Bhadreswar where Free of Cost education is provide to Poor and Needy Family Child up 10 standards More than 500 Students are benefiting every year.</li> <li>Separate sanitation facilities for girl child in schools.</li> <li>Beti Vadhavo Programme was organized in 32 Villages in the presence of Village Sarpanch and other leaders in year 2017-18. We explained people about the various topics i.e. importance of girl child, Sex Ratio, Gender Equality and laws regarding Child abortion. This initiative was well accepted by community and we have observed a visible change in their mindset. We have facilitated 560 daughters with Kit (Small Bed sheet, Mosquito net, Soap and Cream with nutritious food for mother) To create awareness about health, personal hygiene, child education and nutritional diet in fishermen community, various awareness programs have been organized.</li> <li>During the year various activity like, Covid-19 awareness in village &amp; Slum Area, Menstrual Hygiene Day, Breastfeeding Week, National</li> </ul>

S. No.	Identified environmenta I and social impacts for the fully developed scenario (year 2030)	Type of Impact & Magnitud e1	Environment management plans adopted or being adopted by APSEZ as per permits, clearances, applicable regulations and guidelines etc.	Additional Risk Mitigation Measures/ESMP	Responsible agency	Timeframe for implementation	Compliance
							<ul> <li>Deworming Day, National Nutrition Month had been celebrated.</li> <li>Project Suposhan is initiated with the Motive to focus on adolescent and Reproductive age women nutrition part. Till date covered more than 12500 women and 8700 adolescents under this Project and brought them to considerable status. Curb malnutrition amongst Children, Adolescent girls and Women in our CSR villages.</li> <li>✓ 100 beneficiaries covered in Menstrual Hygiene Day - with slogan called "RED-ACHHA HAI"</li> <li>✓ 204 beneficiaries covered in Breastfeeding Week</li> <li>✓ 320 beneficiaries covered in National Deworming Day</li> <li>✓ 20 villages covered in celebration of NATIONAL NUTRITION MONTH</li> <li>✓ 42 FAMILY COUNSELLING</li> <li>✓ 2059 Women participated in celebration of Women's Day week.</li> <li>To reduce malnutrition and anemia amongst Children 95 % &amp; adolescent girls and pregnant &amp; lactating women by 70 % in three years</li> <li>Reduction IMR and MMR</li> <li>Support Awareness &amp; Cover 100 % Vaccination taken by Child &amp; women.</li> <li>SuPoshan Thanksgiving program was organized. In this webinar DDO, CDPO Mundra and other</li> </ul>

S. No.	Identified environmenta I and social impacts for the fully developed scenario (year 2030)	Type of Impact & Magnitud e1	Environment management plans adopted or being adopted by APSEZ as per permits, clearances, applicable regulations and guidelines etc.	Additional Risk Mitigation Measures/ESMP	Responsible agency	Timeframe for implementation	Compliance
							<ul> <li>dignitiaries remained present and appreciated the efforts to overcome malnourishment in Mundra and Bitta.</li> <li>The National girl child day was celebrated with ICDC Department with Vahli Dikri Yojna form filling, paediatric health camp and Baby health kit distribution at Mundra. Mrs. Ashaben-CDPO Mundra was remain present in this event. Total 61 forms has received approval letter from GOG and 15 forms filled upon the same day.</li> <li>Adani Foundation is working with 15 Self-help group and supporting to develop entrepreneur skills to become self reliant, sourcing more than 350 women to absorb in various job –this will give them identity, confidence and right to speak in any decision for home, village and working area.</li> <li>About INR 7574.54 lakhs has been spent on various CSR activities in the Mundra region since April 2018 to till March 2023 including cost of community health and education for woman and girl child.</li> </ul>
10. 4	Due to economic growth leading to rapid urbanization, which prompts the	Level-2	Adani hospitals, Mundra is setup by Adani group near Samudra township with a goal to provide	APSEZ will explore other possibilities to augment the primary and secondary healthcare facilities in future depending on the growth scenario at	APSEZ	Long Term	Adani hospitals (Multi-specialty), Mundra is having 110 bed facility and same is setup by Adani group near Samudra township. Primary health center and community health center are in place within the Mundra taluka.

S. No.	Identified environmenta I and social impacts for the fully developed scenario (year 2030)	Type of Impact & Magnitud e1	Environment management plans adopted or being adopted by APSEZ as per permits, clearances, applicable regulations and guidelines etc.	Additional Risk Mitigation Measures/ESMP	Responsible agency	Timeframe for implementation	Compliance
	need for healthcare facilities in the region. For an influx of 6 lakh people from APSEZ operations and additional 3 Lakh from induced growth by the year by 2030 (fully developed scenario), total hospitals facilities with about 540 beds would be required.		primary and secondary health care services to Adani group employees and the local populace of Mundra. The existing 100 bed Adani hospital at Mundra has been catering the services ranging from wellness and preventative care.	APSEZ development.			<ul> <li>Other than this Adani foundation is doing various activities as part of community health. The details of last year are as below.</li> <li>Mobile Heath Care Units and Rural Clinics</li> <li>O9 Rural Clinics</li> <li>O6 villages of Mundra, O2 villages of Anjar &amp; O1 village Mandvi block has benefited by rural clinic service.</li> <li>Total Patients Benefitted FY 22-23:- 25088 (direct &amp; indirect).</li> <li>5 financially challenged patients has been supported with Dialysis treatment at 97 Times which added day in their Life.</li> <li>Health camp:</li> <li>Specialty camps, Eye checkup camps, Blood donation camp, Anti-tobacco awareness camp, TB screening, and other are conducted in core villages as well as in labour colonies.</li> <li>Specialty health (Gynec , Pediatric eye specialty health camp :- 1527 Patients.</li> <li>General health camp: Total 17299 cattle of 19 Villages had benefitted with different kind of medicines and vaccines.</li> </ul>

S. No.	Identified environmenta I and social impacts for the fully developed scenario (year 2030)	Type of Impact & Magnitud e1	Environment management plans adopted or being adopted by APSEZ as per permits, clearances, applicable regulations and guidelines etc.	Additional Risk Mitigation Measures/ESMP	Responsible agency	Timeframe for implementation	Compliance
							<ul> <li>Women's Health: Provided health services to over 1150 women through 102 + Menstrual Hygiene workshops.</li> <li>Dialysis Support: During this year, 4 patients were supported for regular dialysis (twice a week) with partial support</li> <li>Total 590800 CC quantity of Blood had been donated by 1710 Employees.</li> <li>Medical Supports: 2460 beneficiary in 63 village.</li> <li>TB screening &amp; Awareness session: benefited 1795.</li> <li>25 villages and 07 fishermen settlements covered, with 90 types of general and lifesaving medicines through Mobile healthcare unit</li> <li>1491 –Economically Challenged patients have been supported for operation, OPD, IPD, Medicines and lab-test.</li> <li>For Preventive health care General and multispecialty camps Pediatric camp, General Health camps in 9 villages and Super specialist camp which benefitted more than 4906 patients of Mundra Taluka.</li> <li>Cattle Health Camp: Adani Foundation and Animal Husbandry department Veterinary Jointly organizing cattle health Awareness and vaccination programs in 24 Villages of our periphery villages. Total 17299 cattle of 19 Villages had benefitted with different kind of medicines and vaccines.</li> </ul>

S. No.	Identified environmenta I and social impacts for the fully developed scenario (year 2030)	Type of Impact & Magnitud e1	Environment management plans adopted or being adopted by APSEZ as per permits, clearances, applicable regulations and guidelines etc.	Additional Risk Mitigation Measures/ESMP	Responsible agency	Timeframe for implementation	Compliance
							<ul> <li>Lumpy Disease Vaccination Drive: Total 40 000 cattle were covered through therapeutic and ayurvedic treatment and Nutritive Cattle feed Support with association District Animal Husbandry department through vaccination and awareness drive.</li> <li>Present Hospital facilities are adequate to avail the medical treatment for Mundra region considering present development. Other Occupational Health centres, primary health centres and community health centres are also in place in Mundra to take care the people residing in Mundra. Adani group is also operating high quality health care services to the people of Kutch at G. K. General Hospital, Bhuj having 750 beds facilities on public private partnership (PPP) model, which is 60 km far from Mundra.</li> <li>APSEZ will explore other possibilities to augment the primary and secondary healthcare facilities in future depending on the future development at APSEZ.</li> </ul>
	Due to rapid economic development in the region, several employment opportunities can be		APSEZ has been giving preferences to people from Gujarat for providing employment opportunities	APSEZ is committed to provide support for fishermen livelihood	APSEZ	Short Term	<ul> <li><u>Current FY 2022-23 fishermen livelihood activities</u></li> <li><u>development activities:</u></li> <li>Government scheme Awareness session was held in association with Fisheries department Bhuj to facilitate pagadiya fishermen by providing fishing kits to seven Fishermen. The coordination was made by Adani Foundation to process application.</li> </ul>

S. No.	Identified environmenta I and social impacts for the fully developed scenario (year 2030)	Type of Impact & Magnitud e1	Environment management plans adopted or being adopted by APSEZ as per permits, clearances, applicable regulations and guidelines etc.	Additional Risk Mitigation Measures/ESMP	Responsible agency	Timeframe for implementation	Compliance
10.5	generated to the local people. When the area is fully developed by the end of 2030, the working population of the Mundra taluk would increase from current level of 55,000 to as high as 4,00,000, which will be 45% of the total envisaged population in Mundra Taluk by the end of 2030.		based on eligibility and skills. In Mundra, special programmes have been conducted by Adani Foundation to enhance the employability of youth from fisherfolk communities. Based on the need assessment results, several livelihood options have been introduced by the Adani Skill Development Centre, Mundra. In these centres, youth can join and get	activities and has submitted a detailed 5 years plan to MoEF&CC with a total budget of Rs.13.5 Cr.			<ul> <li>Mangrove plantation and Nursery development work has created a two facet impact by providing Livelihood to Fisherfolk during two months Fishing during Off season and developing 162 hector dense mangrove afforestation.</li> <li>5200 Men days work provide to 285 Fisherfolk of Luni, Sekhdiya and Bhadreshwar Villages in coordination with Horticulture Det.</li> <li>Formed Sagar Saheli SHG of Navinal Fisherfolk Women and Linked with DRDA after completion of Stitching Training, received first order of Rs 80 000 to prepare Cotton Bags. Total 12 Women are engaged and planning to expand with more Women and Order.</li> <li>During FY2022-23 Approx. INR 185.37 lakh were spent for Fisherfolk Amenitites work in different core areas.</li> <li>Till FY 2022-23, Adani Foundation has done total expenditure of INR 1338.19 lakh for Fisherfolk Amenitites work in different core areas.</li> <li>507 underprivileged students of Fisherman &amp; Maldhari communities underprivileged from 8 villages taking education at the Adani Vidya Mandir school.</li> <li>JCB &amp; Hitachi Machine Support for Pre-Moonson activities. Repairing and Maintenance work of Approach at Luni, Bavdi and Navinal Fishermen Bandar.</li> <li>Youth Employment: - Adani Foundation is committed for youth employment with imparting technical and Non-Technical Training for Fisherfolk Youth and started Electrical, Welder ad Masson work training under Adani Skill Development Centre.</li> <li>Total 217 Fisherfolk are Employed and earning on Monthly Base. Average Monthly Income Rs.14500/ Individual.</li> </ul>

S. No.	Identified environmenta I and social impacts for the fully developed scenario (year 2030)	Type of Impact & Magnitud e1	Environment management plans adopted or being adopted by APSEZ as per permits, clearances, applicable regulations and guidelines etc.	Additional Risk Mitigation Measures/ESMP	Responsible agency	Timeframe for implementation	Compliance
			vocational training for a number of technical and non-technical skills. An industrial Training Institute is set up at APSEZ, Mundra, to enhance the skill levels of the local youth to maximum possible extent.				<ul> <li>APSEZ is carrying out various initiatives specific to the Fisherfolk community which includes:</li> <li>Vidya Deep Yojana</li> <li>Vidya Sahay Yojana – Scholarship Support</li> <li>Adani Vidya Mandir</li> <li>Fisherman Approach in SEZ</li> <li>Machhimar Arogya Yojana</li> <li>Machhimar Kaushalya Vardhan Yojana</li> <li>Machhimar Sadhan Sahay Yojana</li> <li>Machhimar Shudhh Jal Yojana</li> <li>Sughad Yojana</li> <li>Machhimar Akshay kiran Yojana</li> <li>Machhimar Suraksha Yojana</li> <li>Machhimar Ajivika Uparjan Yojana</li> <li>Bandar Svachhata Yojana</li> <li>These initiatives are planned for the period 2016 – 2021 with a committed expense of INR 13.5 Cr as submitted earlier in detail in the report namely "Silent Transformation of Fisher folk at Mundra",</li> <li>Till, FY 2022-23 approx. 13.38 Cr. INR, has already been spent in support for fishermen livelihood activities. Further, details regarding the expenditure incurred against the commitment are attached as Annexure – 8.</li> </ul>

# Annexure – 7

Final Report

### **Shoreline Change Assessment Studies Using Satellite Imageries at Adani Ports and SEZ Limited, Mundra**

Submitted to: -Adani Ports and Special Economic Zone Ltd (APSEZL), Mundra, Kachchh District, Gujarat

> Gujarat Institute of Desert Ecology P.O.Box # 83, Opp.Changleshwar Temple, Mundra Road, Bhuj, Kachchh-370001, Gujarat

Submitte

August 2022

### **Project Personnel**

Project Coordinator Dr. V. Vijay Kumar, Director

Principal Investigator Mr. Dayesh Parmar, Project Officer

Team Member Mr. Chetanbhai Pandya & Team (DGPS Survey)

### TABLE OF CONTENTS

1.	INTRODUCTION	1
	1.1. Gujarat	1
	1.1.1.Gulf of Kachchh	
	1.2. About Adani Ports and Special Economic Zone Ltd. (APSEZL)	3
	1.3. Origin of the Study	3
	1.4. Objectives of the Study	4
2.	STUDY AREA	5
	2.1. Location	5
	2.2. Climate	5
	2.2.1.Tidal Regime	6
	2.2.2.Currents	6
	2.2.3. Salinity	7
3.	METHODOLOGY AND DATA USED	8
	3.1. Short Term Shoreline Change Analysis	9
	3.2. Long Term Shoreline Change Analysis	
	3.3. Data Used	10
	3.3.1.Pre-processing	10
	3.4. Field Work	
4.	RESULTS AND ANALYSIS	14
	4.1. Results For Shoreline Change Analysis From Satellite Images	14
	4.1.1. Results for Overall Shoreline Change From 2015 to 2022	
	4.1.2.Zones of High Erosion and High Accretion	
	4.1.3. Beach Profile	20
5.	CONCLUSION	.26
	5.1. Shoreline Changes	26
	5.2. Recommendations	27

### LIST OF FIGURES

Figure 2.1: Location Map of The Study Area	6
Figure 3.1: Flowchart of the Methodology Adopted	8
Figure 3.2:Calculation of Short-Term Shoreline change analysis	9
Figure 3.3: Calculation of Long Term (LRR) Shoreline Change Analysis	10
Figure 3.4: Shoreline Digitization for Different Years Using Multi Date Satellit	e
Imageries	12
Figure 3.5: Establishing DGPS Base Station (A) And Collecting Survey and Gro	und
Truthing Data(B), (C), (D) Using Rover	13
Figure 4.1: Study area in two blocks	15
Figure 4.2: Shoreline Changes During March 2015 to April 2022	16
Figure 4.3: Zones of High Erosion and High Accretion	17
Figure 4.4: Shoreline Data of the Study Sites Using DGPS	18
Figure 4.5: Approved CZMP in line with CRZ Notification, 2011 prepared by	
National Centre for Coastal Management (NCSCM)	19
Figure 4.6: Beach Profile of the study area	21
Figure 4.7: Beach Profile at Different Locations	22
Figure 4.8: Satellite image of the Study area during May 2015	23
Figure 4.9: Satelliteimage of the Study area during May 2022	24
Figure 4.10: :(a) Modhava Coast, (b) and (c) and (d) Western Coast (e) & (f)	
Eastern Coast of Adani Port	25

### LIST OF TABLES

Table 3.1: High-resolution Satellite Data for Shoreline Procured From NRSCTable 4.1: Details of Average and Maximum Short term Shoreline Changes16

### 1. INTRODUCTION

The shoreline is the zone where large bodies like an ocean or lake meet the land. The coastal shoreline is a dynamic interface between the land and the sea water which gets altered due to various coastal processes that govern it such as wave characteristics, near-shore circulation, sediment characteristics, beach forms, etc. Shoreline changes are the result of a process called littoral transport, which is responsible for moving eroded materials along the coasts utilizing waves and currents in the nearshore zone (Misra and Ramakrishnan, 2015). The developmental and maintenance activities such as the construction of the port, mining of beach sand, industrialization, garbage dump, urbanization, recreational activities, discharge of domestic sewage and industrial effluent, and reduction in sediment supply from rivers have amplified the processes of modifications, including changes in the shoreline (Kannan and Malarvannan, 2016).

An important aspect of the shoreline is the sustainable development and protection of the coastal environment. Therefore, monitoring coastline areas is a crucial subject since shorelines are the most important and dynamic natural phenomenon (Tamassoki *et al.*, 2014), where changes in one part subsequently affect the other parts, which will be a chain of reactions.

#### 1.1. Gujarat

Gujarat is situated on the western coast of India, in the Arabian Sea. Among the maritime states of India, Gujarat has the longest coastline of around 1650 km, which supports a wide diversity of marine flora and fauna. The state has two gulfs, the Gulf of Khambat and the Gulf of Kachchh, and the coast is differentiated between high rainfall area (2500 mm in south Gujarat) and low rainfall area (250 mm in the northwest part of Kachchh). The coast experiences a different range of tides, waves, cyclones, and currents in the sea, affecting the physical as well as the biological conditions of the whole marine ecosystem.



#### 1.1.1. Gulf of Kachchh

The Gulf of Kachchh is situated along the west coast of Gujarat in India. It is about 170 Km in length. The coastal stretch of Kachchh district constitutes the entire northern coast of the Gulf of Kachchh (GoK) which is one of the three major Gulf systems of India endowed with very high biological richness and physical and chemical peculiarities. Despite its high aridity (4 on a scale of 1- 4) and poor mean rainfall (340 mm), the Kachchh coast has diverse ecological habitats and ecosystems like mangroves, sandy coasts, mudflats, creeks, and other tidal incursions which enhance manifold its coastal landscape diversity and natural resources.

In the late 1990s, industrial development was promoted aggressively because of its very rich mineral deposits, the short sea routes to Gulf countries, and easy availability of land which were considered best than the other coastal regions of the state. The announcement of tax holidays during the post-earthquake in 2001 by the state government provided further impetus for coastal industrial development. Many of these developments are beginning to have implications for ecological, social, and economic spheres. Kachchh coast faces threats from climate change, pollution, and habitat changes which are crucial for understanding the impacts on the shoreline.

Morphological change is responsible for the change in coastal structure or shape. Morphological change occurs due to tidal patterns. It can be estimated by different methods like Aerial photography, Field survey using GPS, Satellite remote sensing, LIDAR, etc.

The shoreline changes occurring due to processes like accumulation and erosion of substratum can be analysed in a Geographic Information System (GIS) by examining differences between the shoreline of different years. Shoreline proxies include the high-water line, vegetation line and dunes among many others. (Jodhani *et al.*, 2020)



#### 1.2. About Adani Ports and Special Economic Zone Ltd. (APSEZL)

The former Gujarat Adani Port Ltd., now named as Adani Ports and Special Economic Zone Ltd. (APSEZL) started its operations in Mundra in 1998 with an allweather, open-sea jetty and port backup at Navinal Island. The Port has since then undergone four expansions, namely a railway line and container terminal in 2000, Single Point Mooring and Pipeline for crude oil terminal in 2004, a Multipurpose wharf Terminal-II in 2007, and a Waterfront development project in 2009 which includes the development of North Port, South Port, East Port & West Port. In addition to these, port-based special economic zone and two thermal power plants exist which form a major industrial cluster of this coast.

#### **1.3.** Origin of the Study

APSEZ has obtained Environmental and CRZ Clearance for a waterfront development project at Mundra District, Kachchh, Gujarat, and as a part of EC/CRZ Clearance condition, APSEZ shall undertake "The shoreline changes in the area shall be monitored periodically and the reports to be submitted every 6 months to RO, Bhopal".

Also, APSEZ had undertaken a Cumulative Impact Assessment (CIA) through NABET accredited consultant namely M/s. Chola MS Risk Services Limited, Chennai in the year 2015-16 in line with the MoEF&CC Order dated 18<sup>th</sup> September, 2015 for the projects already granted Environmental Clearance and CRZ Clearance in the region so that future developments can be assessed for providing necessary approvals at a later stage. As a part of the Environmental Management Plan (EMP) compliance with the CIA study, APSEZ shall undertake a study "To map the coastal morphology (Shoreline) at least once in three years". Therefore, Adani Ports and Special Economic Zone Ltd. (APSEZL) has approached M/s. Gujarat Institute of Desert Ecology (GUIDE) to study the intensive monitoring of shoreline changes through high-resolution satellite imageries (LISS-IV). The present report compiles the results of shoreline change analysis by using satellite imageries and beach profile analysis of a 55 km coastline stretch of Adani Ports and Special Economic



Zone Ltd. (APSEZL). Due to the dynamic nature of shoreline boundary, it is essential to understand the long and short-term rate of shoreline changes from a coastal vulnerabilities point of view.

### 1.4. Objectives of the Study

- To map and monitor shoreline behavior (changes) of 13 km (16 km on west side and 27 km on east side of Adani main port) coastline stretch of Adani Ports and Special Economic Zone Ltd. (APSEZL) using LISS-IV highresolution satellite imageries during the years 2015 and 2022 after construction of port activities.
- 2. To identify the zones of high erosion and accretion using LISS-IV, high-resolution satellite imageries.
- 3. Collection of shoreline information and cross-sectional profiles using DGPS, at 20.00-meter interval along the route & offset between high tide line to low tide line, along the 10km stretch around the project site.
- 4. Shoreline change analysis by superimposing DGPS Survey data with satellite data.
- 5. Superimposing current shoreline changes data on approved CZMP in line with CRZ Notification, 2011 prepared by National Centre for Coastal Management (NCSCM).



### 2. STUDY AREA

### 2.1. Location

Kachchh coast constitutes the entire northern shore of the Gulf of Kachchh marked by narrow beaches and wide mudflats. The coastal stretch of the Mundra is dissected by extensive mudflats and creek systems. Major creek systems in the area are Navinal, Bocha, Baradi mata, and Kotadi creek. These creeks are again divided into minor creek complexes. The present study is about the shoreline changes on the coastal stretch of Mundra between the western side of Modhva to the eastern side of Luni which forms the study area (Fig.1.1) earmarked on the map.

The study site is 43 km long coastline stretch (16 km on the western side and 27 km on the eastern of Adani main port) of Adani Ports and Special Economic Zone Ltd. (APSEZL), located on the western coordinates of site 22°47'37.289"N, 69°25'18.078"E to eastern coordinates of site 22°50'56.604"N, 69°54'8.115"E, which is given in Figure 2.1.

#### 2.2. Climate

As per the Indian Meteorological Department, Govt. of India, the highest monthly mean of daily maximum temperature of the study area is 36°C. The dry bulb temperature goes up to 47.8°C, considering max Humidity of 95%. The wind is predominantly from the south-west as well as from the west to some extent. The wind velocity is 65 km/hr.

Due to its arid nature, annual rainfall in Kachchh is poor, ranging from 250-350 mm which is often irregular. However, the mean annual rainfall during 1932 to 2021 was higher at Mundra (478 mm) comparing to other coastal talukas of Kachchh district. Rain during monsoon is confined to only 12-16 days and occurs as an instant downpour. Freshwater input into the near coastal waters is quite meagre and appears to influence the coastal erosion. Annual temperature fluctuation in the district is extreme, ranging from 7- 47  $^{0}$ C with a yearly average humidity of 60% which increases to 80% during the southwest monsoon and decreases to 50%



during November-December. The phenomenon of drought is common, with 2 drought years in a cycle of 5 years(Thivakaran *et al.*, 2015).

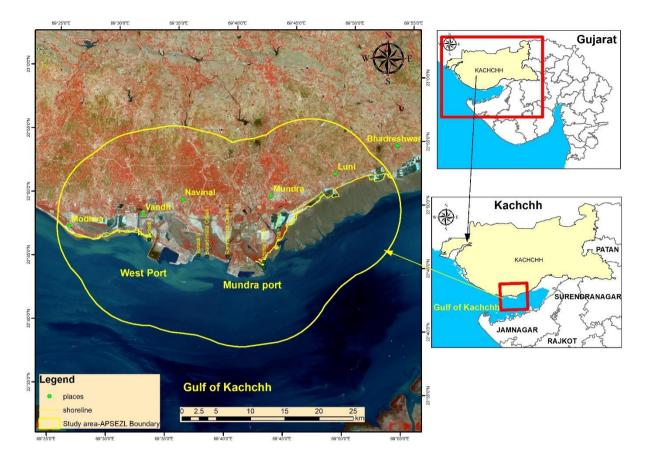


Figure 2.1: Location Map of The Study Area

#### 2.2.1. Tidal Regime

Tides at Mundra are the mixed type, predominantly semidiurnal type with a Mean High-Water Spring (MHWS) of 6.66 m and Mean High water Neap (MHWN) of 5.17 m. The phase difference is not uniform for successive tides in the Gulf and it varies as per tidal conditions ((ICMAM 2004).

#### 2.2.2. Currents

The currents in the Gulf and associated creeks are largely tide induced and oscillations are mostly bimodal reversing in direction with the change in the tidal phase. The influence of wind on variations in current is minor. The current reversals are quite sharp occurring within 30 - 60 min. The maximum current



speed varied from 0.5 to 1.2 m/s. The predominant direction of the current is 45<sup>o</sup> during flood and 220<sup>o</sup> during ebb.

The circulation is generally elliptical with the major axis in the east-west direction. These trajectories suggest that the excursion lengths are in the range of 10 to 15 km depending on the tidal phase (neap or spring)(NIO, 2009).

#### 2.2.3. Salinity

Salinity is an indicator of freshwater intrusion in nearshore coastal waters as well as the excursion of salinity in inland water bodies such as estuaries, creeks, and bays. Normally seawater salinity is 35.5 ppt but may vary depending on evaporation, precipitation, and freshwater addition. Salinity largely influences several processes such as dissolution, dispersion, dilution, etc in seawater due to high dissolved salt content and high density. In the absence of freshwater inflow, the salinity varies from 35.9 to 38.0 ppt.



### 3. METHODOLOGY AND DATA USED

The shoreline change analysis has been carried out using multi-date satellite images to estimate the rate of change in terms of distance of the shore eroded or accreted using a cross-shore profile in terms of area and volume. From the satellite images, the shoreline has been extracted after rectification and co-registration. The rate of shoreline changes from 2015 to 2022 has been analysed and compared with the DGPS survey and ground truthing data for which Digital shoreline change analysis system (DSAS) software that works within the Geographic Information System (ArcGIS) software was applied. DSAS computes rate-of-change statistics for a time series of shoreline vector data. It is also useful for computing rates of change for other boundary change conditions that incorporate a clearly-identified feature position at discrete times (Himmelstoss *et al.,* 2018). The methodology flowchart of the present study on the shoreline change is shown in (Figure 3.1)

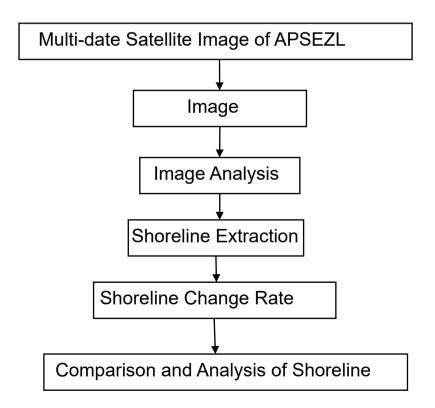


Figure 3.1: Flowchart of the Methodology Adopted



#### 3.1. Short Term Shoreline Change Analysis

The end point rate (EPR) is calculated by dividing the distance of shoreline movement by the time elapsed between the oldest and the most recent shoreline (Figure 3.2). The major advantages of the EPR are the ease of computation and the minimal requirement of only two shoreline dates. The major disadvantage is that in cases where more data are available, the additional information is ignored.

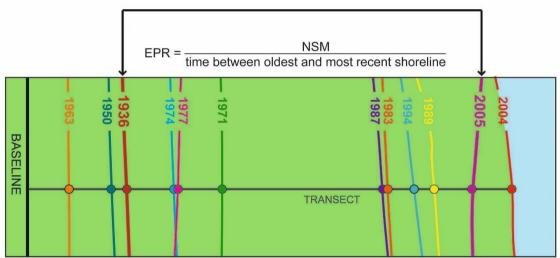


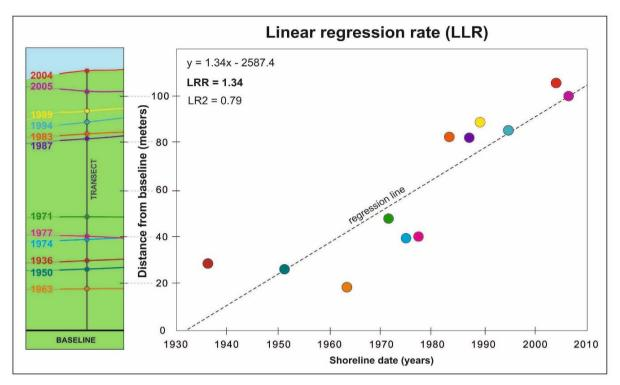
Figure 3.2:Calculation of Short-Term Shoreline change analysis

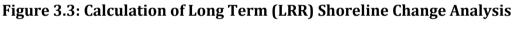
(Sample image source:(Sweet et al. 2017))

#### 3.2. Long Term Shoreline Change Analysis

A linear regression rate-of-change (LRR) statistic is determined by fitting a leastsquares regression line to all shoreline points for a particular transect (Figure **3.3**). The regression line is placed so that the sum of the squared residuals (determined by squaring the offset distance of each data point from the regression line and adding the squared residuals together) is minimized. The linear regression rate is the slope of the line. However, the linear regression method is susceptible to outlier effects and also tends to underestimate the rate of change relative to other statistics (Sutikno *et al.*, 2017).







(Sample image source:(Sweet et al. 2017))

### 3.3. Data Used

The Multi-date satellite imageries, LISS-III and LISS-IV were procured from NRSC, Hyderabad was used for the analysis of the present study. The details of the satellite imagery used for the present study are given below (Figure 4.8, Figure 4.9 and Table 3.1).

Satellite	Date	Sensor	Resolution (m)	
IRS-R2	03 <sup>th</sup> March 2015	LISS-III	23.5	
IRS-R2	12 <sup>th</sup> April 2022 and 24 <sup>th</sup> April 2022	LISS -IV	5.8	

Table 3.1: High-resolution Satellite Data for Shoreline Procured From NRSC

### 3.3.1. Pre-processing

Pre-processing of satellite data includes correction of geometric, atmospheric, and radiometric aspects and clipping of the area to obtain the exact imagery of the project sites. The rectification operation aims to correct distorted images to create



a more faithful representation of the original scene. It typically involves the initial processing of raw image data to correct geometric distortions.

**Radiometric Correction:** Radiometric correction addresses variations in the pixel intensities (DNs) that have not been caused by the object or scene scanned. These variations include differing sensitivities or malfunctioning of the detectors, topographic effects and atmospheric effects.

**Geometric Correction:** Geometric correction addresses errors in the relative positions of pixels. These errors are induced by sensor viewing geometry or terrain variations. A geometric correction was done based on Ground Control Points (GCPs) and the image was re-sampled using the nearest neighbourhood interpolation method.

Shoreline **Extraction**: Continuous shoreline positions extracted were automatically and digitized manually for two different periods i.e., 2015 and 2022. Digital Shoreline Analysis System (DSAS) version 5.1, an extension of ESRI ArcGIS software was used to calculate shoreline rate of change statistics from a time series of multiple shoreline positions. The shoreline positions were compiled in ArcGIS with 5 attribute fields that included Object ID (a unique number assigned to each transect), shape, shape length, ID, date (original survey year), and uncertainty values. All different shoreline features were then merged within a single line on the attribute table, which enabled the multiple coastline files to be appended together into a single shape file. The Shoreline change rate was calculated by Endpoint rate (EPR) for the short term and Linear Regression Rate (LRR) for the long-term period. DSAS is purely a statistical approach. A baseline was digitized onshore by closely digitizing the direction and shape of the outer shoreline, which was used as the starting point for all transects.



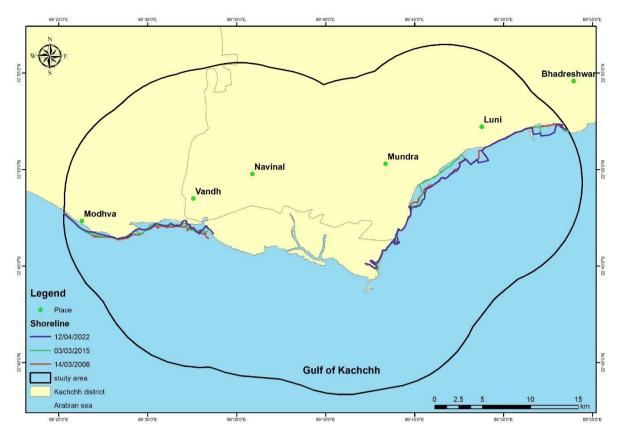


Figure 3.4: Shoreline Digitization for Different Years Using Multi Date Satellite Imageries.

### 3.4. Field Work

Field investigation is a vital part of the project. Fieldwork helps to check and collect most of the ground information required for shoreline mapping. The fieldwork was conducted during the period between 26<sup>th</sup> to 30<sup>th</sup> April 2022 and 21<sup>st</sup> to 23<sup>rd</sup> June 2022 for the DGPS survey and collecting ground truthing data.






Figure 3.5: Establishing DGPS Base Station (A) And Collecting Survey and Ground Truthing Data(B), (C), (D) Using Rover.



### 4. **RESULTS AND ANALYSIS**

In the present study, the rate of shoreline changes statistics on a time series of multiple shoreline positions of a totally 43 km coastline stretches (16 km on the west side and 27 km on the east side of Adani main port) on either side of Adani Ports and Special Economic Zone Ltd (APSEZL) has been taken in to account for the calculation by using satellite images. A total of 4254 transects were generated with 10m spacing along the shoreline. The length of each transect (Cross shore) was between 500 to 3000m. The variations in the rate of shoreline change were recoded as N – S coast configuration. The shoreline change analysis was carried out for 2015-2022, the short-term shoreline change analysis method EPR was carried out using medium resolution (LISS III) and high-resolution images such as LISS-IV.

As a part of the NGT direction, the shoreline change analysis has been carried out out for the years 2015-2022 to study the immediate changes after the commissioning of the port and initiation of the activities (September 2015) for short-term variation for the year 2015-2022 using EPR method has been carried out.

Based on the rate of change over the period, shoreline change has been categorized into seven classes National shoreline Assessment system (N-SAS, 2022). They are; high accretion (>5m/year), moderate accretion (3.0 to 5.0 m/year), low accretion (0.5 to 3.0 m/year), stable coast (0.5 to -0.5m/year), low accretion (-3.0 to -0.5 m/year), moderate erosion (-3.0 to -5 m/year) and high erosion (>-5m/year).

#### 4.1. Results For Shoreline Change Analysis From Satellite Images

The erosion and accretion are highlighted with red and green colour respectively for better understanding. The study area is divided into two major blocks (1) West port and (2) Eastern side block for accurate analysis as shown in Figure 4.1.



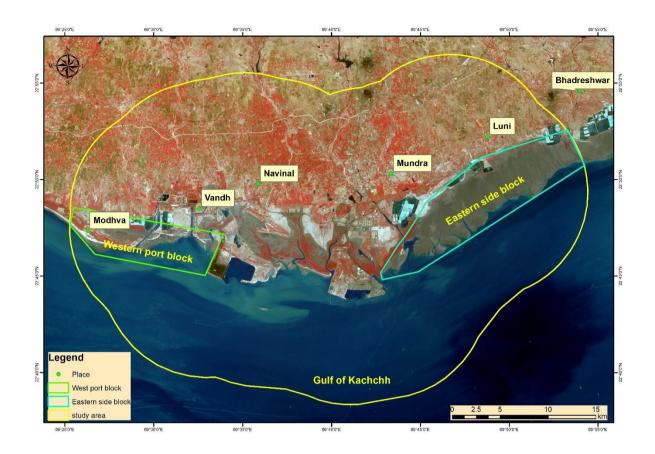


Figure 4.1: Study area in two blocks.

#### 4.1.1. Results for Overall Shoreline Change From 2015 to 2022

The results of the imagery data analysed before the port activity using medium to high resolution of (LISS-III (23.5m) and LISS-IV (5.8m)) satellite images, processed for the period 2015 to 2022 have shown a high rate of accretion (5 to 191 m/year) to stable coast along the eastern side block except for a few pockets where there was low to moderate erosion on the shore has seen. In contrast on the western side of the port, most of the area are highly eroded (Figure 4.2) at has been observed. The details of the instantaneous rate of shoreline changes (Short interval time) recorded from 2015 to 2022 are summarised in Table 4.1. The data indicated that shoreline changes were very much dynamic and no regular pattern was evident at all in the study sites. However, the rate of change was comparatively high on the eastern side of the port during the last 7 years.



		Average	Shoreline Change(M)		
Period	Name of the block	Shoreline Change(M/Year)	Maximum Accretion	Maximum Erosion	
2015-2022	West Port	-11.43	39.86	-78.68	
2013-2022	Eastern	-26.60	191.32	-165.19	

Table 4.1: Details of Average and Maximum Short term Shoreline Changes

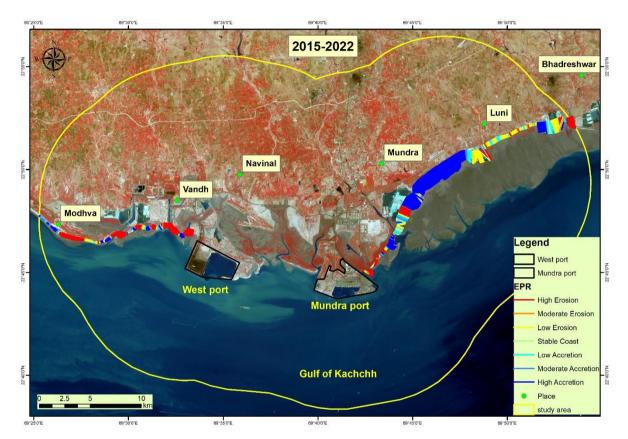


Figure 4.2: Shoreline Changes During March 2015 to April 2022

#### 4.1.2. Zones of High Erosion and High Accretion

For the present study on shoreline changes evaluation, one sets of data were considered. They are the moderate to high resolution (23.5m and 5.8m) images for 2015-2022 and overall shoreline changes delineate in high erosion and high accretion zone, and the results are presented in Figure 4.3.

Based on the analysis of the imageries it is possible to delineate the study areas into zones for the ease of classification into high erosion and high accretion within the study limits. The images have indicated that a total distance of 23.6 km showed



high accretion zone, around 1.9 km high erosion zone near Bocha island on the eastern side of Mundra port, however on the western side of west port 11 km identified as a zone of high erosion whereas approximately 5 km patches between west port to Modhva comes under the high accretion zones (Figure 4.3).

Shoreline change analysis for the present study has been carried out over 7 years ranging from 2015 to 2022. Change detection analysis of the study area indicated that the shoreline has undergone both accretion and erosion processes in the last 7 years. Transects demarcated for accretion and erosion rates indicate that almost 51.4% of the area has undergone accretion for the entire study period (2015 to 2022). Even though it was observed that 48.6% of the area had experienced erosion, the rate of removal of the substratum was relatively lower than the rate of accretion.

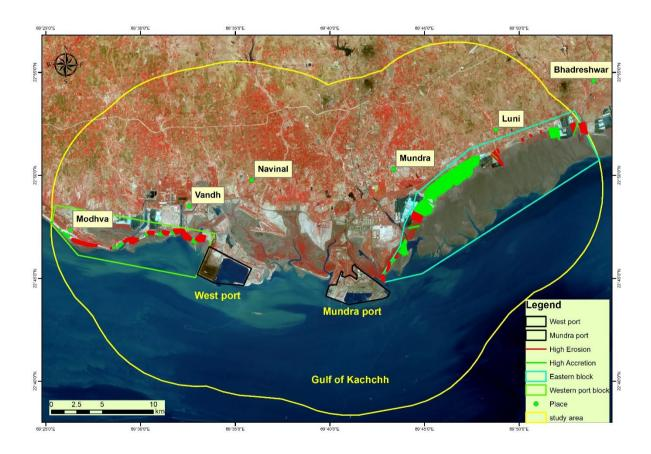


Figure 4.3: Zones of High Erosion and High Accretion

Validation of the shoreline data of the 43 km (16 km on west side and 27 km on east side of Adani main port) stretch of Adani Ports and Special Economic Zone Ltd



(APSEZL), using Differential GPS (DGPS)has been carried out for the period 26<sup>th</sup> to 30<sup>th</sup> April 2022 and 21<sup>st</sup> to 23<sup>rd</sup> June 2022 (Figure 4.4). The results obtained with the higher resolution satellite images of the field match the shoreline details derived from the satellite images.

The shoreline data derived from high-resolution satellite imagery obtained during 2018 has been compared with NCSCM (National Centre for Coastal Management) approved CRZ map (Figure 4.5) is quite similar to the shoreline configuration derived from the NCSCM (National Centre for Coastal Management) approved CRZ map of 2017-18.

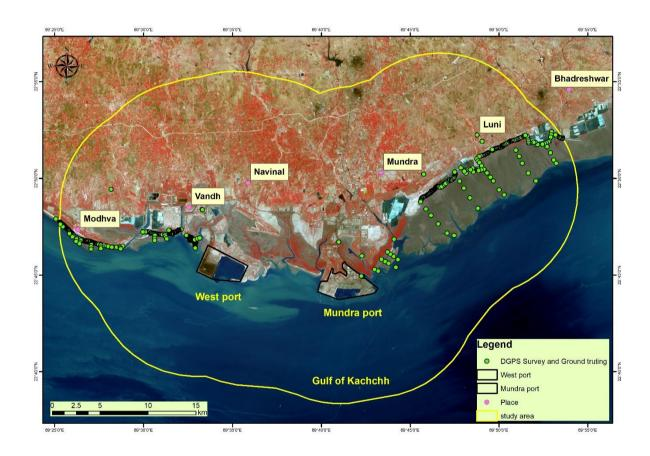


Figure 4.4: Shoreline Data of the Study Sites Using DGPS



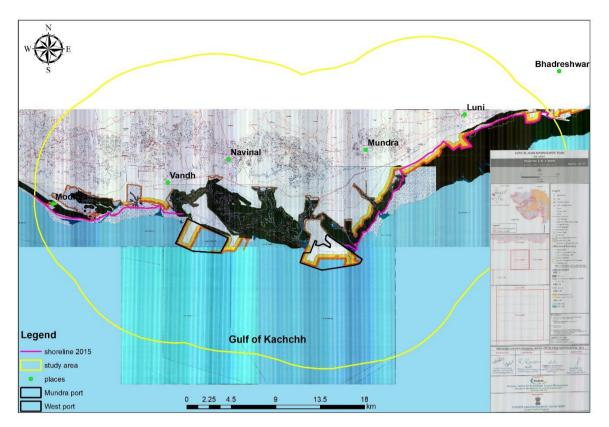


Figure 4.5: Approved CZMP in line with CRZ Notification, 2011 prepared by National Centre for Coastal Management (NCSCM)



#### 4.1.3. Beach Profile

Shoreline Change analysis using Cross Section Profile (CSP) has been carried out using DGPS Survey. CSP data has been collected from 20 different locations along the Mundra Coast. The total profile line stretches of 50 km covering the area of approximately 30 km west and 25 km east of the existing port site was conducted during the period 26<sup>th</sup> to 30<sup>th</sup> April 2022 and 21<sup>st</sup> to 23<sup>rd</sup> June 2022 (Figure 4.6).

This analysis was done to create a baseline data for comparison in the future with beach profile data from the same location for different seasons. Beach profiles were plotted location-wise. The trends of beach profiles were assessed qualitatively (Figure 4.6). The difference, if any, shall be investigated further to understand the impact due to port activities on the shoreline evolution.

A beach profile is defined as a set of beach levels taken at a uniform distance in a straight line (Figure 4.7). Beach profiles can only be meaningful if surveys are undertaken over a stipulated period at the same place and the same directions.

Further, the beach profile also suggests that there are regions of high-rate accretion and erosion on an average of 3.05 m (Figure 4.7), and also there are vertical changes as seen along the eastern of Mundra coast which could be the reason for the high rate of sediment deposition along the Luni and Bhadreshwar coast in the recent times. The rate of shoreline changes may be also depended on the inflow of fresh water into the estuarine.



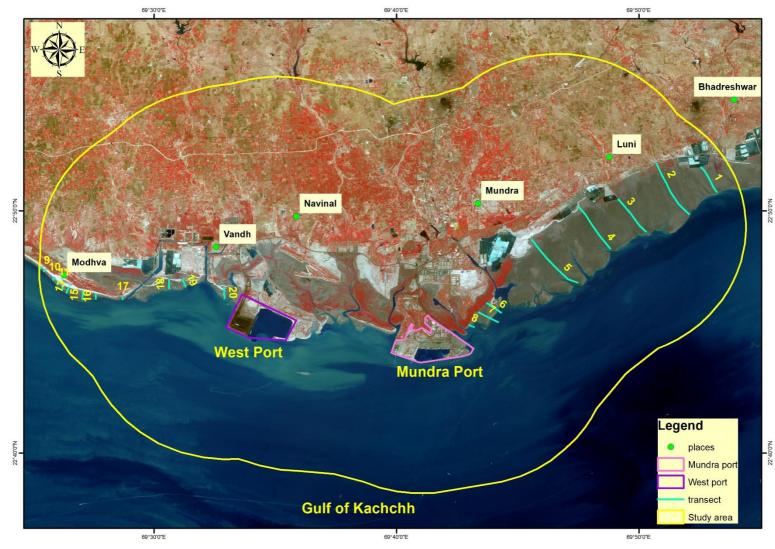


Figure 4.6: Beach Profile of the study area



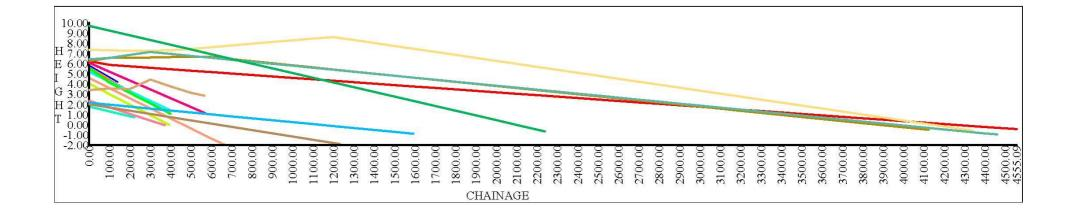


Figure 4.7: Beach Profile at Different Locations



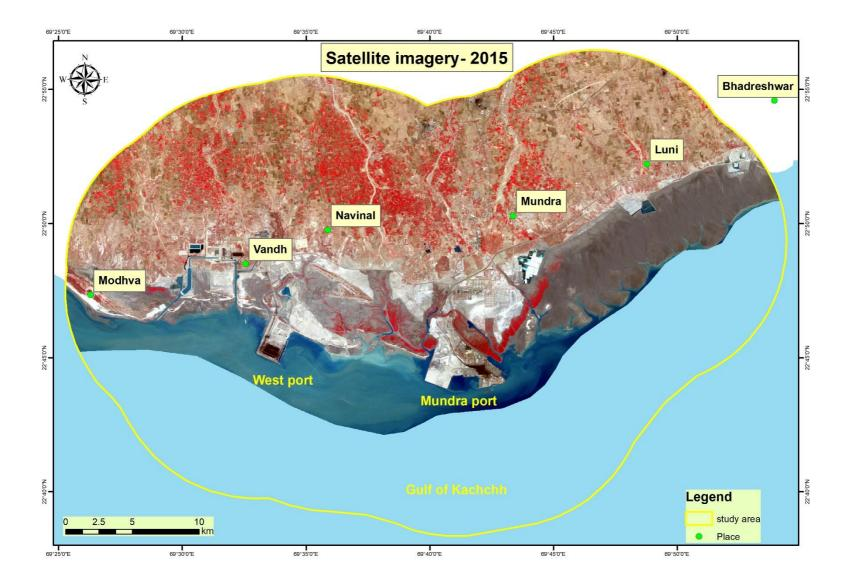


Figure 4.8: Satellite image of the Study area during May 2015



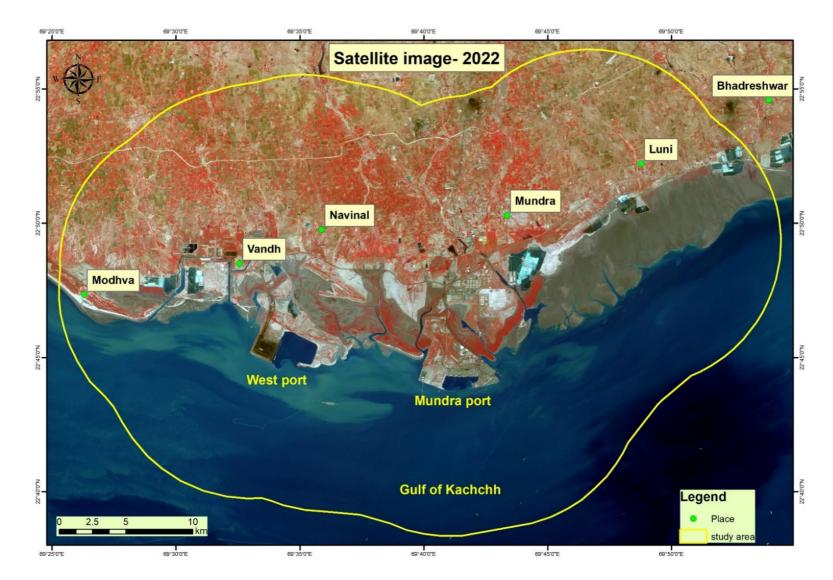


Figure 4.9: Satelliteimage of the Study area during May 2022






Figure 4.10: :(a) Modhava Coast, (b) and (c) and (d) Western Coast (e) & (f) Eastern Coast of Adani Port.



## 5. CONCLUSION

### 5.1. Shoreline Changes

The present study confirms the expediency of the image processing techniques and GIS tools applied on multi-temporal and multi-spectral images of different satellite sensors for assessment of the changes along the shoreline. As deduced from the results of both short-term and long-term shoreline assessment that the results are in conformity with that of the data obtained through in-situ measurements, DGPS survey and ground truthing for the shore profile along the Mundra coast. The Mundra coast has been subjected to several significant changes during the last one and half decades (2015–2022) within this 43-km coastal strip particularly from Modhva (west) to Luni (east), ranging from high accretion of 191.32 m/year to severe erosion of up to -165.19 m/year, at few parts of the coast, however, remained stable. Above value for both erosion and accretion may vary ±5m depending upon the time of the satellite imageries taken during high tide and low tide time.

The present study concludes that the shoreline at Mundra coastal region is under the impact of shoreline change with processes of accretion and erosion varying from time to time (Hitesh Patel, 2018). Process of erosion increased which includes some patches at Modhva coastal stretches, near the west port and some patches near mouth of Bocha Island on eastern side of Mundra port area whereas rest of the area observed accretion.

The predominant causes of shoreline changes are both natural as well as anthropogenic. Natural processes include wind and wave forces whereas manmade effects or artificial processes include the construction of marine structures and water control structures. It is revealed from the study that the setting of shorelines and the supply of sediments determines how the shoreline changes at a particular location (Jodhani *et. al.,* 2020). The conservation and management plan is indicated below:



#### 5.2. Recommendations

- The process of erosion is highest along the edges (close to the waterfront) it could be controlled only by physical means by constructing appropriate civil engineering structures. Erosion control structures or constructing embankments of stones or any suitable material along the erosion site is strongly recommended if the problem is too heavy. The proposed embankment should be an eco-engineering design with a gentle slope of appropriate angle to the tidal action that will allow natural flushing while controlling erosion.
- Erosion, either man-made or natural is a major threat to intertidal habitats in the Gulf environment due to altered hydrological regimes and other natural causes. Observations carried out during the field surveys revealed those estuarine environments as well as many coastal stretches are facing erosion mainly due to high tidal amplitude. Hence, extensive surveys should be carried out to recommend suitable mitigation measures and to update the status of the biodiversity as well in order to estimate the level of physiographical impacts on the shoreline.
- Artificial coastal structures help in controlling coastal erosion and thereby enhance intertidal and sub-tidal biodiversity as they accelerate the reef-building process. Artificial reefs tend to last for decades supporting faunal components. Since such structures are built using natural materials (for example dead gastropods and bivalves) they are environment-friendly and in due course become natural. They attract diverse marine fauna within a short period with a high potential to enhance biodiversity. The same could be implemented in Adani Ports and Special Economic Zone Ltd (APSEZL) jurisdiction in consultation with the experts.
- Plantation of suitable saline tolerant plant species (shrubs and trees) also helps in controlling the soil erosion along the coastal area.
- The establishment of facilities and the expansion of infrastructure over the coming years will bring about notable changes in the landscape and seascape in and around the Adani Ports and Special Economic Zone Ltd (APSEZL). Long-



term human-centred/induced activity of this magnitude in any coastal belt will have repercussions on its natural resources and ecosystems. As mangroves, mudflats and tidal creeks are the major ecological entities within the Adani Ports and Special Economic Zone Ltd (APSEZL), their conservation and management warrants priority and calls for a holistic approach. Thus, measures should be taken to conserve and preserve the mudflats and mangroves within the Adani Ports and Special Economic Zone Ltd (APSEZL) to retain their tangible and intangible ecological benefits. The conservation and management plan presented in the proceeding section has the following broad aspects and different activities under each aspect are dealt with.

- The creation of baseline information to track subsequent changes in natural shoreline formation within the Adani Ports and Special Economic Zone Ltd (APSEZL) observations through GIS and RS tools have to be adopted. The GIS maps may be utilized for the purpose and could serve as a base map. Changes in creek systems, shoreline configuration and other land use categories could be monitored through this exercise once in two or three years.
- Periodical monitoring, preferably once in 3 years, and comparison of results with baseline data to underline changes will pave way for the formulation of mitigation and conservation efforts. Periodical monitoring of shoreline configuration and mudflats will help to assess their health and detect shoreline changes. Assessment and earlier generated data could be used to check shoreline configuration in terms of short and long-term changes and its succession patterns.
- Mudflats and mangrove conservation and restoration measures could subsequently be undertaken based on the results of the monitoring programs.
- Research needs to be undertaken to assess the economic and ecological benefits of sustainable development of shoreline configuration.
- Awareness should be generated among local people about the shoreline configuration changes in the surrounding areas and the consequences, particularly to the fishermen community.



#### **References:**

- G.A.Thivakaran, Pranav J. Pandya, G.Thirumaran, and Devi Velusamy. 2015. "CONSERVATION AND MONITORING FOR NATURAL MANGROVE STANDS AT MUNDRA."
- Himmelstoss, Emily A., Rachel E. Henderson, Meredith G. Kratzmann, and Amy S. Farris. 2018. "Digital Shoreline Analysis System (DSAS) Version 5.0 User Guide." Report 2018–1179. Open-File Report. Reston, VA. USGS Publications Warehouse. https://doi.org/10.3133/ofr20181179.
- Hitesh B Patel, Subhash Bhandari. 2018. "Shoreline Change Analysis along Eastern Part of Kachchh Coast, Western India." *International Journal of Creative Research Thoughts(IJCRT))* 6 (1). https://doi.org/January 2018.
- ICMAM. 2004. "Model Integrated Coastal and Marine Area Management Plan for Gulf of Kachchh." Department of Ocean Development, Ministry of Earth Sciences, ICMAM Project Directorate, Chennai, Government of India.
- Jodhani, Keval, Pulkit Bansal, and Priyadarshna Jain. 2020. "Shoreline Change Observations in Gulf of Khambhat Using Satellite Images." *Available at SSRN* 3552461.
- Kannan, Jayakumar, and S. Malarvannan. 2016. "Assessment of Shoreline Changes over the Northern Tamil Nadu Coast, South India Using WebGIS Techniques." *Journal* of Coastal Conservation 20 (December). https://doi.org/10.1007/s11852-016-0461-9.
- Misra, Ankita, and Balaji Ramakrishnan. 2015. "A Study on the Shoreline Changes and LAND-Use/ Land-Cover along the South Gujarat Coastline." *Procedia Engineering* 116 (December): 381–89. https://doi.org/10.1016/j.proeng.2015.08.311.
- NIO. 2009. "Marine Environmental Impact Assessment for Discharge Channel of 4000 MW Ultra Mega Power Project Near Mundra, Gulf of Kachchh." National Institute of Oceanography.
- Sutikno, Sigit, Ari Sandhyavitri, Muhammad Haidar, and Koichi Yamamoto. 2017. "Shoreline Change Analysis of Peat Soil Beach in Bengkalis Island Based on GIS and RS." *International Journal of Engineering and Technology* 9 (January): 233–38. https://doi.org/10.7763/IJET.2017.V9.976.
- Sweet, William (William VanderVeer), Robert Kopp E., Christopher P. Weaver, J. T. B. Obeysekera, Radley M. Horton, E. Robert (Edward Robert) Thieler 1965-, and Chris Eugene Zervas 1957-. 2017. "Global and Regional Sea Level Rise Scenarios for the United States." Edited by Center for Operational Oceanographic Products and Services (U.S.), NOAA technical report NOS CO-OPS ; 83, . https://doi.org/10.7289/v5/tr-nos-coops-083.
- Tamassoki, E, H Amiri, and Z Soleymani. 2014. "Monitoring of Shoreline Changes Using Remote Sensing (Case Study: Coastal City of Bandar Abbas)." *IOP Conference Series: Earth and Environmental Science* 20 (June): 012023. https://doi.org/10.1088/1755-1315/20/1/012023.



# Annexure – 8

Expense Details for Fisherfolk Amenitites work in different core areas										
Sr. No.	Details	2016-17	2017-18	2018-19	2019-20	2020-21	2021-22	2022-23	TOTAL	AMT IN
Expenditure Details (Amount in Rs.)										LACS
1	Vidya Deep Yojana	2,069,300	193,000	2,087,000	1,771,000	110,225	580,103	969,660	7,780,288	77.80
2	Vidya Sahay Yojana	552,580	495,000	691,000	708,000	504,336	659,709	847,013	4,457,638	44.58
3	Adani Vidya Mandir – Shaping Lives	4,200,000	4,030,000	3,472,000	6,434,020	1,593,805	3,737,700	5,950,854	29,418,379	294.18
4	Senio Citizen Health Card		8,430,000	1,750,000	2,975,000	1,750,000	-	-	14,905,000	149.05
5	Financial Support to Poor Patients	4,439,507	1,275,000	813,000	1,296,063	763,800	1,255,000	1,691,410	11,533,780	115.34
6	Machhimar Kaushalya Vardhan Yojana	188,708	200,000	397,000	73,000		226,000	134,070	1,218,778	12.19
7	Machhimar Sadhan Sahay Yojana			315,000	522,000		-	-	837,000	8.37
8	Machhimar Awas Yojana	4,592,106	1,165,000		2,311,000	2,424,016	2,480,000	712,000	13,684,122	136.84
9	Machhimar Shudhh Jal Yojana	2,236,050	2,700,000	2,038,000	1,773,000	2,348,300	1,936,575	2,096,050	15,127,975	151.28
10	Sughad Yojana	1,367,300	170,000		192,000	30,000	-	-	1,759,300	17.59
11	Machhimar Akshay kiran Yojana	860,850	100,000	68,000			-	-	1,028,850	10.29
12	Machhimar Ajivika Uparjan Yojana-Mangroves plantation	1,558,800	500,000	1,382,000	1,400,000	1,900,272	2,069,432	1,914,432	10,724,936	107.25
13	Bandar Svachhata Yojana	106,400	50,000			367,000	145,000	25,000	693,400	6.93
14	Cricket league and Cycle Marathon	432,000	657,119	638,000	610,800		-	-	2,337,919	23.38
15	Sports Material For Children & Youth at Vasahats	197,797					-	-	197,797	1.98
16	New Pilot Initiative for Polyculture	398,240	160,000				-	-	558,240	5.58
17	New Pilot Initiative for Cage farming Asian Seabass & Lobster	864,000	660,000				-	-	1,524,000	15.24
18	Sea Weed Culture Project				200,000		-	-	200,000	2.00
19	Mangrove Biodiversity Project			1,890,000	684,000	499,210	997,642	1,135,000	5,205,852	52.06
20	Approach Road restoration at 9 vasahat					599,000	942,780	1,011,000	2,552,780	25.53
21	Community trening Centor & Maintenance work						6,022,000	2,051,000	8,073,000	80.73
	TOTAL	24,063,638	20,785,119	15,541,000	20,949,883	12,889,964	21,051,941	18,537,489	133,819,034	1,338.19